**I-75** S.R. 44 TO S.R. 200

# I-75 Improvements PD&E Study from South of S.R. 44 to S.R. 200

Public Hearing June 26, 2024 (In Person) June 27, 2024 (Virtual)



Financial Project Identification (FPID) No.: 452074-2 Efficient Transportation Decision Making (ETDM) No.: 14541

The presentation will begin promptly at 6:00 p.m.

### Introduction





#### **Stephen Browning, P.E.** Florida Department of Transportation Project Manager <u>Stephen.Browning@dot.state.fl.us</u> 386-943-5422

# **About this Hearing**



You can participate in this hearing:



For more information, visit: <a href="http://www.cflroads.com/project/452074-2">www.cflroads.com/project/452074-2</a>

# **Title VI Compliance**



Public participation is solicited without regard to race, color, national origin, age, sex, religion, disability, or family status.

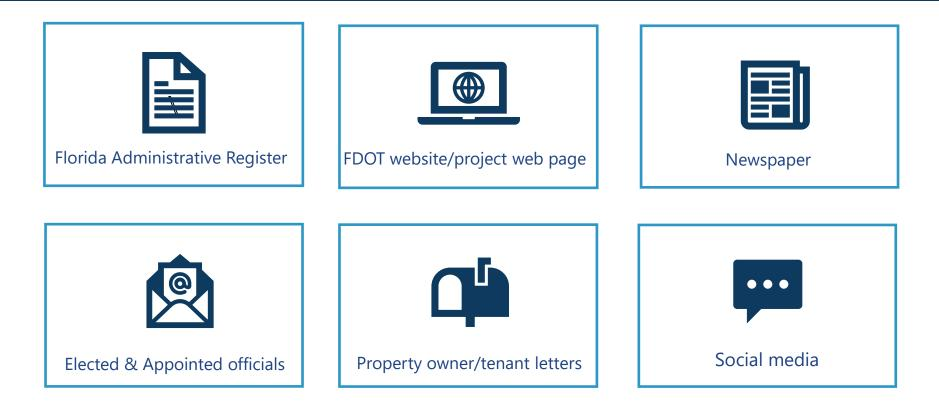
Persons wishing to express any concerns about Title VI may do so by contacting:

Melissa McKinney **District Five Title VI Coordinator** 719 S. Woodland Blvd., MS 501 DeLand, FL 32720-6834 386-943-5077 <u>Melissa.McKinney@dot.state.fl.us</u> Stefan Kulakowski **State Title VI Coordinator** 605 Suwannee St., MS 65 Tallahassee, FL 32399-0450 850-414-4742 <u>Stefan.Kulakowski@dot.state.fl.us</u>

All inquiries will be handled in a prompt and courteous manner.

### **Public Notice**





# **Federal and State Requirements**

This public hearing is being held in accordance with:

- Americans with Disabilities Act of 1990 (ADA)
- Title VI of the Civil Rights Act of 1964 and Other Nondiscrimination Laws
- 49 CFR Part 24, Uniform Relocation Assistance and Real Property Acquisition for Federal and Federally-Assisted Programs
- 40 CFR Part 1506, Other Requirements of NEPA

- Section 120.525, F.S. Meetings, hearings, and workshops
- Section 286.011, F.S. Florida's Government in the Sunshine Law
- Section 335.199, F.S. Transportation projects modifying access to adjacent property
- Section 339.155, F.S. Transportation Planning







### National Environmental Policy Act (NEPA)

The environmental review, consultation, and other actions required by applicable federal environmental laws for this project are being, or have been, carried out by FDOT pursuant to 23 U.S.C. § 327 and a Memorandum of Understanding dated May 26, 2022, and executed by the Federal Highway Administration and FDOT.

# **Project Documents**



Project documents are available for public review at the following location and online:

- Available June 5, 2024, to July 8, 2024
- Marion Oaks Public Library 294 Marion Oaks Lane
- Ocala, FL 34473



- Regular Business Hours (10 a.m. to 6 p.m. Monday through Friday and Saturday from 10 a.m. to 4 p.m.)
- Villages Public Library at Pinellas Plaza 7375 Powell Road Wildwood, FL 34785

Regular Business Hours (8 a.m. to 5 p.m. Monday through Friday)



• www.cflroads.com/project/452074-2



**Formal comment period** (following the presentation)

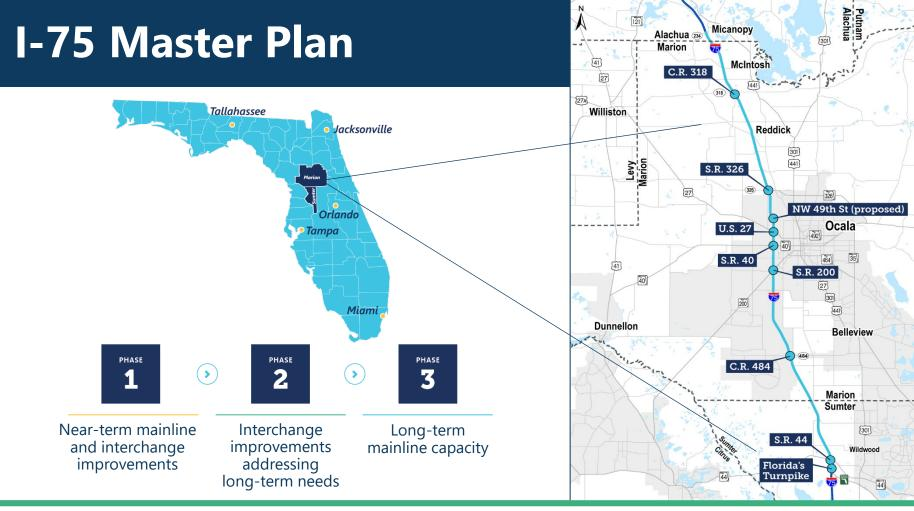
### Three components to tonight's hearing:

Agenda





9



# **PD&E Studies**

- Two separate Project Development & Environment (PD&E) Studies
- I-75 South
  - South of State Road (S.R.) 44 to S.R. 200
  - Approximately 22.5 miles
  - 3 interchanges
- I-75 North
  - S.R. 200 to S.R. 326
  - Approximately 8 miles
  - 4 interchanges



# **Project Location**

- I-75 from South of S.R. 44 to S.R. 200
  - FPID 452074-2
- Planning Consistency
  - Ocala-Marion Transportation Planning Organization (TPO) 2045 Long Range Transportation Plan
  - Lake-Sumter MPO 2045 Long Range Transportation Plan
  - Transportation Improvement Plans include funding for preliminary engineering, right of way and utilities



# **Project Development Process**



# **Need for Improvements**



• Evaluate near and long-term corridor and interchange improvements within the study area to improve or accommodate:









#### **MOST COMMON CRASH TYPES**







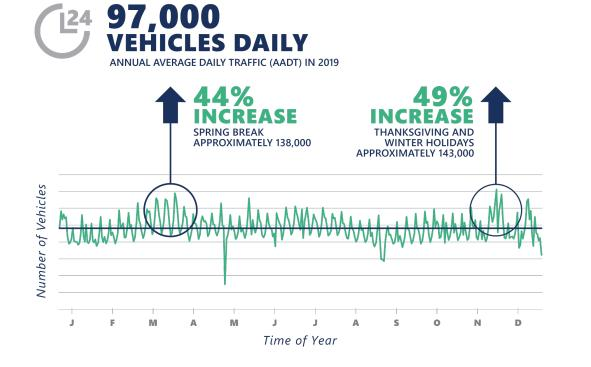
52% REAR-END

**22% SIDESWIPE** 





16



# Seasonal Traffic

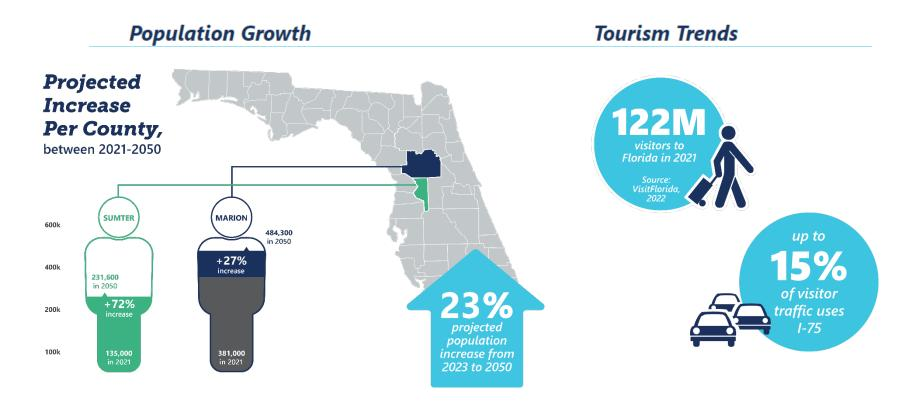
24

Seasonal traffic can be **2X** that of a typical day



# **Growth and Tourism Trends**







over 20% of trips on 1-75 are made by TRUCKS	LOCATION	<b>AADT</b> Total Vehicles Per Day		
		2019		2040
		Vehicles Per Day	% Truck Traffic	Vehicles Per Day
	S.R. 44 to C.R. 484	81,000	24.20%	121,000
	C.R. 484 to S.R. 200	97,000	20.30%	143,000

### **Alternatives Considered**





### Existing / No Build

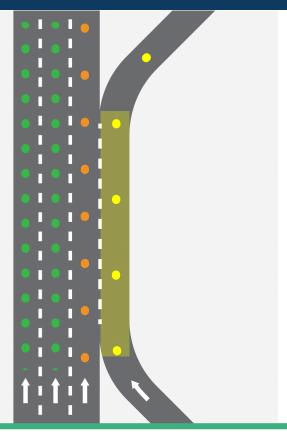
#### **Build Alternative**



Public Hearing | I-75 Improvements PD&E Study | FPID: 452074-2

### **Auxiliary Lanes**



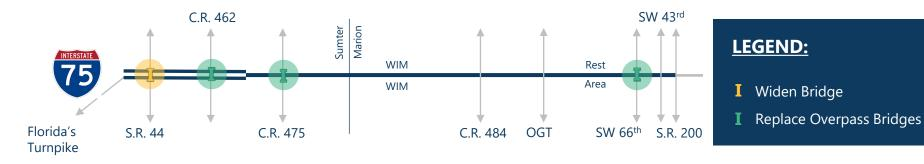


### DEFINITION | Auxiliary Lane

An auxiliary lane is an extra lane connecting the on and off ramps between two consecutive interchanges.

# **Bridge Widening & Replacements**





FD

### **Stormwater Ponds**



# Why are stormwater ponds needed?

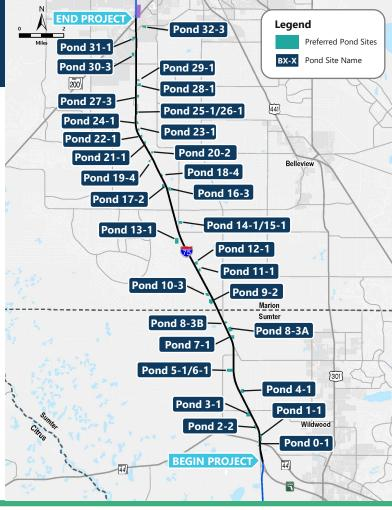
Clean water discharges into nearby bodies of water or seeps into groundwater.

Stormwater is carried away with grease, oil, and sediment.

Pollutants settle to the bottom of the pond.

### **Stormwater Ponds**

- 31 preferred pond sites in 33 basins are proposed
- Total pond acreage is 193.0 acres



# **Environmental Considerations**





#### Social

- Land use
- Farmlands
- Aesthetics
- Mobility
- Consistency with local plans
- Relocations

#### Cultural

- Archaeological sites
- Historic properties
- Recreation and Section 4(f) lands



#### Natural

- Wetlands & other surface waters
- Water quality
- Floodplains
- Protected habitat and species



### **Physical**

- Air quality
- Noise
- Contamination
- Utilities
- Navigation

# **Environmental Considerations**











Evaluation Criteria	No-Build Alternative	Build Alternative				
Social and Economic						
Number of Parcels Impacted	0	28				
Number of Residential Relocations	0	0				
Number of Business Relocations	0	0				
Farmlands (Acres)	0	18.9				
Cultural Resources						
NRHP Eligible Archaeological Sites	0	0				
NRHP Eligible Historic Sites	0	0				
Natural Resources						
Wetlands (Acres of Direct Impact)	0	5.38				
Protected Species Occurrence Probability	None	Low				
Floodplains (Acres)	0	9.75				
Physical Resources						
Contamination Sites (Medium or High)	None	8				
Noise Sensitive Sites Impacted	None	185 residences; 13				
Noise Sensitive Sites impacted	NOTE	special land uses				
Utility Conflicts	None	Minimal				

# **Social: Relocation Potential**

- No relocations from the auxiliary lanes or stormwater ponds
- This project will not cause any relocation of families or businesses. All right of way acquisition will be conducted in accordance with Florida *Statute § 339.09 and § 421.55 and also* the federal Uniform Relocation Assistance and Real Property Acquisition Policies Act of 1970, commonly known as the Uniform Act.



ACQUISITION PROCESS



The rights explained in this pamphlet are derived from Chapter 73, Florida Statutes. The relevant portions of Chapter 73 concerning the real estate acquisition process of real property are provided for your information at www.ituut.dog.

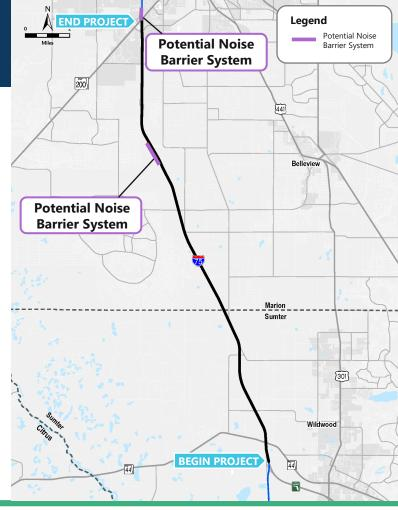
Effective: October 13, 2017

# **Physical: Noise**

- 198 impacted noise sensitive sites
  - 185 residences

(((•))

- 13 special uses
- Two (2) potential noise barrier systems benefit residences and businesses





Evaluation Criteria	No-Build Alternative	Build Alternative			
Estimated Costs in Millions*					
Right of Way	\$0	\$75.15 M			
Utilities	\$0	\$9.50 M			
Construction Costs	\$0	\$218.81 M			
Design	\$0	\$28.01 M			
Construction Engineering Inspection (CEI)	\$0	\$17.98 M			
Total Estimated Project Cost	\$0	\$349.45 M			

\*Project costs are subject to change

**Construction Spring 2025** 



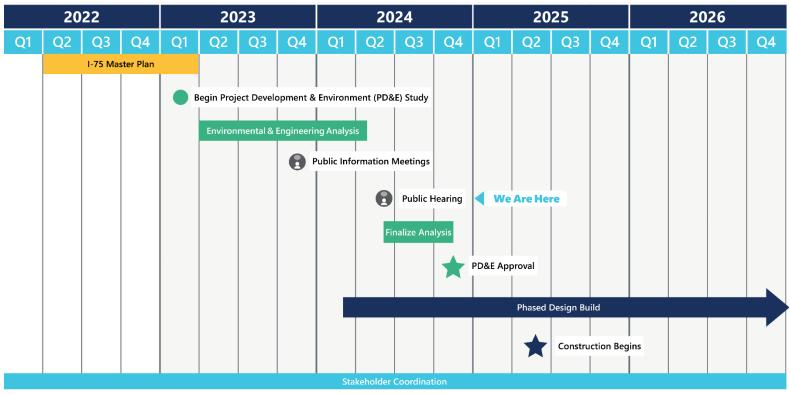
### **Preferred Alternative**





# **I-75 Improvements Schedule**






Schedule is subject to change.

# **Stay Involved**





# Comments received or postmarked by July 8<sup>th</sup>, 2024 will be included in the public hearing record.

### **Ways to Submit Comments**



# **Other Ways to Submit Comments**



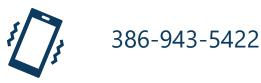
#### **Contact the Project Manager, Stephen Browning, P.E.**



Stephen.Browning@dot.state.fl.us



719 S. Woodland Blvd., MS 501 DeLand, FL 32720-6834




Public Hearing | I-75 Improvements PD&E Study | FPID: 452074-2

Visit <u>www.CFLRoads.com</u> to find the most up-to-date information.

Use project number 452074-2








# **Thank You for Participating**





Please submit any questions or comment by July 8, 2024