

## Welcome

to the

Florida Department of Transportation (FDOT)

I-95 at U.S. 1 Interchange PD&E Study

Public Hearing

Virtual: March 29, 2023 via GoToWebinar

In-Person: March 30, 2023 at The Chapel



## Florida Department of Transportation (FDOT) I-95 at U.S. 1 Interchange Project Development and Environment (PD&E) Study

March 29, 2023 (Virtual) and March 30, 2023 (In-Person)

Agenda:

5:30 p.m. Open House

6:00 p.m.

Public Hearing Formal Presentation Public Comment Period



# The Florida Department of Transportation complies with various non-discrimination laws and regulations, including: Title VI of the Civil Rights Act of 1964

The meeting, project, or study is being conducted without regard to race, color, national origin, age, sex, religion, disability, or family status.

For questions or concerns, you may contact either:

#### **District Five**

Florida Department of Transportation

District Five Title VI Coordinator

#### Melissa McKinney

719 South Woodland Boulevard, MS 501
DeLand, Florida 32720
(386) 943-5077

Melissa.McKinney@dot.state.fl.us

#### **Tallahassee Office**

Florida Department of Transportation

State Title VI Coordinator

#### Stefan Kulakowski

605 Suwannee Street, MS 65
Tallahassee, Florida 32399
(850) 414-4742

Stefan.Kulakowski@dot.state.fl.us

All inquiries or complaints will be handled according to FDOT procedure and in a prompt and courteous manner.

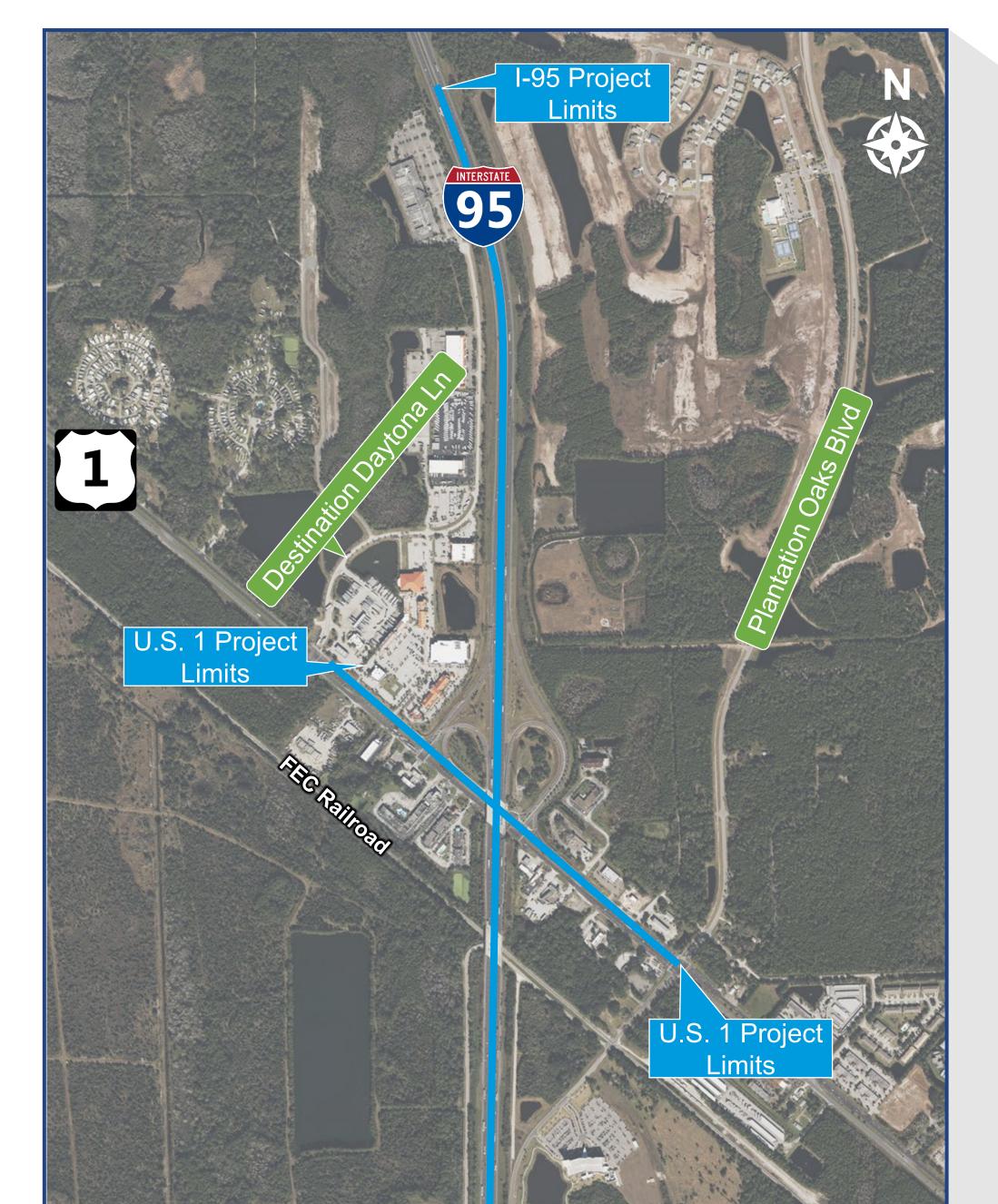


Florida Department of Transportation

## National Environmental Policy Act (NEPA)

The environmental review, consultation, and other actions required by applicable federal environmental laws for this project are being, or have been, carried out by FDOT pursuant to 23 U.S.C. § 327 and a Memorandum of Understanding dated May 26, 2022, and executed by the Federal Highway Administration (FHWA) and FDOT.



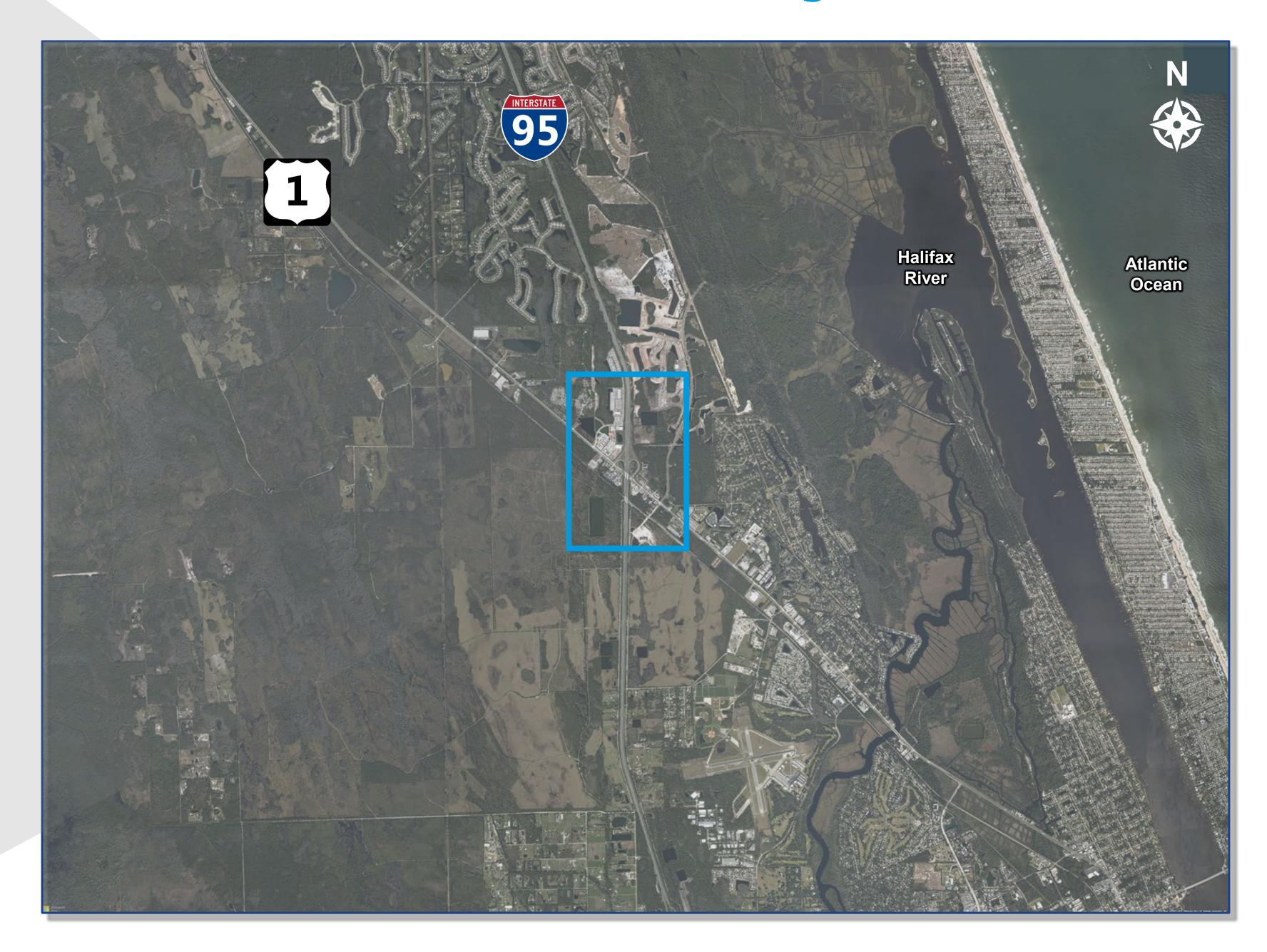


#### What is the purpose of this study?

The purpose of this PD&E Study is to accommodate the existing and future travel demand, improve safety, and enhance pedestrian connectivity by developing solutions, known as alternatives, that improve operations at the I-95 interchange and along U.S. 1. The DDI alternative was selected as the Preferred Alternative then analyzed against the No-Build Alternative and is now being presented tonight.

I-95 Project

### About this Project



#### What is the need for this study?

This project is needed to improve traffic operations and mobility, reduce congestion, and enhance safety for all modes of travel, including bicyclists and pedestrians.



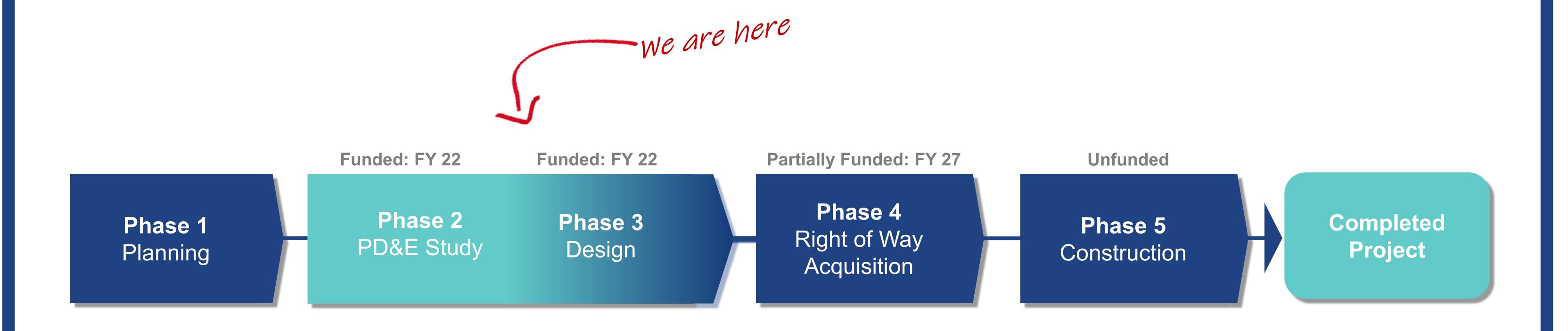
## PD&E Study Schedule

| Project<br>Milestones                      | 2021                |                       | 2022               |                 |                     |                       | 2023               |                 |                     |                       |
|--|---------------------|-----------------------|--------------------|-----------------|---------------------|-----------------------|--------------------|-----------------|---------------------|-----------------------|
|  | July -<br>September | October -<br>December | January -<br>March | April -<br>June | July -<br>September | October -<br>December | January -<br>March | April -<br>June | July -<br>September | October -<br>December |
| Begin Study                                |                     |                       |                    |                 |                     |                       |                    |                 |                     |                       |
| Data Collection                            |                     |                       |                    |                 |                     |                       |                    |                 |                     |                       |
| Project Advisory Group Meetings            |                     |                       |                    |                 |                     |                       |                    |                 |                     |                       |
| Select and Refine Viable Alternatives      |                     |                       |                    |                 |                     |                       |                    |                 |                     |                       |
| Conduct Alternatives Open House            |                     |                       |                    |                 |                     |                       |                    |                 |                     |                       |
| Select and Refine<br>Preferred Alternative |                     |                       |                    |                 |                     |                       |                    |                 |                     |                       |
| Prepare Documents                          |                     |                       |                    |                 |                     |                       |                    | Today           | s Public            |                       |
| Design Phase                               |                     |                       |                    |                 |                     |                       |                    | Hea             | aring               |                       |
| Conduct Public<br>Hearing                  |                     |                       |                    |                 |                     |                       |                    |                 |                     |                       |
| PD&E Project<br>Approval                   |                     |                       |                    |                 |                     |                       |                    |                 | <b>=</b>            |                       |
| Stakeholder<br>Engagement                  |                     |                       |                    |                 |                     |                       |                    |                 |                     |                       |

Note: The schedule is subject to change



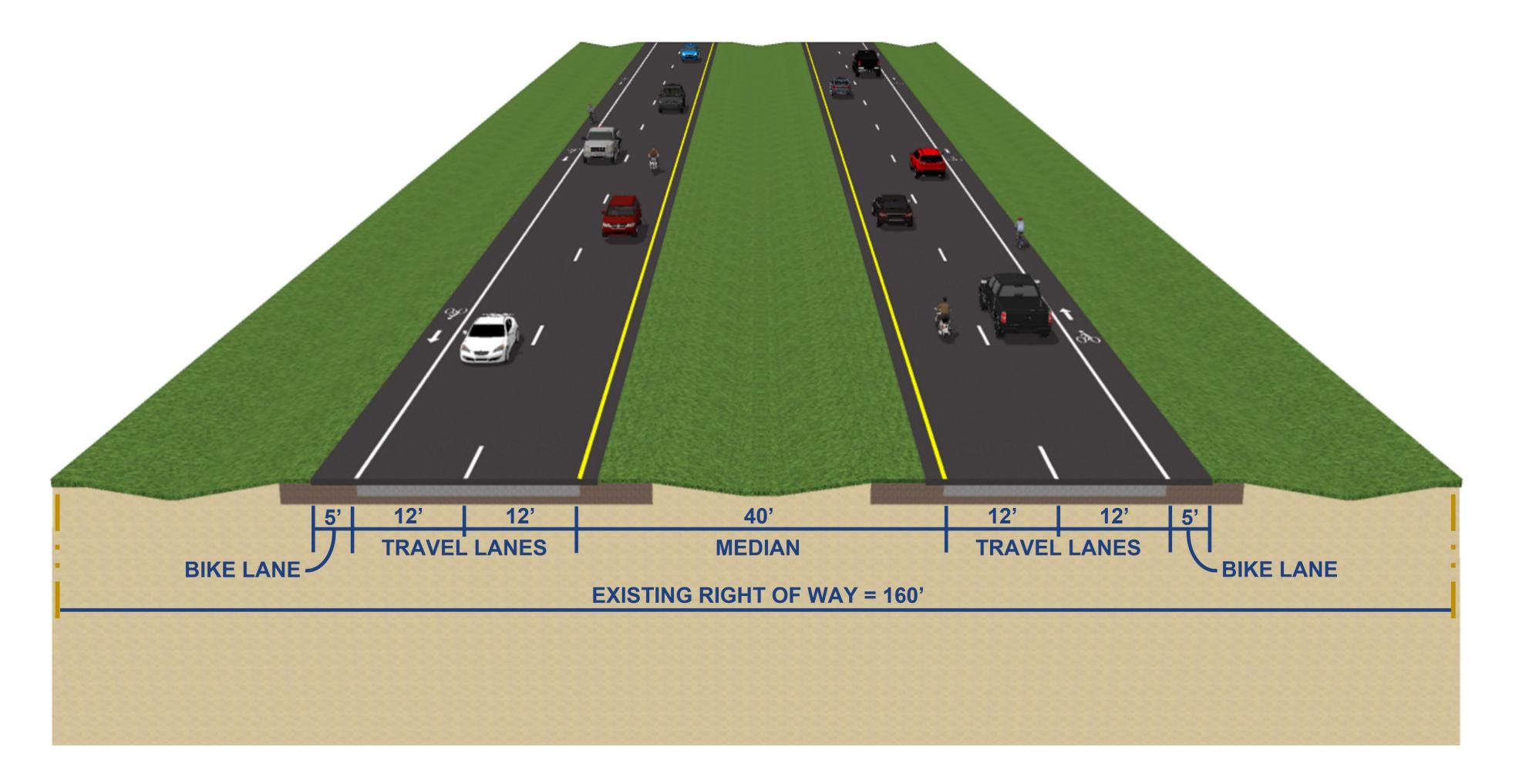
### Project Development Process



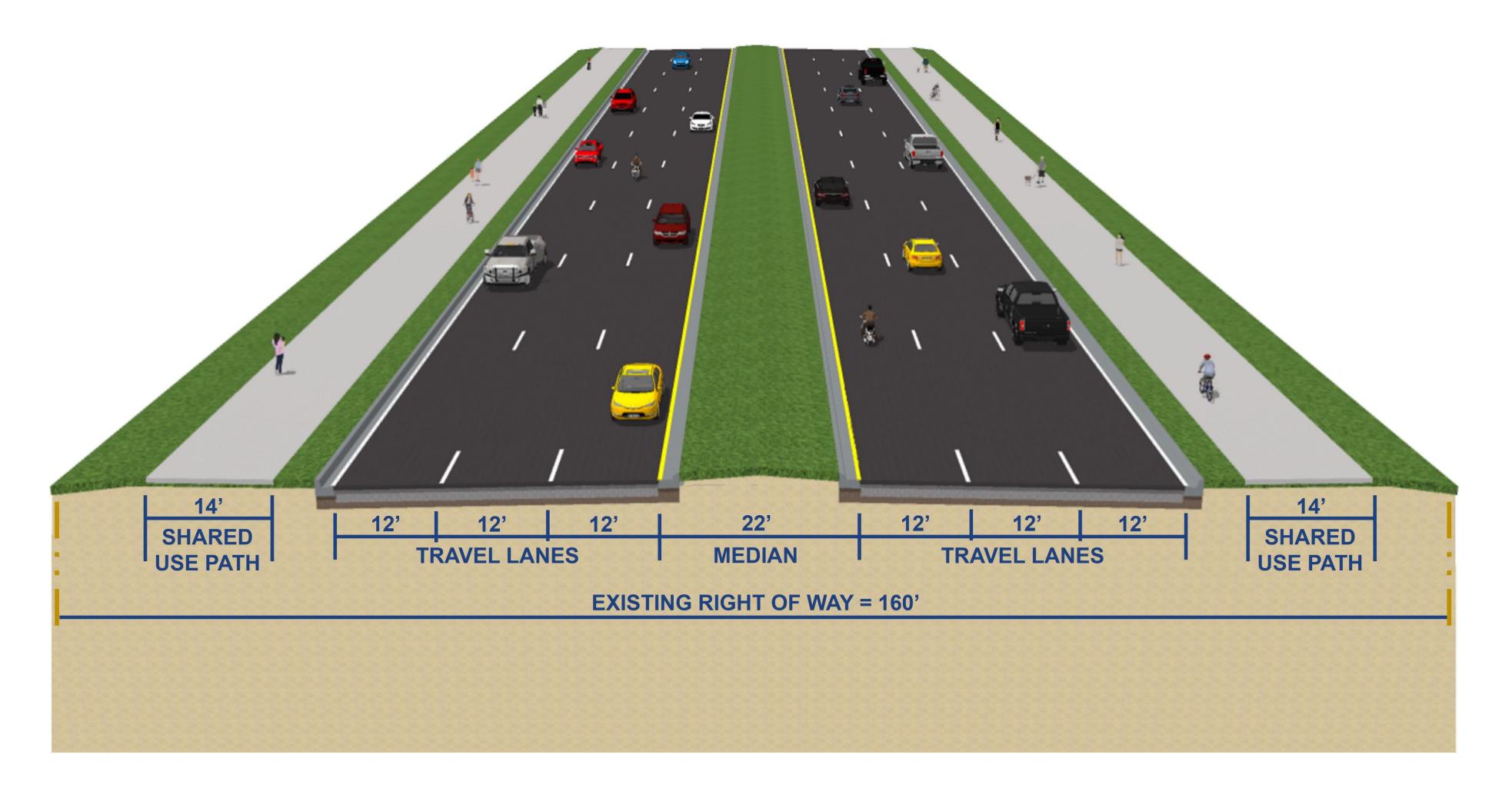


### U.S. 1 Typical Sections

#### **Existing Typical Section**

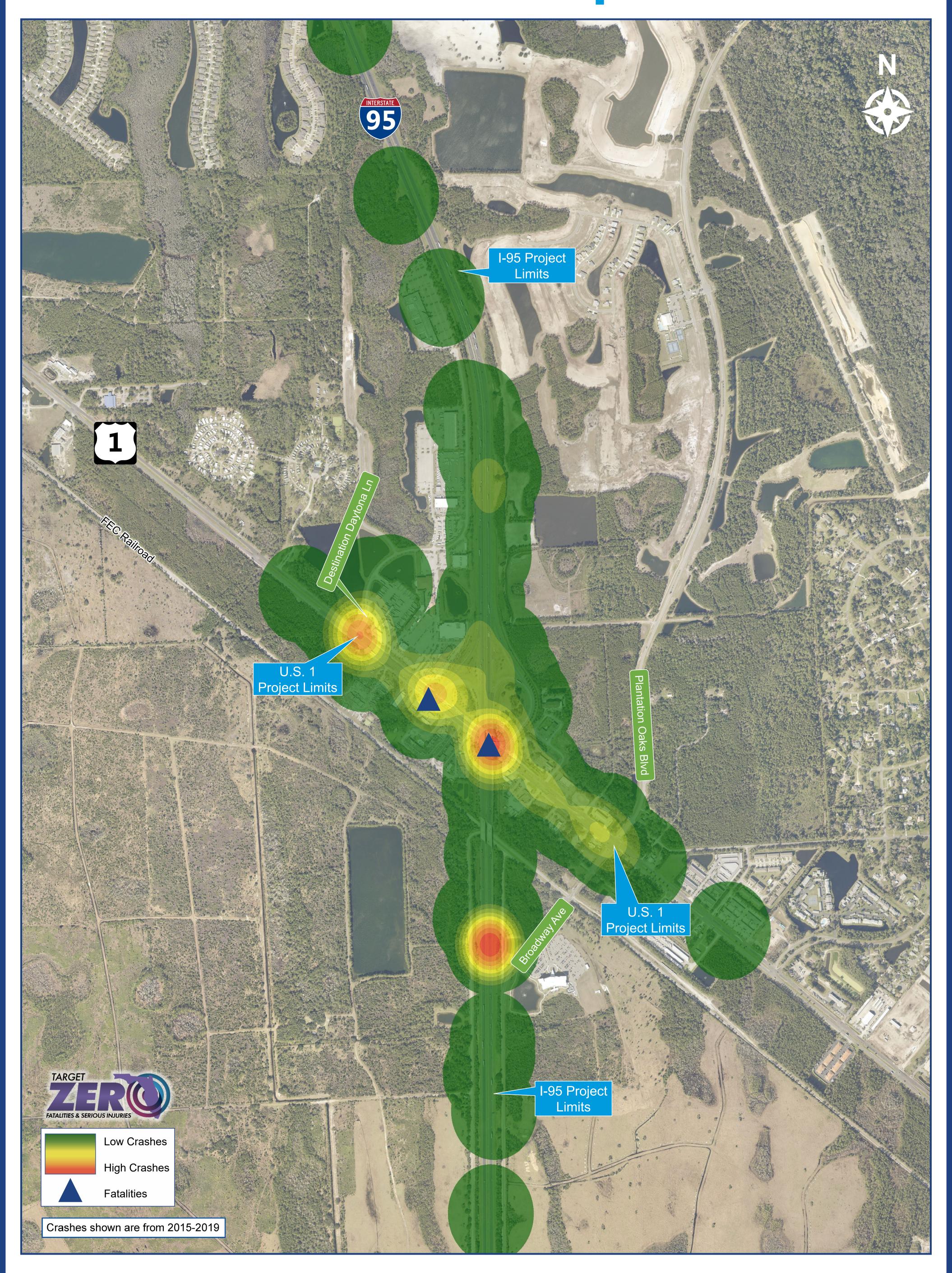


#### **Proposed Typical Section**





## Crash Map





#### Evaluation Matrix

|   | Preferred Diverging Diamond Interchange (DDI) Alternative | No-Build Alternative <sup>1</sup> |  |  |  |  |  |  |  |
|---|---|-----------------------------------|--|--|--|--|--|--|--|
| Purpose and Need  |   |                                   |  |  |  |  |  |  |  |
| Accommodates Future Traffic Demand                                  | Yes   | No                                |  |  |  |  |  |  |  |
| Improves Safety   | Yes   | No                                |  |  |  |  |  |  |  |
| Improves Bicycle and Pedestrian Facilities                          | Yes   | No                                |  |  |  |  |  |  |  |
| Social and Economic   |   |                                   |  |  |  |  |  |  |  |
| Additional Right of Way (acres)                                     | 9.7   | 0                                 |  |  |  |  |  |  |  |
| Total Parcels Impacts   | 18  | 0                                 |  |  |  |  |  |  |  |
| Business Displacements  | 2   | 0                                 |  |  |  |  |  |  |  |
| Business Driveway Access Impacts                                    | 7   | 0                                 |  |  |  |  |  |  |  |
| Business Median Access Impacts                                      | 10  | 0                                 |  |  |  |  |  |  |  |
| Physical Resources  |   |                                   |  |  |  |  |  |  |  |
| Adverse Impacts to Noise Sensitive Receptor Sites                   | 0   | 0                                 |  |  |  |  |  |  |  |
| Utility Conflicts   | Minor   | None                              |  |  |  |  |  |  |  |
| Natural Resources   |   |                                   |  |  |  |  |  |  |  |
| Floodplain Impacts (acre-feet)                                      | 2.4   | 0                                 |  |  |  |  |  |  |  |
| Wetland Impacts (acres)   | 1.5   | 0                                 |  |  |  |  |  |  |  |
| Contamination Sites Impacts   | 4   | 0                                 |  |  |  |  |  |  |  |
| Listed Species Involvement  | Minor   | None                              |  |  |  |  |  |  |  |
| Cultural Resources  |   |                                   |  |  |  |  |  |  |  |
| National Register of Historic Places<br>Impacts                     | 0   | 0                                 |  |  |  |  |  |  |  |
| Costs   |   |                                   |  |  |  |  |  |  |  |
| Design Cost (million)   | \$3.3   | \$0                               |  |  |  |  |  |  |  |
| Construction Engineering and Inspection Cost (million) <sup>2</sup> | \$11.8  | \$0                               |  |  |  |  |  |  |  |
| Right of way Cost (million)   | \$31.3  | \$0                               |  |  |  |  |  |  |  |
| Construction Cost (million)   | \$169.0   | \$0                               |  |  |  |  |  |  |  |
| Total Cost (million)  | \$215.4   | \$0                               |  |  |  |  |  |  |  |

Notes: 1. The No-Build Alternative does not meet the project's purpose and need.

<sup>2.</sup> Calculated at 7% of the Construction Cost.

<sup>3.</sup> Cost is subject to change



## Thank You For Attending

the Florida Department of Transportation (FDOT)

I-95 at U.S. 1 Interchange PD&E Study

Public Hearing

Virtual: March 29, 2023 via GoToWebinar

In-Person: March 30, 2023 at The Chapel



#### Preferred Alternative

Overview





### Preferred Alternative

U.S. 1 – Looking Northeast (Intersection)





#### Preferred Alternative

U.S. 1 – Looking Northeast



### FDOT I-95 at U.S. 1 Interchange PD&E Study - Access Management **Existing Conditions** U.S. 1 Project Limits Project Limits **Ormond Gateway** Traffic Signal **Preferred Alternative** Atlantic Rd Access to businesses via frontage road Traffic Signal Proposed Median Opening A Driveway Access Change **Median Access Change Aerial: November 2021**

I-95 at U.S. 1 Interchange PD&E Study
Volusia County | Federal Project Identification Number: 419772-2 | ETDM Number: 14442

D Business Displacement

