LEVEL 1 CONTAMINATION SCREENING EVALUATION REPORT STATE ROAD 40 PD&E STUDY BREAKAWAY TRAIL TO WILLIAMSON BOULEVARD VOLUSIA COUNTY, FLORIDA

FM: 428947-1-22-01 January 6, 2012



Prepared for: Kittelson & Associates, Inc. 225 East Robinson Street, Suite 450 Orlando, Florida 32801

Prepared by: Nodarse & Associates, Inc., A Terracon Company 1675 Lee Road Winter Park, Florida 32799

Nodarse/Terracon Project No. H1117355



January 6, 2012

Kittelson & Associates, Inc. 225 East Robinson Street, Suite 450 Orlando, Florida 32801

Attention: Mr. John R. Freeman, Jr., P.E., PTOE

Telephone: (407) 540-0555

Re: Level 1 Contamination Screening Evaluation Report State Road 40 PD&E Study from Breakaway Trail to Williamson Boulevard Volusia County, Florida FM: 428947-1-22-01 Nodarse/Terracon Project No. H1117355

Dear Mr. Freeman:

We are pleased to submit the enclosed Level 1 Contamination Screening Evaluation Report (CSER) for the above-referenced site. This assessment was performed in accordance with our Standard Subcontract Agreement dated May, 25, 2011, executed June 18, 2011.

We appreciate the opportunity to perform these services for you. Please contact our office at (407) 740-6110 if you have questions regarding this information or if we can provide any other services.

Sincerely,

Nodarse & Associates, A Terracon Company

Laura Sebastian *fer* Senior Environmental Scientist

Eric R. Krebill, P.G. Senior Project Manager

N:\Projects\2011\H1117355\Working Files\DRAFTS (Proposal-Reports-Communications)\CSER H1117355, SR 40.doc



Nodarse & Associates, A Terracon Company 1675 Lee Road Winter Park, FL 32789 P [407] 740 6110 F [407] 740 6112 nodarse.com terracon.com

TABLE OF CONTENTS

Page No.

1.0	INTRODUCTION	1
2.0	PROJECT DESCRIPTION	2
3.0	LAND USES	2
4.0	HYDROLOGIC FEATURES	2
	4.1 Geology/Hydrology	
	4.2 Surficial Soils	
	4.3 USGS Quadrangle Map Review	3
5.0	METHODOLOGY	3
6.0	ALIGNMENT ALTERNATIVES	4
7.0	PROJECT IMPACTS	4
8.0	REGULATORY STATUS OF SITES	5
9.0	RECOMMENDATIONS	5

LIST OF FIGURES

Figure 1- Project Location Map Figure 2 – Aerial Photograph - Land Use Map Figure 3A, 3B, 3C – Potential Contamination Site Location Map

LIST OF TABLES

Table 1 – Contamination Risk Potential Summary

APPENDICES

- APPENDIX A Corridor Land Use, Soils and Aerial Information
- APPENDIX B Environmental Database Report
- APPENDIX C High Risk Facility Diagrams
- APPENDIX D Site Photographs
- APPENDIX E Site Evaluation Checklist

Level 1 Contamination Screening Evaluation Report SR 40 PD&E Study from Breakaway Trail to Williamson Boulevard Volusia County, Florida

FM: 428947-1-22-01 Nodarse/Terracon Project No. H1117355 January 6, 2012

1.0 INTRODUCTION

Nodarse & Associates, Inc., A Terracon Company (Nodarse/Terracon), has been retained by Kittelson & Associates, Inc., on behalf of the Florida Department of Transportation (FDOT), to provide a Level 1 Contamination Screening Evaluation Report (CSER) for the proposed road widening evaluation associated with the State Road 40 (SR 40 – Granada Boulevard) corridor from Breakaway Trail to Williamson Boulevard (County Road 4009) in the Ormond Beach area of Volusia County, Florida. The purpose of this report is to present the findings of a contamination screening evaluation of the corridor for the proposed widening of SR 40 from four to six lanes. This report identifies and evaluates known or potential contamination problems, presents recommendations concerning these problems, and discusses possible impacts to the proposed project. The approximate location of the site is shown on the Project Location Map presented as Figure 1 and Aerial Photograph – Land Use Map provided as Figure 2.

This study was performed in general accordance with the Level 1 Assessment portion of the methodology described in Chapter 22 of the FDOT Project Development and Environment (PD&E) guidelines dated January 17, 2008.

Nodarse/Terracon performed this CSER study in accordance with the terms of the Standard Professional Services Agreement, FDOT Contract C9225. This CSER was performed in accordance with generally accepted practices of this profession undertaken in similar studies at the same time and in the same geographical area. We have endeavored to meet this standard of care but may be limited by conditions encountered during performance, a client-driven scope of services, or inability to review information not received by the report date.

Contamination Screening Evaluations, such as the one performed at this site, are of limited scope, are noninvasive and cannot eliminate the potential that hazardous, toxic or petroleum substances are present or have been released at the site beyond what is identified by the limited scope of this CSER. No contamination screening evaluation can wholly eliminate uncertainty regarding the potential for recognized environmental conditions in connection with a property. Performance of this practice is intended to reduce, but not eliminate, uncertainty regarding the potential for recognized environmental conditions. No warranties, express or implied, are intended or made. The limitations herein must be considered when the user of this report formulates opinions as to risks associated with the site or otherwise uses the report for any other purpose.



2.0 **PROJECT DESCRIPTION**

The intent of this CSER is to evaluate potential for contaminant impacts in the areas of proposed widening of the SR 40 (Granada Boulevard) roadway corridor from Breakaway Trail to Williamson Boulevard in the Ormond Beach area of Volusia County, Florida. The CSER corridor is located in Sections 25 and 26, Township 14 South, Range 31 East and Section 30, Township 14 South, Range 32 East shown on a portion of a United States Geological Survey (USGS) topographic quadrangle map presented as Figure 1. A 2009 aerial photograph including the CSER corridor is provided as Figure 2.

3.0 LAND USES

Developed land within the project limits fronting SR 40 is primarily residential at the west portion with commercial land use increasing eastward. Commercial property use is concentrated at the SR 40 intersections with Tymber Creek Road, Booth Road, Interstate I-95 and Williamson Boulevard. An Aerial Photograph - Land Use Map is provided as Figure 2. Portions of a zoning map obtained from the City of Ormond Beach website, and city boundary, land use, wetland areas and stormwater Environmental Resource Permit maps obtained from the St. Johns River Water Management District (SJRWMD) website are provided in Appendix A.

4.0 HYDROLOGIC FEATURES

4.1 Geology/Hydrology

The Geologic Map of Florida, compiled in *Open-File Report 80* by the Florida Geological Survey in 2001, indicates Pleistocene/Holocene age beach ridge and dune sediments are exposed at the project area. The siliciclastics are light gray, tan, brown to black, unconsolidated to poorly consolidated, clean to clayey, silty, unfossiliferous, variably organic-bearing sands to blue green to olive green, poorly to moderately consolidated, sandy, silty clays. Organics occur as plant debris, roots, disseminated organic matrix and beds of peat. The site and surrounding area are located within an area of low to no recharge to the underlying Floridian aquifer system, based on a review of a geologic document prepared by the U.S. Geological Survey entitled *Areas of Natural Recharge to the Floridian Aquifer in Florida* dated 1980.

The Tomoka River flowing northeast and a tributary of the Little Tomoka River flowing generally east both cross the project area as indicated on Figure 1.



4.2 Surficial Soils

According to the U.S. Soil Conservation Service (USCS) Soil Map - Volusia County, surficial soil at the CSER corridor includes approximately 17 named soil types, which include sands, sandy loams, and muck, some of which are occasionally to frequently flooded. Approximately 60 percent of the SR 40 alignment is mapped with soils that have a seasonal high groundwater levels within 10 inches of or above natural ground surface. Deep organic soils are mapped adjacent to the Tomoka River crossing. A copy for the USCS soils map is included in Appendix A.

4.3 USGS Quadrangle Map Review

The Favoretta and Ormond Beach, Florida USGS topographic quadrangle maps dated 1956, photorevised 1993, provided as Figure 1, indicate that the project area is located at an elevation which ranges from approximately 5 to 25 feet above sea level. The predominant topographic slopes in the corridor are toward the Tomoka River and a tributary of the Little Tomoka River crossing the roadway corridor. Groundwater flow at the project area, based on the quadrangle map, is predominantly north.

4.4 **Previous Assessment Groundwater Depth and Flow Information**

Review of assessment information conducted at petroleum cleanup facilities in the CSER corridor identified measurements of groundwater less than 10 feet below ground surface (bgs). Shallow groundwater flow was measured toward the northeast at petroleum cleanup facilities located west of the Tomoka River. Shallow groundwater flow was measured toward the northwest at petroleum cleanup facilities located east of the Tomoka River.

5.0 METHODOLOGY

Nodarse/Terracon performed a preliminary evaluation of the SR 40 corridor from Breakaway Trail to the Williamson Boulevard to determine potential contamination problems existing in the area of proposed widening of SR 40. An aerial photograph showing the CSER corridor is contained in Appendix A. The evaluation consisted of the following tasks:

- Review of current and historical land use within the corridor:
 - Historical aerial photographs Publication of Archived Library and Museum Materials website (1943, 1958, 1970, 1980), FDOT website (1984) and Google Earth website (1995, 1999, 2007, 2010) contained in Appendix A.
 - Historical city directories Ormond Beach Public Library (1985-no area coverage, 1991, 1995, 2000, 2005, 2010).



- Review of a federal and state regulatory database report obtained from Environmental Data Resources, Inc. (EDR) contained in Appendix B.
- A search for historical Sanborn map conducted at the Ormond Beach Public Library and State University System of Florida Publication of Archival Library and Museum Materials website did not identify Sanborn maps available for the corridor area.
- Review of the Florida Department of Environmental Protection (FDEP) Map Direct website. Review of regulatory information for identified facilities available at the FDEP's OCULUS website and U.S. Environmental Protection Agency (EPA) Enforcement & Compliance website. Current regulatory information is summarized on Table 1 and select information is contained in Appendix C.
- Interview with representatives of the Ormond Beach Planning, Ormond Beach Engineering, Volusia County Planning & Development Services Engineering Division, Volusia County Environmental Management, and FDEP Central District Hazardous Waste Section.
- Conduct reconnaissance of the corridor, photographs of High Risk Facilities are contained in Appendix D.
- Determine the contamination potential risk level (no, low, medium, high) for properties identified in the corridor, summarized on Table 1.
- Consider potential impacts along the proposed road widening corridor, summarized on Table 1 and Site Evaluation Checklist in Appendix E.

6.0 ALIGNMENT ALTERNATIVES

No alternative alignments are considered herein.

7.0 PROJECT IMPACTS

Potential sources of contamination and contamination risk at the roadway widening area associated with contaminants originating at 26 commercial facilities identified in the corridor area are summarized on Table 1. The identified facilities appear to present no or low risk of contaminant impacts, except for the following:

Medium Risk Facilities

- NE Cleaners 1634/1640 West Granada Boulevard (Facility 15 on Figure 3C)
- Texaco Station 1629 West Granada Boulevard (Facility 18 on Figure 3C)
- Ormond Beach Cleaners 1482 West Granada Boulevard (Facility 23 on Figure 3C)



High Risk Facilities

- BP Station 1628 West Granada Boulevard (Facility 16 on Figure 3C)
- Former Shell Station 1546 West Granada Boulevard (Facility 20 on Figure 3C)
- Chevron Station 1520 West Granada Boulevard (Facility 21 on Figure 3C)

8.0 **REGULATORY STATUS OF SITES**

Nodarse/Terracon identified activities at the High Risk Facilities that a regulatory agency is, has, or may take an action where potential contamination could have an impact on the project at this time. A summary of recommendations concerning the High Risk Facilities is provided on Table 1, an in the following section.

9.0 **RECOMMENDATIONS**

Nodarse/Terracon recommends conducting additional evaluation of the following High Risk Facilities:

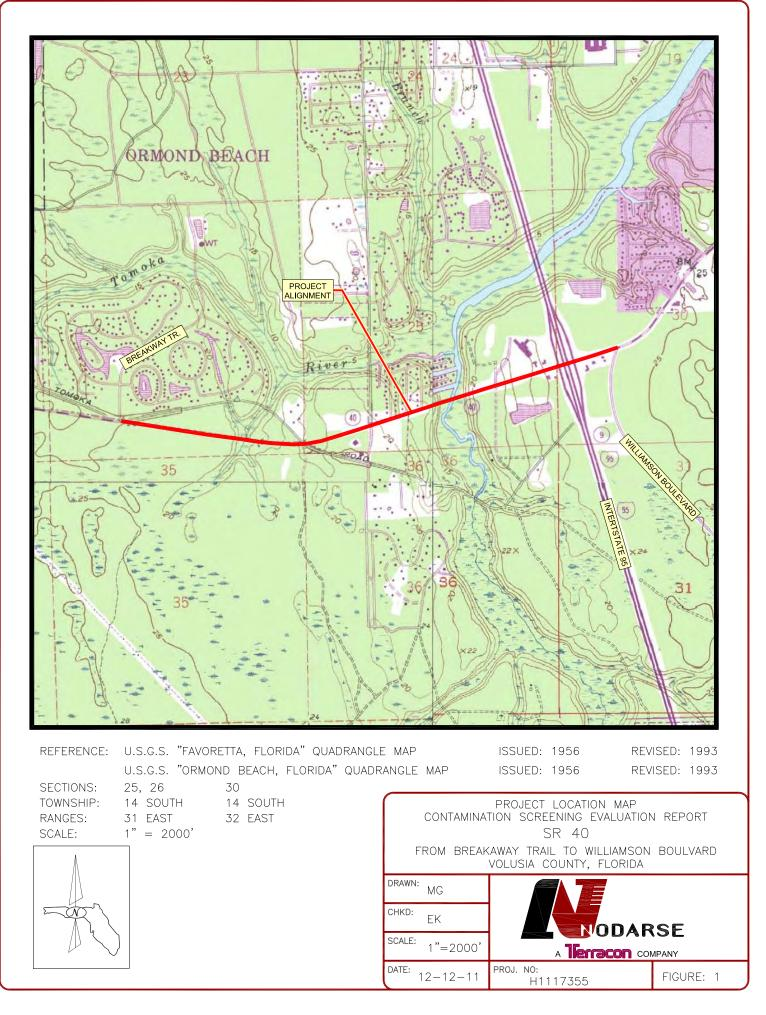
- 1628 West Granada Boulevard (BP Station, fka: Sunshine Food Mart #204, Amoco **#761), Facility 16 on Figure 3C, Table 1 and Appendix C and D**: Evaluate whether existing monitor wells in ROW areas and proposed remedial equipment in south ROW will interfere with proposed road widening. Figures in Appendix C identified as Facility 16 (Sunshine Food Mart No. 204) obtained from a Remedial Action Plan Modification Addendum dated November 29, 2011 show the location of existing monitor wells in the ROW areas, area of petroleum contamination in soil and groundwater, and proposed air sparge wells, multiphase extraction wells and piping in the south ROW area. Construction of the proposed air sparge wells, multiphase extraction wells and associated piping in the ROW is proposed in 2012. The Volusia County Growth and Resource Management Department, Environmental Management (VCEM) is the regulatory agency managing the petroleum cleanup. The VCEM project manager should contacted to discuss timing of the proposed roadway widening and remedial equipment construction to evaluate whether placement of the proposed well heads may be redesigned now to allow access outside the proposed road widening. Alternatively, the well head access vaults could be moved during the roadway widening by trenching and replacing the well head structures at locations agreeable to VCEM and FDOT. The existing monitoring wells in the ROW may require replacement at locations agreeable to VCEM and FDOT.
- 1546 West Granada Boulevard (Vacant, fka: Shell First Coast Energy #1099/2517, Tomoka Food Mart, A+S Food Mart, BP 24475), Facility 20 on Figure 3C and Table



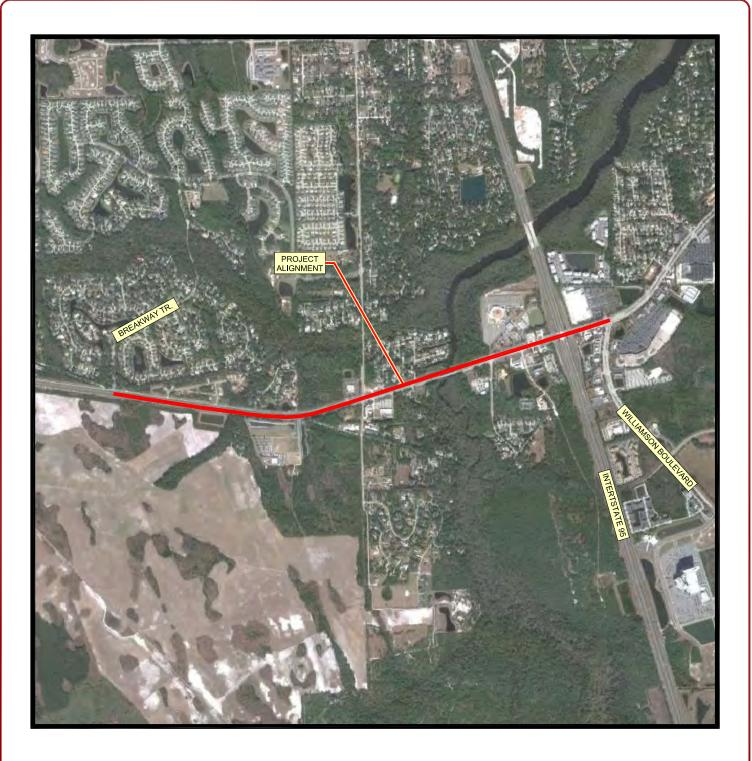
1: Evaluate whether existing monitor wells in ROW areas and median, and proposed remedial equipment in south ROW will interfere with proposed road widening. Figures in Appendix C identified as Facility 20 (Former BP 24475) obtained from a *Level 1 Remedial Action Plan* dated December 20, 2010 show the location of existing monitor wells in the median and ROW areas, petroleum contaminant concentrations at sampling locations in soil and groundwater, and proposed air sparge points, soil vapor extraction wells and trenching in the road and south ROW. The VCEM is the regulatory agency managing the petroleum cleanup. The VCEM project manager should contacted to discuss timing of the proposed roadway widening and remedial equipment construction to evaluate whether placement of the proposed well heads may be redesigned now to allow access outside the proposed road widening. Alternatively, the well head access vaults could be moved during the roadway widening by trenching and replacing the well head structures at locations agreeable to VCEM and FDOT. The existing monitoring wells in the ROW may require replacement at locations agreeable to VCEM and FDOT.

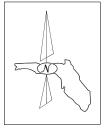
1520 West Granada Boulevard (Chevron/Kangaroo Express, fka: Handy Way No. 2574, The Pantry No. 2574), Facility 21 on Figure 3C and Table 1: Conduct Level II assessment - soil sampling and analysis to determine the potential presence of petroleum contamination in soil in the area of identified petroleum contaminants in groundwater at the south ROW in advance of widening so that worker health and safety and proper management of impacted soils may be considered. Evaluate whether existing monitor wells in ROW areas and median, and existing remedial equipment in south ROW will interfere with proposed road widening. Figures in Appendix C identified as Facility 21 (Handy Way No. 2574) obtained from a Supplemental Site Assessment Report dated July 25, 2011 in Appendix C show the location of existing monitor wells in the median and ROW areas, area of groundwater contamination approaching the south ROW where Level II soil sampling is recommended, and existing air sparge points, soil vapor extraction wells and trenching located in the south ROW. The VCEM is the regulatory agency managing the petroleum cleanup. The VCEM project manager should be contacted to discuss timing of the proposed roadway widening to evaluate whether movement of air sparge points and soil vapor extraction well heads and trenching to locations agreeable to VCEM and FDOT should be conducted before or during the The existing monitoring wells in the ROW may require replacement at widenina. locations agreeable to VCEM and FDOT.

FIGURES

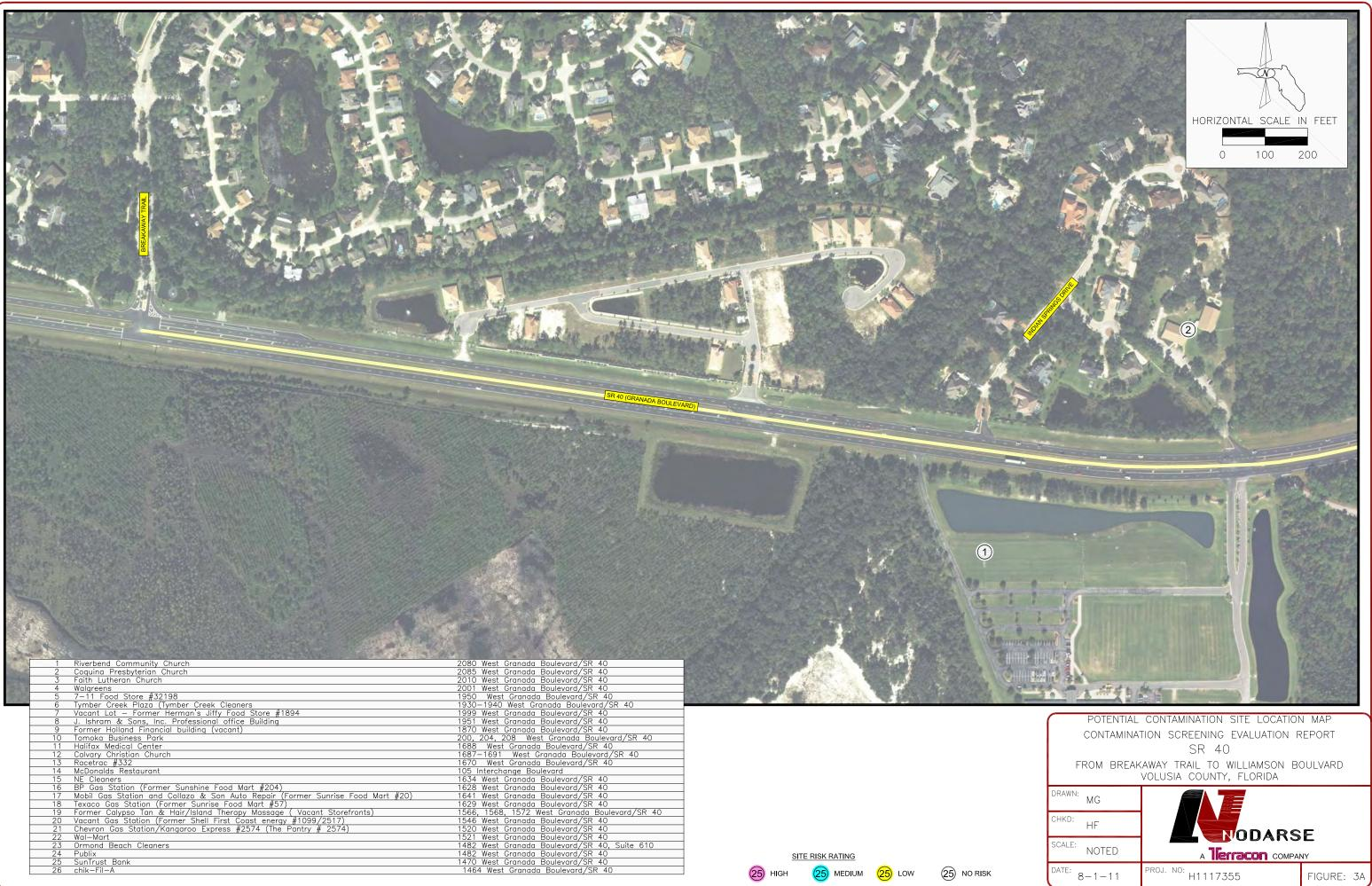


Dec 22, 2011-1:56pm N:\Projects\2011\H111755\PROJECT DOCUMENTS (Reports-Letters-Drafts to Clients)\Cod\H117555-Figure-1.awg

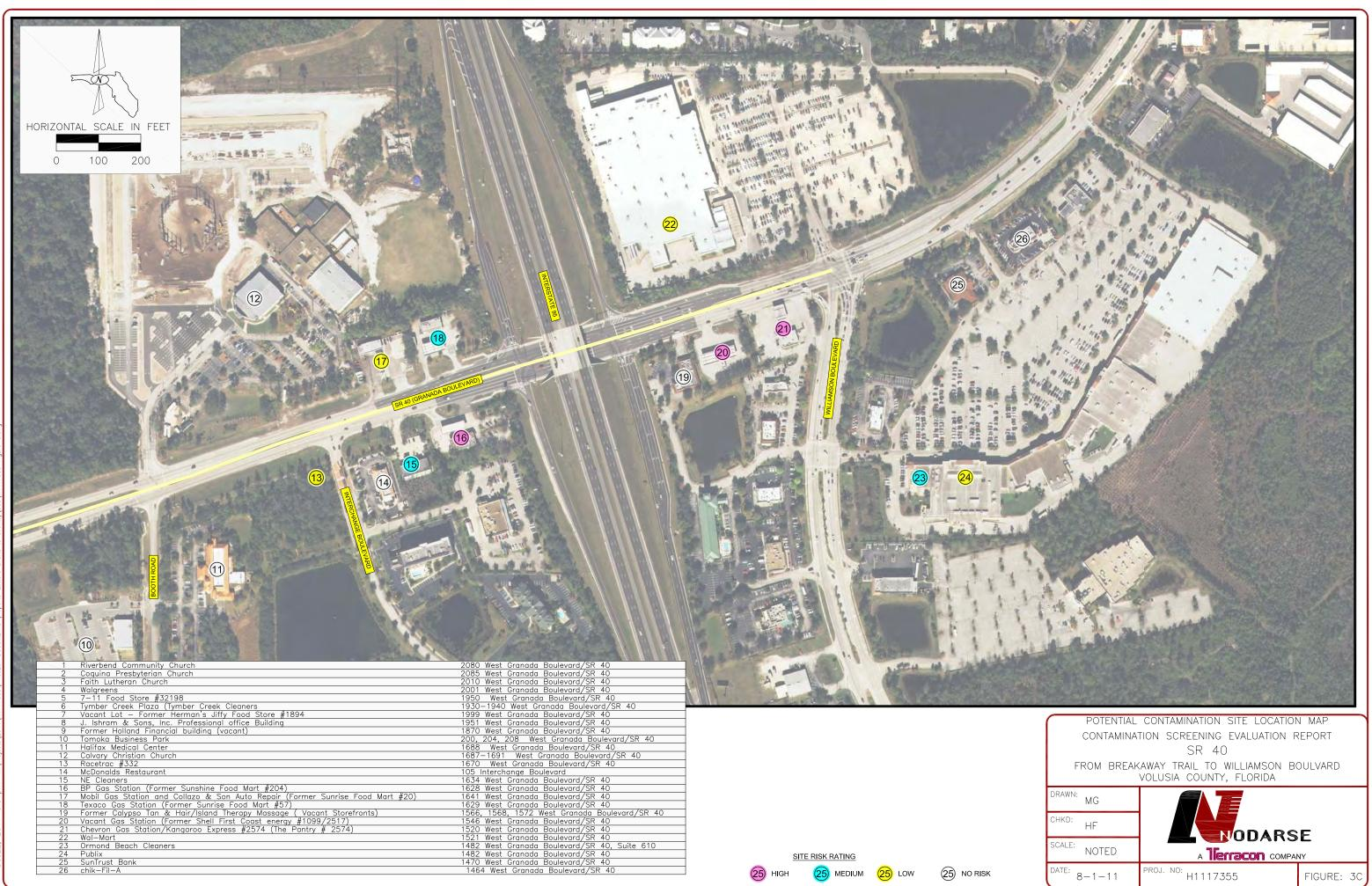


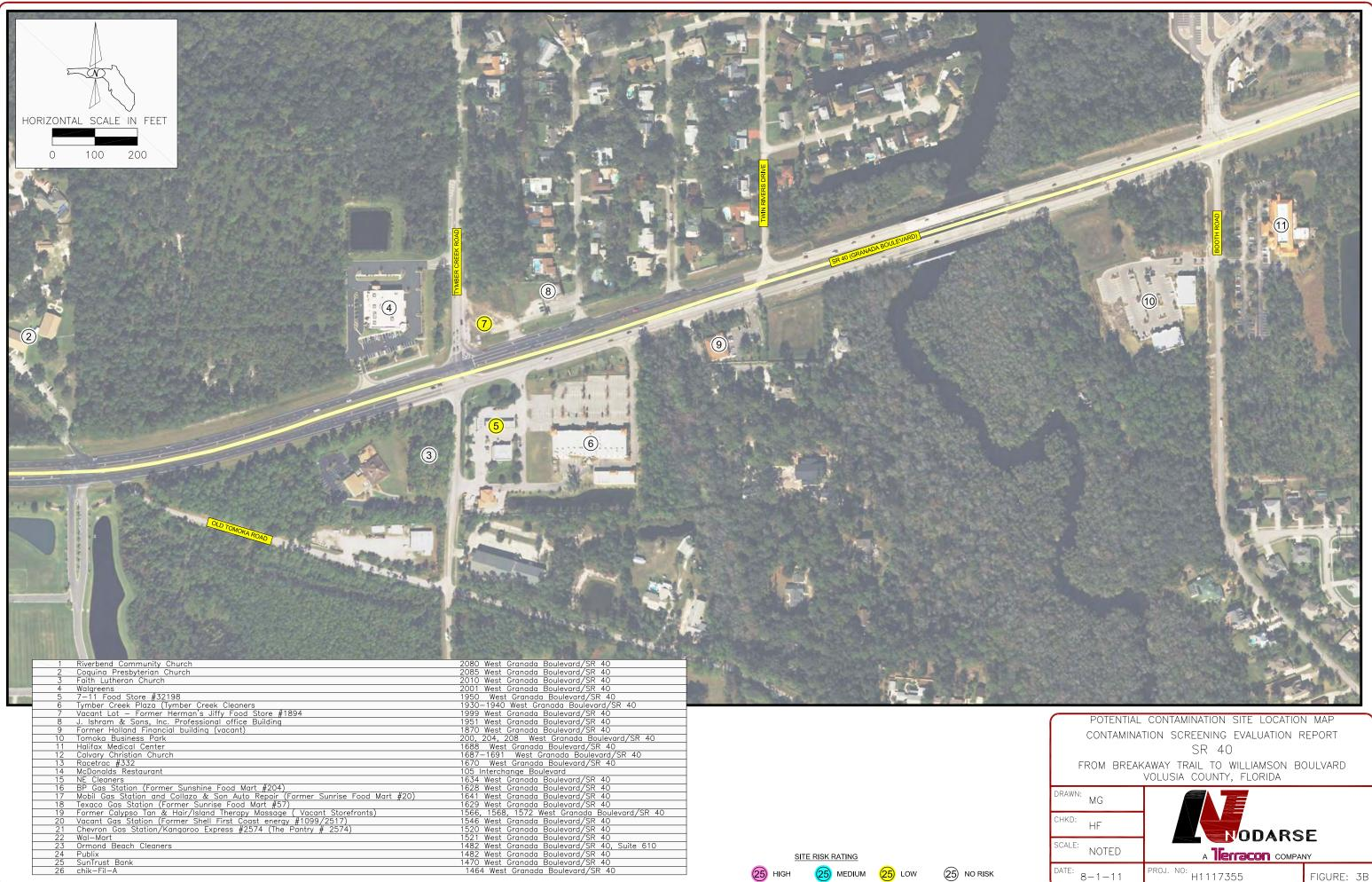


	PHOTOGRAPH – LAND USE TION SCREENING EVALUATION SR 40	
	AWAY TRAIL TO WILLIAMSON VOLUSIA COUNTY, FLORIDA	BOULVARD
drawn: MG		
CHKD: EK	NODAR	SE
SCALE: 1"=2000'		
DATE: 12-12-11	proj. no: H1117355	FIGURE: 2









1464 West Granada Boulevard/SR 40

Ormond Beach Cleaners Publix SunTrust Bank

chik-Fil-A

(25) NO RISK

SCALE:

NOTED

DATE: 8-1-11 PROJ. NO: H1117355

A Terracon COMPANY

FIGURE: 3B

TABLES

TABLE 1 Contamination Risk Potential Summary SR 40 (West Granada Blvd) From Breakaway Trail to Williamson Blvd Ormond Beach, Volusia County, Florida December 2011

No.	Facility Name	Site Address	Approximate Distance from ROW, feet	Database Listings	Facilility Regulatory Information Summary	Evaluation of Recognized Environmental Concerns	Contamination Evaluation Rating	Recommendations
1	Riverbend Community Church, Academy	2080 West Granada Boulevard/SR 40	Adjoining	County-SQG	FDEP records indicate facility is not a hazardous waste generator.	No indications of contaminants identified.	No	None at this time
2	Coquina Presbyterian Church	2085 West Granada Boulevard/SR 40	300	None	No hazardous material generator or registered petroleum storage tanks.	No indications of contaminants identified.	No	None at this time
3	Faith Lutheran Church	2010 West Granada Boulevard/SR 40	Adjoining	None	No hazardous material generator or registered petroleum storage tanks.	No indications of contaminants identified.	No	None at this time
4	Walgreens	2001 West Granada Boulevard/SR 40	Adjoining	County-SQG	Generator status not determined.	No indications of contaminants identified.	No	None at this time
5	7-Eleven Food Store #32198	1950 West Granada Boulevard/SR 40	Adjoining	FDEP LUST, UST, Spills	This operating filling station (FDEP Facility ID No. 9700500) reported a petroleum discharge in October 2006. A Supplemental Site Assessment Report dated January 7, 2008 indicated groundwater was measured approximately 3 to 4 feet below ground surface and petroleum constituent concentrations soil & groundwater did not exceed cleanup target levels. The FDEP issue a SRCO on 3/13/2008. A FDEP Storage Tank Facility Annual Compliance Site Inspection Report dated 10/6/2011 indicates the facility was operating in compliance.	SRCO granted by FDEP in March 2008. No indications of subsequent discharges identified.	Low	None at this time
6	Tymber Creek Plaza (Tymber Creek Cleaners)	1930-1940 West Granada Boulevard/SR 40	Adjoining	None	No hazardous material generator or registered petroleum storage tanks. Dry cleaning not conducted at facility, clothes drop-off location.	No indications of contaminants identified.	No	None at this time
7	Vacant Lot - Former Herman's Jiffy Food Store #1894	1999 West Granada Boulevard/SR 40	Adjoining	FDEP LUST, UST, Spills	This former filling station (FDEP Facility ID No. 8517451) is currently a vacant lot. A petroleum discharge was reported 4/13/1999. A <i>Post Active Remediation Monitoring Report</i> dated 6/3/2003 indicates groundwater was measured approximately 2 to 3 feet below ground surface, groundwater flow was meaured toward the northeast and petroleum contaminant concentrations in groundwater did not exceed cleanup target levels. The facility received a SRCO on 10/23/2003.	SRCO granted by FDEP in October 2003. No subsequent gasoline storage or dispensing activities documented.	Low	None at this time
8	J. Ishram & Sons, Inc. Professional office Building	1951 West Granada Boulevard/SR 40	Adjoining	None	No hazardous material generator or registered petroleum storage tanks.	No indications of contaminants identified.	No	None at this time
9	Former Holland Financial building (vacant)	1870-1910 West Granada Boulevard/SR 40	Adjoining	None	No hazardous material generator or registered petroleum storage tanks. The drycleaner ships the clothes offsite for processing.	No indications of contaminants identified.	No	None at this time
10	Tomoka Business Park	200, 204, 208 Booth Road	100	None	No hazardous material generator or registered petroleum storage tanks	No indications of contaminants identified.	No	None at this time
11	Halifax Medical Center, Childrens Medical Center, Twlight Pediatrics	1688 West Granada Boulevard/SR 40	Adjoining	County-SQG	Childrens Medical Center: CESQG, Twilght Pediatrics: Generator status not determined.	No indications of contaminants identified.	No	None at this time
12	Calvery Christian Church	1687-1691 West Granada Boulevard/SR 40	Adjoining	County-SQG	Conditionally-Exempt Small Quantity Generator	No indications of contaminants identified.	No	None at this time
13	Racetrac #332	1670 West Granada Boulevard/SR 40	Adjoining	UST	This filling station is currently operating (FDEP Facility ID No. 9812188). The tanks were installed in June 2010. A FDEP Storage Tank Facility Installation Site Inspection Report dated 6/10/2010 indicates the facility was operating in complinace. No discharges, leaks or spills identified.	USTs and piping constructed with secondary containment, no compliance violations or discharges identified.	Low	None at this time
14	McDonalds Restaurant	105 Interchange Boulevard	Adjoining	None	No hazardous material generator or registered petroleum storage tanks.	No indications of contaminants identified.	Low	None at this time
15	NE Cleaners	1634/1640 West Granada Boulevard/SR 40	Adjoining	Drycleaner, RCRA- SQG	Active dry cleaner facility (FDEP Facility #9811233, FLR000094045). No discharges or compliance documention identified.	Low potential for impact to soils within SR 40 ROW, based on distance of drycleaner machine.	Medium	None at this time

TABLE 1 Contamination Risk Potential Summary SR 40 (West Granada Blvd) From Breakaway Trail to Williamson Blvd Ormond Beach, Volusia County, Florida December 2011

No.	Facility Name	Site Address	Approximate Distance from ROW, feet	Database Listings	Facilility Regulatory Information Summary	Evaluation of Recognized Environmental Concerns	Contamination Evaluation Rating	Recommendations
16	BP Station (Former Sunshine Food Mart #204, Amoco #761)	1628 West Granada Boulevard/SR 40	Adjoining	UST, LUST, SPILLS	This operating filling station (FDEP Facility ID No. 8517258) reported a petroleum discharge on 12/5/1988, which was found eligible for the FDEP's Petroleum Cleanup Program and assigned a cleanup priority score of 76. Monitoring wells were observed at in the SR 40 ROW during site reconnaissance. A revised <i>Supplemental Site Assessment Report</i> dated January 2009 indicates groundwater was measured approximately 3 to 5 feet below ground surface with flow toward the northwest. An <i>OffSite Notice</i> was issued for this facility to Mr. Randy Stafford of the FDOT District 5 regarding GW Contamination in the Granada Blvd ROW on 10/22/10. Figures obtained from a <i>Remedial Action Plan Modification Addendum</i> dated 11/29/11 are contained in Appendix D, which indicate the extent of soil contamination is defined within the facility boundary; however, petroleum contaminant concentrations exceeding elaunp target levels extend below Granada Blvd and installation of remedial equipment in the south ROW area is proposed.	Petroleum contamination groundwater plume is under SR 40.	High	Evaluate whether proposed remedial equipment in south ROW will interfere with proposed road widening, see Facility #16 figures in Appendix D.
17	Mobil Station and Collazo & Son Auto Repair (Former Sunrise Food Mart #20, Tiny's Auto Repair, Disalvo Auto Repair)	1641 West Granada Boulevard/SR 40	Adjoining	UST, LUST, SPILLS, County- SQG	This operating filling station (FDEP Facility ID No. 8622825) reported a petroleum discharge on 11/16/1995. A Year 1, Annual Post Active Remediation Monitoring Report dated 8/27/2009 indicated groundwater was measured approximately 4 to 10 feet below ground surface, flow was toward the northwest and petroleum concentrations in groundwater did not exceed gleanup target levels. The FDEP issued a SRCO on 1/14/2010. A FDEP <i>Storage Tank Facility Annual Compliance Site Inspection Report</i> dated 9/21/2011 indicates the facility was operating in "major out of compliance"; however, no indications of a discharge were noted. During the site reconnaissance, several drums were observed in secondary containment outside with no cover.	The discharge at this facility received an SRCO on 1/14/2010. Groundwater flow away from roadway.	Low	None at this time
18	Texaco Station (Former Sunrise Food Mart #57, Hess, Chevron)	1629 West Granada Boulevard/SR 40	Adjoining	UST, LUST, SPILLS, County- SQG	This operating filling station (FDEP Facility ID No. 8517543) reported a petroleum discharge on 12/21/1988, which was found eligible for the FDEP's Petroleum Cleanup Program and assigned a cleanup priority score of 72. An L3-LSRAP dated 8/19/2011 indicates groundwater was measured approximately 3 to 10 feet below ground surface with flow toward the northwest and the extent of petroleum contamination was defined within the facility boundaries. Monitoring wells were observed druing reconnaissance along the grassy shoulder of the north ROW.	Petroleum contaminants defined within facility boundary. Groundwater flow away from roadway.	Medium	None at this time
19	Former Calypso Tan & Hair/Island Therapy Massage (Vacant Storefronts)	1566, 1568, 1572 West Granada Boulevard/SR 40	Adjoining	None	No hazardous material generator or registered petroleum storage tanks. Monitoring wells were observed in the northeastern portion of this property adjacent to the former Shell station to the east at 1546 W. Granada Blvd.	Monitor wells associated with east-adjoining former Shell station petroleum contamination plume extending below SR 40.	None	None at this time, other than recommended for the following former Shell station.
20	Vacant Filling Station (Former Shell First Coast Energy #1099/2517, BP 24475, Tomoka BP, A+S Food Mart)	1546 West Granada Boulevard/SR 40	Adjoining		This closed fillig station (FDEP Facility ID No. 8517248) reported petroleum discharge 7/2/1992, which was fould eligible for the FDEP's Petroleum Cleanup Program and assigned a cleanup priority score of 73. An Offsite Notice was issued for this site to Mr. Randy Stafford of the FDOT District 5 regarding GW Contamination in the Granada Blvd ROW on 10/22/10. A Level 1 RAP dated 12/20/2010 indicates groundwater was measured approximately 5 to 7 feet below ground surface with flow to the northwest. Figures obtained from the report are contained in Appendix D, which indicate the extent of soil contamination was defined within the facility boundary; however, petroleum contaminant concentrations exceeding cleanup target levels may extend below Granada Blvd and installation of remedial equipment in the south ROW area is proposed. Monitoring wells were observed at this facility in the SR 40 ROW along the grassy shoulder and median of the roadway.	Petroleum contamination groundwater plume is under SR 40.	High	Evaluate whether proposed remedial equipment in south ROW will interfere with proposed road widening. See Facility #20 figures in Appendix D.

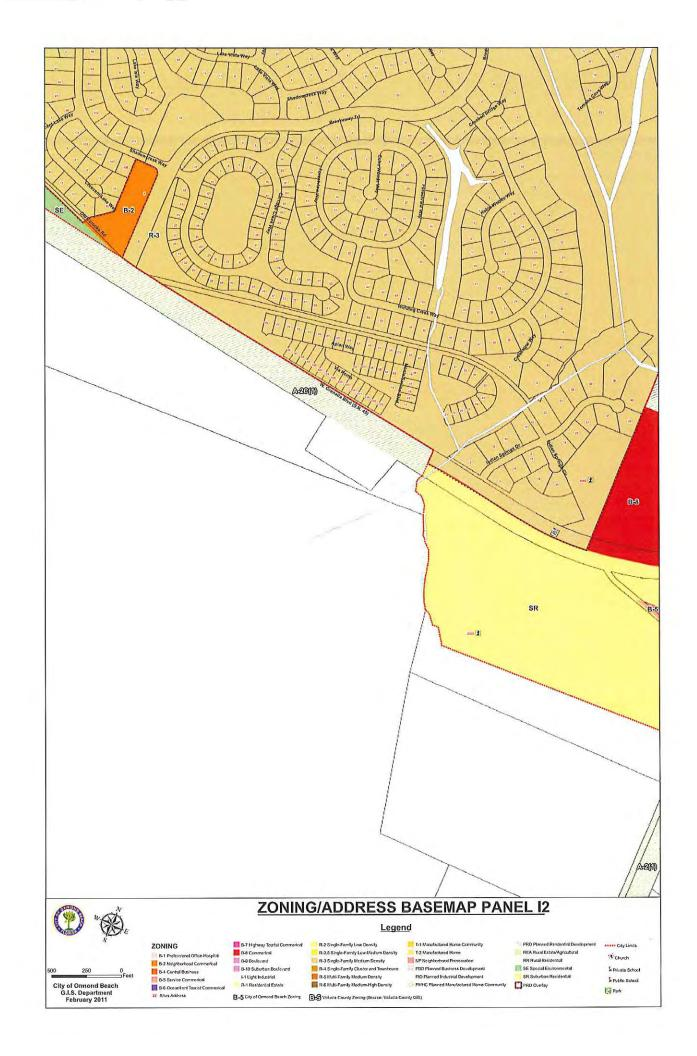
TABLE 1 Contamination Risk Potential Summary SR 40 (West Granada Blvd) From Breakaway Trail to Williamson Blvd Ormond Beach, Volusia County, Florida December 2011

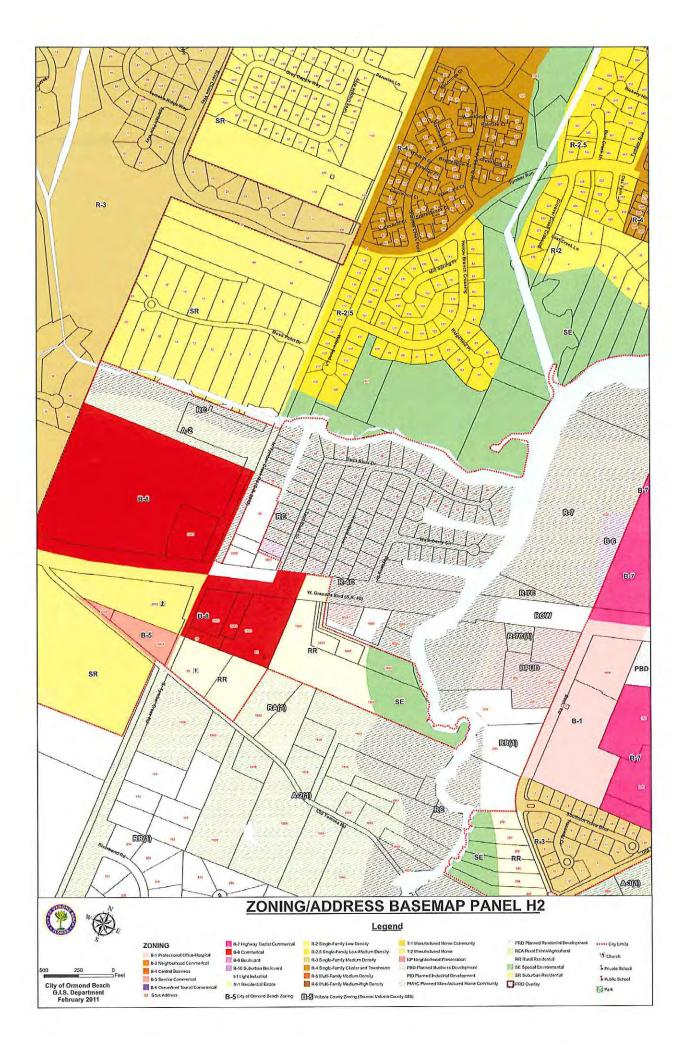
No.	Facility Name	Site Address	Approximate Distance from ROW, feet	Database Listings	Facilility Regulatory Information Summary	Evaluation of Recognized Environmental Concerns	Contamination Evaluation Rating	Recommendations
21	Chevron/Kangaroo Express #2574 (The Pantry # 2574, aka Handyway)	1520 West Granada Boulevard/SR 40	Adjoining	UST, LUST, SPILLS	This operating filling station (FDEP Facility ID No. 8517430) is a reported LUST facility found eligible for the FDEP's Petroleum Cleanup Program with a current cleanup priority score of 73. A <i>Supplemental Site Assessment Report</i> dated July 25, 2011 indicates groundwater was measured approximately 5 to 10 feet bas with flow to the northwest toward SR 40. Petroleum contaminants in groundwater appear to have migrated below the SR 40 south ROW. Soil assessment activities conducted north of the sidewalk did not identify indications of petroleum contaminant in soils above the water table; however, no soil assessment appears to have been conducted in the ROW in the area where petroleum contaminants were indicated in groundwater. Figures obtained from the report are contained in Appendix D, The Volusia County Environmental Management report review letter dated December 30, 2011 indicates remediation iin progress. Monitoring wells associated with this facility were observed in the SR 40 ROW median and ROW.	No soil assessment appears to have been conducted in the ROW in the area where petroleum contaminants were indicated in groundwater	High	Level II assessment: soil sampling and analysis to determine the condition of environmental contamination in the ROW in the area of identified petroleum contaminants in groundwater. Evaluate whether existing remedial equipment in south ROW will interfere with proposed road widening. See Facility #21 figures in Appendix D.
22	Wal-Mart	1521 West Granada Boulevard/SR 40	Adjoining	AST, County-SQG	Not a hazardous waste generator. This emergency generator AST (FDEP Facility ID No. 9805752) was in compliance on the most recent FDEP inspection dated 12/8/2010. No discharges have been reported for this site.	No discharges have been reported and the facility is in compliance.	Low	None at this time
23	Ormond Beach Cleaners	1482 West Granada Boulevard/SR 40, Suite 610	400	Cleanup, Dry	This drycleaner facility is in the FDEP Drycleaning Solvent Cleanup Program. It has a current priority cleanup score of 99. However, this is below the minimum score required for active cleanup. No recent assessment data were available in Oculus.	Low potential for impact to soils within SR 40 ROW, based on distance of facility	Medium	None at this time
24	Publix	1482 West Granada Boulevard/SR 40	400	AST	This emergency generator AST (FDEP Facility ID No. 9808247) was in compliance on the most recent FDEP inspection dated 12/8/2010. No discharges have been reported .	No discharges have been reported and the facility is in compliance.	Low	None at this time
25	SunTrust Bank	1470 West Granada Boulevard/SR 40	200	None	No hazardous material generator or registered petroleum storage tanks.	No indications of contaminants identified.	No	None at this time
26	Chik-Fil-A	1464 West Granada Boulevard/SR 40	300	None	No hazardous material generator or registered petroleum storage tanks.	No indications of contaminants identified.	No	None at this time

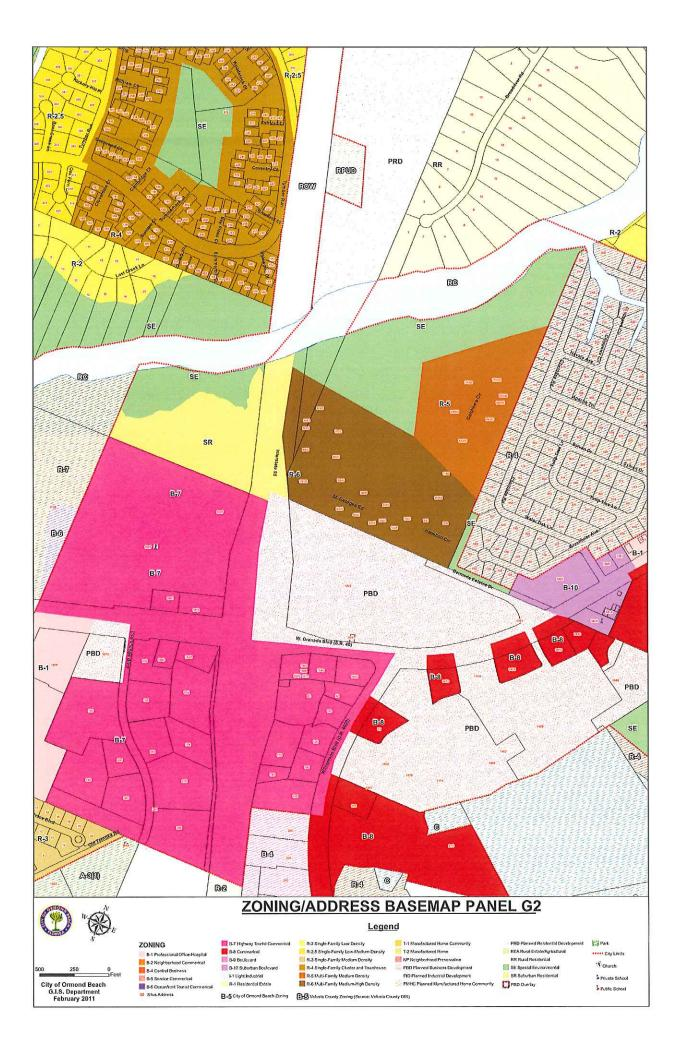
Red - High Risk Facilities Blue - Medium Risk Facilities Yellow - Low Risk Facilities White - No Risk Facilities


APPENDIX A


Corridor Land Use and Soils Information

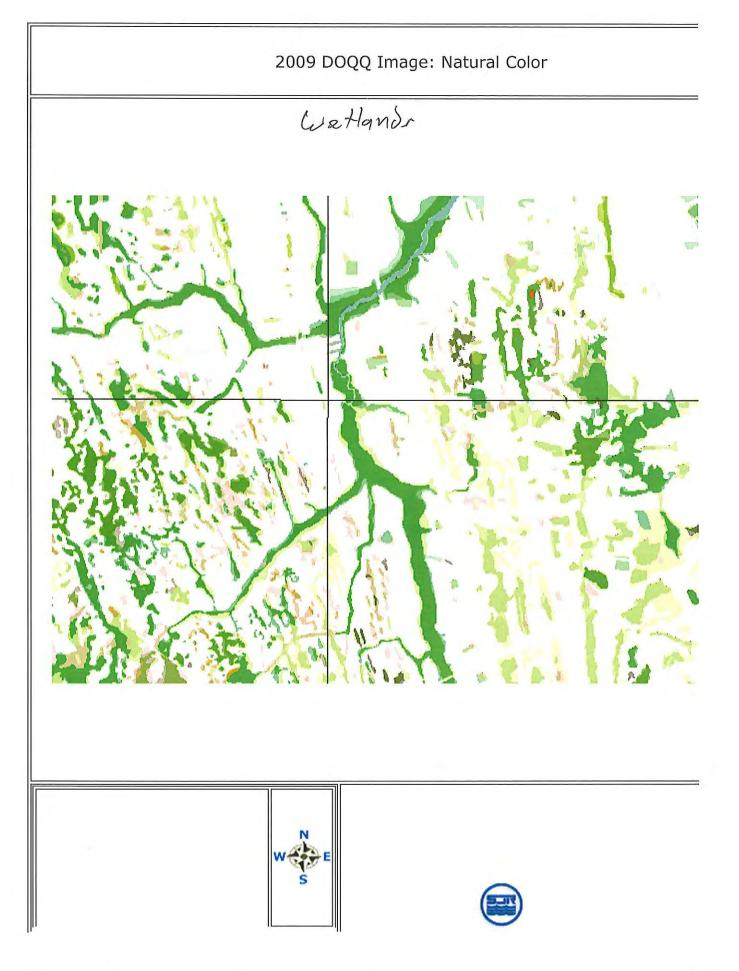


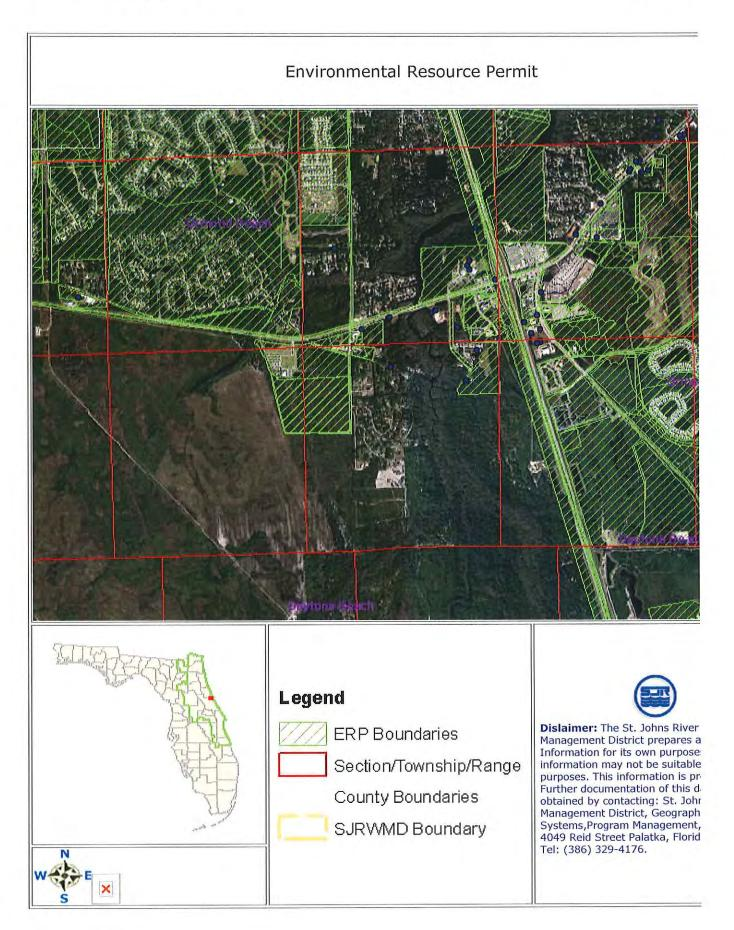


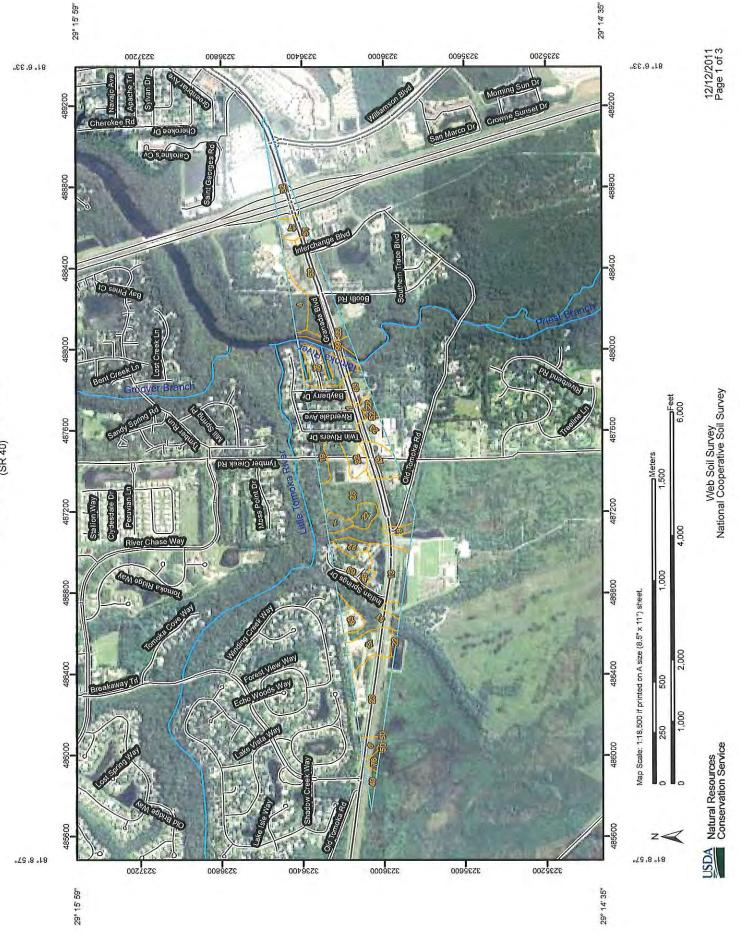












Soil Map—Volusia County, Florida (SR 40) Soil Map-Volusia County, Florida (SR 40)

MAP INFORMATION	Map Scale: 1:18,500 if printed on A size (8.5" × 11") sheet.	The soil surveys that comprise your AOI were mapped at 1:20,000.	Please rely on the bar scale on each map sheet for accurate map	measurements.	Source of Man' Natural Resources Conservation Service	Web Soil Survey URL: http://websoilsurvey.nrcs.usda.gov	Coordinate System: UTM Zone 17N NAD83	This product is generated from the USDA-NRCS certified data as of	the version date(s) listed below.	Soil Survey Area: Volusia County, Florida	14	Date(s) aerial images were photographed: 11/5/2007; 11/6/2007	The orthophoto or other base map on which the soil lines were	compiled and digitized probably differs from the background	imagery displayed on mese maps. As a result, some minor simiting of map unit boundaries may be evident.													
	Very Stony Spot	Wet Spot	Other	Social line Footstand	Culls.		Short Steep Stope	Other	eatures	Cities	tures	Streams and Canals	ation	Rails	Interstate Highways	US Routes	Major Roads	Local Roads										
LEGEND	8	*		Canad	operial	ð i		**	Political Features	0	Water Features	2	Transportation	ŧ	\$	5	1	\$										
MAPL	Area of Interest (AOI)	Area of Interest (AOI)		Soil Map Units	Special Point Features	Blowout	Borrow Pit	Clark Party	ciay spor	Closed Depression	Gravel Pit	Gravelly Spot	Landfill	Lava Flow	Marsh or swamp	Mine or Quarry	Miscellaneous Water	Perennial Water	Rock Outcrop	Saline Spot	Sandy Spot	Severely Eroded Spot	Sinkhole	Slide or Slip	Sodic Spot	Spoil Area	Stony Spot	
	Area of Int		Soils		Special	Э		3	*	•	×	*	0	٧	4	*	0	۲	>	+	22	\$	٥	\$	ø	ss	0	

12/12/2011 Page 2 of 3

Web Soil Survey National Cooperative Soil Survey

USDA Natural Resources Conservation Service

Map Unit Legend

	Volusia County, Florida (FL127)	127)	
Map Unit Symbol	Map Unit Name	Acres in AOI	Percent of AOI
	Apopka fine sand, 0 to 5 percent stopes	15.9	8.3%
4	Astatula fine sand, 0 to 8 percent slopes	4.4	2.3%
ω	Basinger fine sand, depressional	3.4	1.7%
10	Cassia fine sand	12.7	6.6%
17	Daytona sand, 0 to 5 percent slopes	11,0	5.7%
19	Deland fine sand, 0 to 5 percent slopes	3.3	1.7%
22	Electra fine sand, 0 to 5 percent slopes	12.0	6.2%
23	Farmton fine sand	52.7	27.4%
32	Myakka fine sand	8.2	4.3%
49	Pomona fine sand	9.4	4.9%
50	Pomona fine sand, depressional	0.1	0.1%
51	Pomona-St. Johns complex	9.3	4.8%
52	Pompano fine sand	0.5	0.3%
54	Quartzipsamments, gently sloping	7.6	4.0%
63	Tavares fine sand, 0 to 5 percent slopes	32.7	17.0%
65	Terra Ceia muck	2.3	1.2%
76	Wauchula fine sand, depressional	1.2	0.6%
60	Water	5.5	2.9%
Totals for Area of Interest	terest	192.2	100.0%

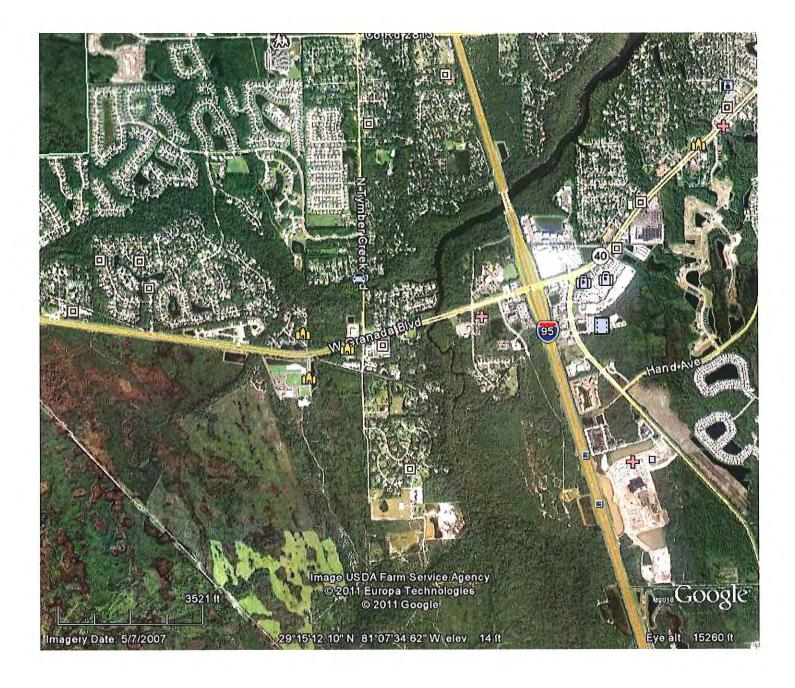
SR 40

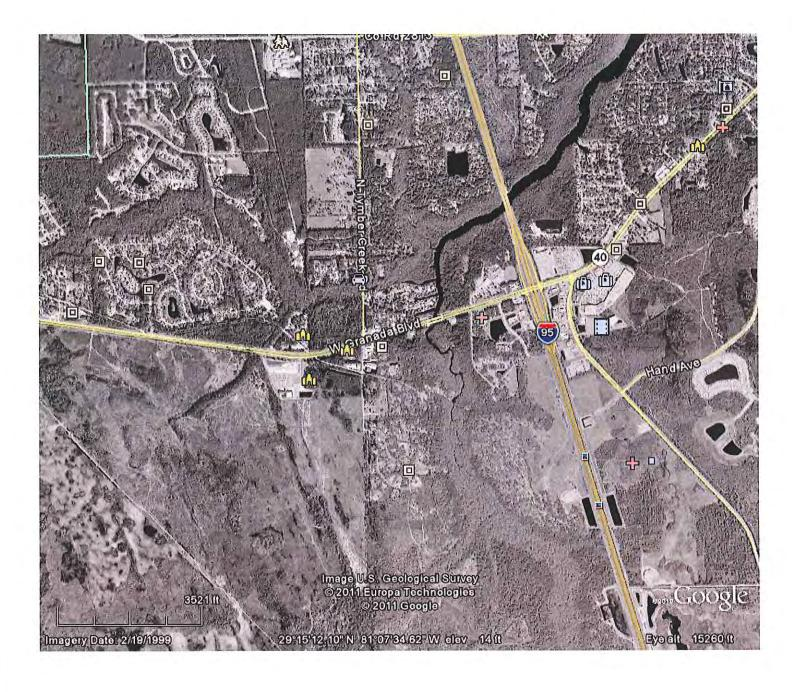
12/12/2011 Page 3 of 3

Web Soil Survey National Cooperative Soil Survey

USDA Natural Resources Conservation Service












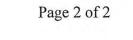



1984



The Foundation for The Cator Nation © 2004 - 2010 University of Florida George A. Smathers Libraries. All rights reserved. Acceptable Use, Copyright, and Disclaimer Statement Powered by University of Florida Digital Collections - SobekCM - 3.02 - mvs

http://ufdc.ufl.edu/UF00071789/00068/63x?coord=29.254493980512382,-81.147882461... 12/22/2011






The Foundation for The Gator Nation © 2004 - 2010 University of Florida George A. Smathers Libraries. All rights reserved. Acceptable Use, Copyright, and Disclaimer Statement Powered by University of Florida Digital Collections - SobekCM - 3.02 - mvs

http://ufdc.ufl.edu/UF00071789/00068/43x?coord=29.254493980512382,-81.147882461... 12/22/2011



OF IFLORIDA The Foundation for The Cater Nation
 © 2004 - 2010 University of Florida George A. Smathers Libraries.
 All rights reserved.
 Acceptable Use, Copyright, and Disclaimer Statement
 Powered by University of Florida Digital Collections - SobekCM - 3.02 - mvs

http://ufdc.ufl.edu/UF00071743/00015/1x?coord=29.254493980512382,-81.1478824615... 12/22/2011



The Foundation for The Gater Nation © 2004 - 2010 University of Florida George A. Smathers Libraries. All rights reserved. Acceptable Use, Copyright, and Disclaimer Statement Powered by University of Florida Digital Collections - SobekCM - 3.02 - mvs

http://ufdc.ufl.edu/UF00071743/00015/1x?coord=29.254493980512382,-81.1478824615... 12/22/2011

- Title: Aerial photographs of Volusia County Flight 3V (1958)
- URL: http://ufdc.ufl.edu//UF00071789/00015
- Site: University of Florida Digital Collections



- Title: Aerial photographs of Volusia County Flight 3V (1958)
- URL: http://ufdc.ufl.edu//UF00071789/00015
- Site: University of Florida Digital Collections






UF FLORIDA

The Foundation for The Gater Nation © 2004 - 2010 University of Florida George A. Smathers Libraries. All rights reserved. Acceptable Use, Copyright, and Disclaimer Statement Powered by University of Florida Digital Collections - SobekCM - 3.02 - mvs

http://ufdc.ufl.edu/UF00071789/00003/130x?coord=29.254493980512382,-81.14788246... 12/22/2011



UF FLORIDA

The Foundation for The Gater Nation © 2004 - 2010 University of Florida George A. Smathers Libraries. All rights reserved. Acceptable Use, Copyright, and Disclaimer Statement Powered by University of Florida Digital Collections - SobekCM - 3.02 - mvs

APPENDIX B

Environmental Database Report

FirstSearch Technology Corporation

Environmental FirstSearch^m Report

Target Property:

STATE ROAD 40

ORMOND BEACH FL 32174

Job Number: 01-11-0047-301

PREPARED FOR:

Nodarse & Associates

1675 Lee Road

Winter Park, FL 32789

07-28-11



Tel: (407) 265-8900

Fax: (407) 265-8904

Environmental FirstSearch is a registered trademark of FirstSearch Technology Corporation. All rights reserved.

Target Site: STATE ROAD 40

ORMOND BEACH FL 32174

FirstSearch Summary

Database	Sel	Updated	Radius	Site	1/8	1/4	1/2	1/2>	ZIP	TOTALS
NDI	Y	06 10 11	1.00	0	0	0	0	0	0	0
NPL		06-10-11		0	0	0	0	0	0	0
NPL Delisted	Y	06-10-11	0.50	0	0	0	0	-	0	0
CERCLIS	Y	05-31-11	0.50	0	0	0	0	-	0	0
NFRAP	Y	05-31-11	0.50	0	0	0	0	-	0	0
RCRA COR ACT	Y	07-11-11	1.00	0	0	0	0	0	0	0
RCRA TSD	Y	07-11-11	0.50	0	0	0	0	-	0	0
RCRA GEN	Y	07-11-11	0.25	0	5	1	-	-	10	16
RCRA NLR	Y	07-11-11	0.25	0	2	1	-	-	2	5
Federal Brownfield	Y	05-04-11	0.50	0	0	0	0	-	0	0
ERNS	Y	07-18-11	0.15	0	0	0	-	-	8	8
Tribal Lands	Y	12-01-05	1.00	0	0	0	0	0	1	1
State/Tribal Sites	Y	06-02-11	1.00	0	0	0	0	0	0	0
State Spills 90	Y	04-04-11	0.25	1	3	0	-	-	1	5
State/Tribal SWL	Y	04-29-11	0.50	0	0	0	0	-	1	1
State/Tribal LUST	Y	07-06-11	0.50	1	6	0	0	-	2	9
State/Tribal UST/AST	Y	07-06-11	0.25	2	8	2	-	-	6	18
State/Tribal EC	Y	06-07-11	0.50	0	0	0	0	-	0	0
State/Tribal IC	Y	06-07-11	0.25	0	0	0	-	-	0	0
State/Tribal VCP	Y	NA	0.50	0	0	0	0	-	0	0
State/Tribal Brownfields	Y	04-28-11	0.50	0	0	0	0	-	0	0
Federal Other	Y	01-01-10	0.25	0	0	0	-	-	1	1
State Other	Y	11-02-10	0.25	0	0	0	-	-	2	2
Coal Gasification	Y	12-31-05	0.25	0	0	0	-	-	0	0
Federal IC/EC	Ŷ	05-16-11	0.50	0	Õ	Õ	0	-	Õ	0
Dry Cleaners	Ŷ	05-03-11	0.25	0	1	1	_	-	Õ	2
Meth Labs	Y	03-11-11	0.25	0	0	0	-	-	0	0
- TOTALS -				4	25	5	0	0	34	68

Notice of Disclaimer

Due to the limitations, constraints, inaccuracies and incompleteness of government information and computer mapping data currently available to FirstSearch Technology Corp., certain conventions have been utilized in preparing the locations of all federal, state and local agency sites residing in FirstSearch Technology Corp.'s databases. All EPA NPL and state landfill sites are depicted by a rectangle approximating their location and size. The boundaries of the rectangles represent the eastern and western most longitudes; the northern and southern most latitudes. As such, the mapped areas may exceed the actual areas and do not represent the actual boundaries of these properties. All other sites are depicted by a point representing their approximate address location and make no attempt to represent the actual areas of the associated property. Actual boundaries and locations of individual properties can be found in the files residing at the agency responsible for such information.

Waiver of Liability

Although FirstSearch Technology Corp. uses its best efforts to research the actual location of each site, FirstSearch Technology Corp. does not and can not warrant the accuracy of these sites with regard to exact location and size. All authorized users of FirstSearch Technology Corp.'s services proceeding are signifying an understanding of FirstSearch Technology Corp.'s searching and mapping conventions, and agree to waive any and all liability claims associated with search and map results showing incomplete and or inaccurate site locations.

Environmental FirstSearch Site Information Report

Request Date:	07-28-11	Search Type:	LINEAR
Requestor Name:	Kristen Johannessen		2.03 mile(s)
Standard:	AAI	Job Number:	01-11-0047-301

Target Site:STATE ROAD 40ORMOND BEACH FL 32174

Demograph	hics
-----------	------

Sites:	68	Non-Geocoded: 34 Population:	NA
Radon:	NA		
		Site Location	

	Degrees (Decimal)	Degrees (Min/Sec)		<u>UTMs</u>
Longitude:	-81.129116	-81:7:45	Easting:	487454.865
Latitude:	29.25515	29:15:19	Northing:	3236084.491
Elevation:	N/A		Zone:	17

Comment

Comment:

Additional Requests/Services

Adjacent ZIP Codes: 0 Mile(s)	Services:	
ZIP Code City Name	ST Dist/Dir Sel		Requested? Date
		Fire Insurance Maps	No
		Aerial Photographs	No
		Historical Topos	No
		City Directories	No
		Title Search/Env Liens	No
		Municipal Reports	No
		Online Topos	No

Target Property:	STATE ROAD 40
8 1 2	ORMOND BEACH FL 32174

JOB: 01-11-0047-301

TOTAL:	68	GEOCODED: 34	NON GEOCODED: 34	SELE	CTED: ()
Map ID	DB Type	Site Name/ID/Status	Address	Dist/Dir	ElevDiff	Page No.
1	UST	SEVEN ELEVEN 32198 489701270/CLOSED	SR 40 and TIMBER CREEK ORMOND BEACH FL 32174	0.00	N/A	1
1	LUST	7-ELEVEN FOOD STORE 32198 649700500/FACILITY OPEN	1980 W GRANADA BLVD ORMOND BEACH FL 32174	0.00	N/A	3
1	UST	7-ELEVEN FOOD STORE 32198 649700500/OPEN	1950 W GRANADA BLVD ORMOND BEACH FL 32174	0.00	N/A	6
1	SPILLS	7-ELEVEN FOOD STORE 32198 649700500/OPEN	1980 W GRANADA BLVD ORMOND BEACH FL 32174	0.00	N/A	8
2	LUST	SHELL-FIRST COAST ENERGY 1099 648517248/FACILITY CLOSED	1546 W GRANADA BLVD ORMOND BEACH FL 32174	0.01 SE	N/A	10
2	UST	SHELL-FIRST COAST ENERGY 1099 648517248/CLOSED	1546 W GRANADA BLVD ORMOND BEACH FL 32174	0.01 SE	N/A	15
2	SPILLS	SHELL-FIRST COAST ENERGY 1099 648517248/CLOSED	1546 W GRANADA BLVD ORMOND BEACH FL 32174	0.01 SE	N/A	19
2	RCRANLR	BP OIL CO 24475 FLD984215780/NLR	1546 W GRANADA BLVD ORMOND BEACH FL 32174	0.01 SE	N/A	21
2	RCRAGN	BP OIL CO 24475 FLD984215780/SGN	I-95 and SR 40 ORMOND BEACH FL 32174	0.01 SE	N/A	22
3	SPILLS	SUNRISE FOOD MART 20 648622825/OPEN	1641 W GRANADA BLVD ORMOND BEACH FL 32174	0.01 NW	N/A	24
3	LUST	SUNRISE FOOD MART 20 648622825/FACILITY OPEN	1641 HWY 40 and I-10 ORMOND BEACH FL 32174	0.01 NW	N/A	26
3	UST	SUNRISE FOOD MART 20 648622825/OPEN	1641 HWY 40 and I-10 ORMOND BEACH FL 32174	0.01 NW	N/A	30
4	UST	THE PANTRY 2574 DBA/KANGAROO 648517430/OPEN	1520 SR 40 and WILLIAMSON B ORMOND BEACH FL 32174	0.01 SE	N/A	33
4	LUST	THE PANTRY 2574 DBA/KANGAROO 648517430/FACILITY OPEN	1520 SR 40 and WILLIAMSON B ORMOND BEACH FL 32174	0.01 SE	N/A	36
5	LUST	SUNRISE FOOD MART 57 648517543/FACILITY OPEN	1629 HWY 40 and I-75 ORMOND BEACH FL 32174	0.02 NW	N/A	40
5	UST	SUNRISE FOOD MART 57 648517543/OPEN	1629 HWY 40 and I-75 ORMOND BEACH FL 32174	0.02 NW	N/A	43
5	RCRAGN	CHEVRON STATION 47152 FLD984210187/SGN	1629 SR 40 ORMOND BEACH FL 32174	0.02 NW	N/A	44
6	SPILLS	JIFFY FOOD STORE 1894-HERMAN 648517451/CLOSED	1999 SR 40 and TYMER CREEK ORMOND BEACH FL 32174	0.02 NW	N/A	46
6	UST	JIFFY FOOD STORE 1894-HERMAN 648517451/CLOSED	1999 SR 40 and TYMER CREEK ORMOND BEACH FL 32174	0.02 NW	N/A	47
6	LUST	JIFFY FOOD STORE 1894-HERMAN 648517451/FACILITY CLOSED	1999 SR 40 and TYMER CREEK ORMOND BEACH FL 32174	0.02 NW	N/A	49
7	RCRAGN	AMOCO SERVICE STATION 761 FLD984214411/SGN	1628 SR 40 ORMOND BEACH FL 32174	0.03 SE	N/A	50

Target Property:	STATE ROAD 40
	ORMOND BEACH FL 32174

JOB: 01-11-0047-301

TOTAL:	68	GEOCODED: 34	NON GEOCODED: 34	SELE	CTED:	0
Map ID	DB Type	Site Name/ID/Status	Address	Dist/Dir	ElevDiff	Page No.
7	LUST	SUNSHINE FOOD MART 204 648517258/FACILITY OPEN	1628 SR 40 ORMOND BEACH FL 32174	0.03 SE	N/A	52
7	UST	SUNSHINE FOOD MART 204 648517258/OPEN	1628 SR 40 ORMOND BEACH FL 32174	0.03 SE	N/A	56
8	UST	RACETRAC 332 649812188/OPEN	1670 W GRANADA BLVD ORMOND BEACH FL 32174	0.03 SE	N/A	59
9	RCRAGN	NE CLEANERS FLR000094045/SGN	1640 W GRANADA BLVD ORMOND BEACH FL 32174	0.05 SE	N/A	60
9	DRYCLEANER	NE CLEANERS 9811233/OPEN	1640 W GRANADA BLVD ORMOND BEACH FL 32174	0.05 SE	N/A	61
10	RCRANLR	WAL MART 613 FL0001007228/NLR	1521 W GRANADA BLVD ORMOND BEACH FL 32174	0.05 NW	N/A	62
10	RCRAGN	WAL-MART SUPERCENTER 613 FL0001007228/SGN	1521 W GRANADA BLVD ORMOND BEACH FL 32174	0.05 NW	N/A	63
10	UST	WAL-MART SUPERCENTER 613 649805752/OPEN	1521 W GRANADA BLVD ORMOND BEACH FL 32174	0.05 NW	N/A	64
11	UST	ORMOND BEACH CLEANERS 649500356/OPEN	1482 W GRANADA BLVD ORMOND BEACH FL 32174	0.13 SE	N/A	65
11	DRYCLEANER	ORMOND BEACH CLEANERS 9500356/OPEN	1482 W GRANADA BLVD ORMOND BEACH FL 32174	0.13 SE	N/A	66
11	RCRAGN	ORMOND BEACH CLEANERS FLR000080903/VGN	1482 W GRENADA BLVD ORMOND BEACH FL 32174	0.13 SE	N/A	67
11	RCRANLR	ORMOND BEACH CLEANERS FLR000080903/NLR	1482 W GRENADA BLVD ORMOND BEACH FL 32174	0.13 SE	N/A	68
12	UST	PUBLIX SUPER MARKET 446 649808247/OPEN	1748 W GRANADA BLVD ORMOND BEACH FL 32174	0.21 SE	N/A	69

NON GEOCODED:

Target Property:	STATE ROAD 40
	ORMOND BEACH FL 32174

FLT060077831/VGN

GEOCODED: 34

TOTAL:

68

JOB: 01-11-0047-301

0

SELECTED:

34

101121	00					
Map ID	DB Type	Site Name/ID/Status	Address	Dist/Dir	ElevDiff	Page No.
	UST	HAWAIIAN TROPIC 649809803/OPEN	1190 N UNITED STATES HIGHWA ORMOND BEACH FL 32174	NON GC	N/A	N/A
	ERNS	PCL CIVIL CONTRACTOR FOR INS. 430684/UNKNOWN (NRC)	257 N MILE MARKER ON I-95 B ORMOND BEACH FL	NON GC	N/A	N/A
	ERNS	430693/HIGHWAY RELATED	US HWY 1 NEAR I-95 ORMOND BEACH FL	NON GC	N/A	N/A
	SPILLS	ORMOND BEACH CITY LIFT STATION 649801355/CLOSED	TOMOKA AVE ORMOND BEACH FL 32174	NON GC	N/A	N/A
	SWL	DAPRILE PROPERTY 99297/CLEANUP, WASTE REMOV	2235 BAJA TRL ORMOND BEACH FL 32174	NON GC	N/A	N/A
	OTHER	32173/CATTLE VATS	UNKNOWN ORMOND BEACH FL	NON GC	N/A	N/A
	RCRAGN	CAPO INCORPORATED FLT960055465/VGN	2 SUNSHINE BLVD ORMOND BEACH FL 32174	NON GC	N/A	N/A
	UST	CITY OF ORMOND BEACH RIMA RIDG 649812126/CLOSED	HWY 40/ RIMA RIDGE ORMOND BEACH FL 32174	NON GC	N/A	N/A
	ERNS	GRADE CROSSING AT NORTH NOVA R NRC-599267/RAILROAD NON-RELEASE	UNKNOWN ORMOND BEACH FL	NON GC	N/A	N/A
	UST	LOVES TRAVEL STOP 316 649808310/OPEN	1657 US HWY 1 ORMOND BEACH FL 32174	NON GC	N/A	N/A
	UST	ORMOND BEACH CITY LIFT STATION 649801354/CLOSED	SEMINOLE AVE ORMOND BEACH FL 32174	NON GC	N/A	N/A
	UST	ORMOND BEACH CITY LIFT STATION 649801355/CLOSED	TOMOKA AVE ORMOND BEACH FL 32174	NON GC	N/A	N/A
	UST	TEXACO XPRESS LUBE 1006 649812279/CLOSED	340 W GRENANDA BLVD ORMOND BEACH FL	NON GC	N/A	N/A
	LUST	CUNNINGHAM OIL CO 648945037/FACILITY CLOSED	2 S PERROTT ST ORMOND BEACH FL 32174	NON GC	N/A	N/A
	LUST	ORMOND BEACH CITY LIFT STATION 649801355/FACILITY CLOSED	TOMOKA AVE ORMOND BEACH FL 32174	NON GC	N/A	N/A
	FEDOTHER	AQUATIC POOL SUPPLIES 085703FL001	1026 N UNITED STATES HIGHWA ORMOND BEACH FL 32174	NON GC	N/A	N/A
	OTHER	32174/CATTLE VATS	UNKNOWN ORMOND BEACH FL 32174	NON GC	N/A	N/A
	RCRAGN	WYOTECH FLR000149021/VGN	470 DESTINATION DAYTONA LN ORMOND BEACH FL 32174	NON GC	N/A	N/A
	RCRAGN	CITY OF ORMAND BEACH FLT010067460/VGN	501 NORTH ORCHARD ST ORMOND BEACH FL 32174	NON GC	N/A	N/A
	RCRAGN	COLONIAL BANK FLT060077831/VGN	12 COOLIDGE AVE ORMOND BEACH FL 32174	NON GC	N/A	N/A

ORMOND BEACH FL 32174

Target Property:	STATE ROAD 40
	ORMOND BEACH FL 32174

JOB: 01-11-0047-301

TOTAL:	68	GEOCODED: 34	NON GEOCODED: 34	SELE	CTED: ()
Map ID	DB Type	Site Name/ID/Status	Address	Dist/Dir	ElevDiff	Page No.
	RCRAGN	EAGLE CONSTRUCTION AND ENVIRON FLR000146936/TRANSPORTER	100 BUSINESS CENTER DR ORMOND BEACH FL 32174	NON GC	N/A	N/A
	RCRAGN	FLORIDA POWER and LIGHT CO TOM FLR000107318/VGN	2400 SR 40 ORMOND BEACH FL 32174	NON GC	N/A	N/A
	RCRAGN	MICROFLEX FLTMP9203668/VGN	1800 NORTH US 1 ORMOND BEACH FL 32174	NON GC	N/A	N/A
	RCRAGN	ORMOND BEACH WW MGT FLTMP8901890/VGN	550 NORTH ORCHARD ST ORMOND BEACH FL 32174	NON GC	N/A	N/A
	ERNS	I-95 NORTH and SOUTH BOUN NRC-755813/MOBILE	MILE MARKER: UNKNOWN JUST S ORMOND BEACH FL	NON GC	N/A	N/A
	RCRAGN	SALLY BEAUTY SUPPLY FLTMP9203704/VGN	351 WEST GRANADA BLVD ORMOND BEACH FL 32174	NON GC	N/A	N/A
	ERNS	HIGH BRIDGE - NEAR WALTER BOAR NRC-792768/MOBILE	UNKNOWN ORMOND BEACH FL	NON GC	N/A	N/A
	RCRANLR	EAGLE CONSTRUCTION AND ENVIRON FLR000146936/NLR	100 BUSINESS CENTER DR ORMOND BEACH FL 32174	NON GC	N/A	N/A
	RCRANLR	FLORIDA POWER and LIGHT CO TOM FLR000107318/NLR	2400 SR 40 ORMOND BEACH FL 32174	NON GC	N/A	N/A
	ERNS	1190 NORTH US HWY 1 NRC-916336/STORAGE TANK	1190 UNITED STATES HIGHWAY ORMOND BEACH FL	NON GC	N/A	N/A
	ERNS	185 S. YOUNG ST. NRC-918501/STORAGE TANK	185 S YOUNG ST ORMOND BEACH FL	NON GC	N/A	N/A
	ERNS	FALCON TRANSPORT 455582/HIGHWAY RELATED	267 N I 95 ORMOND BEACH FL	NON GC	N/A	N/A
	TRIBALLAND	BUREAU OF INDIAN AFFAIRS CONTA BIA-32174	UNKNOWN FL 32174	NON GC	N/A	N/A
	RCRAGN	PADGETTS BODY SHOP FLD984246033/SGN	620 OAK PL E ORMOND BEACH FL 32174	NON GC	N/A	N/A

Target Property:	STATE ROAD 40 ORMOND BEACH FL 32174		JOB: 0	01-11-0047-301	
		UST			
SEARCH ID: 16	DIST/DIR: 0.00	ELEVATION:	20	MAP ID:	1
NAME: SEVEN ELEVEN ADDRESS: SR 40 and TIMBE ORMOND BEACH VOLUSIA CONTACT: SOURCE: FL DEP	R CREEK	REV: ID1: ID2: STATUS: PHONE:	7/6/11 48970127 9701270. CLOSED	00	
<u>SITE INFORMATION</u> FACILITY TYPE: DEP CO:	A - RETAIL STATION N				
TANK INFORMATION					

I I Get I i oper tyt	ATE ROAD 40 MOND BEACH FL 3217		JOB: 01	-11-0047-301	
		LUST			
SEARCH ID: 27 D	IST/DIR: 0.00	ELEVATION:	16	MAP ID:	1
NAME: 7-ELEVEN FOOD STORE ADDRESS: 1980 W GRANADA BLVD ORMOND BEACH FL 321 VOLUSIA CONTACT: SOURCE: FL DEP		REV: ID1: ID2: STATUS: PHONE:	7/6/11 649700500 9700500.00 FACILITY (386) 672-2) OPEN	
SITE INFORMATION					
OPERATOR: NAME UPDATED: ADDR UPDATED: BAD ADDR INDICATOR: RP ID: RP ROLE: RP BEGIN: NAME:	KATHI EWELL 04/23/2008 10/14/2010 N 20385 ACCOUNT OWNER 04/08/1997 7-ELEVEN INC				
	PO BOX 711 ATTN: FL DALLAS TX 75221 711	REGION COMPLIANCE MGR			
PHONE:	(407)446-4291				
DISCHARGE INFORMATION					
DISCHARGE DATE: COMBINED: SCORE: SCORE DATE: CLEANUP REQUIRED: WORK STATUS: DISCHARGE CLEANUP STATUS: INFO SOURCE: OTHER SOURCE: SITE MANAGER: MANAGER END DATE: TANK OFFICE:		Έ			
DISCHARGE DATE: COMBINED: SCORE: SCORE DATE: CLEANUP REQUIRED: WORK STATUS: DISCHARGE CLEANUP STATUS: INFO SOURCE: OTHER SOURCE: SITE MANAGER: MANAGER END DATE: FANK OFFICE:	11/19/2006 86 06/05/2007 R - CLEANUP REQUIRE INACTIVE VCCR - VERIFIED CON' D - DISCHARGE NOTIFI	FAMINATION, CLEANUP REG	QUIRED		
POLLUTANT: GALLONS DISCHARGED: DRINK WELLS AFFECTED: MONITORING WELLS: SOIL AFFECTED: S WATER AFFECTED:	B - UNLEADED GAS NO YES NO				
G WATER AFFECTED:	NO	-	Continued of	n nort nago	

Target Property:	STATE ROAD 40 ORMOND BEACH FL 32174		JOB: 01-11-0047-301	
		LUST		
SEARCH ID: 27	DIST/DIR: 0.00	ELEVATION:	16 MAP ID: 1	
NAME: 7-ELEVEN FOOD S' ADDRESS: 1980 W GRANADA ORMOND BEACH F VOLUSIA CONTACT: SOURCE: FL DEP	BLVD	REV: ID1: ID2: STATUS: PHONE:	7/6/11 649700500 9700500.00 FACILITY OPEN (386) 672-2859	
OTHER DESCRIPTION:				
UST INFORMATION				
TOTAL NUMBER OF TANKS:	3			
FACILITY TYPE: DEP CO:	A - RETAIL STATION N			
TANK INFORMATION				
TANK ID: TVI: INSTALLED:	1 TANK 01-MAY-1997	STATUS: DEP CO: STAT DATE:	OPEN N 01-MAY-1997	
TK STAT: CAPACITY(GAL): CONTENT: PLACE: TYPE:	U - IN SERVICE 10000 B - UNLEADED GAS UNDERGROUND A - RETAIL STATION			
TANK ID: TVI: INSTALLED:	2 TANK 01-MAY-1997	STATUS: DEP CO: STAT DATE:	OPEN N 01-MAY-1997	
TK STAT: CAPACITY(GAL): CONTENT: PLACE: TYPE:	U - IN SERVICE 10000 B - UNLEADED GAS UNDERGROUND A - RETAIL STATION			
TANK ID: TVI: INSTALLED:	3 TANK 01-MAY-1997	STATUS: DEP CO: STAT DATE:	OPEN N 01-MAY-1997	
TK STAT: CAPACITY(GAL): CONTENT: PLACE: TYPE:	U - IN SERVICE 10000 B - UNLEADED GAS UNDERGROUND A - RETAIL STATION			
1 1 1 1 1	A - BALL CHECK VALVE C - STEEL M - SPILL CONTAINMENT N - FLOW SHUT-OFF O - TIGHT FILL P - LEVEL GAUGES/ALAR R - DOUBLE WALL - TANI	MS		
	R DOUBLE WALL - TAN		Continued on next page -	

LUST								
SEARCH	ID: 27	DIST/DIR:	0.00	ELEVA	TION:	16	MAP ID:	1
NAME: ADDRESS: CONTACT:	7-ELEVEN FOOD 1980 W GRANAD ORMOND BEACH VOLUSIA	A BLVD			REV: ID1: ID2: STATUS: PHONE:	7/6/11 6497005 9700500 FACILII (386) 67	.00 TY OPEN	
SOURCE:	FL DEP				THOME.	(380) 07.	2-2037	
		C - STEEI M - SPILL N - FLOW O - TIGHT P - LEVEI R - DOUE A - BALL C - STEEI M - SPILL N - FLOW O - TIGHT	CONTAINMEN SHUT-OFF FILL GAUGES/ALA ELE WALL - TAI CHECK VALVI CONTAINMEN SHUT-OFF	IT BUCKET RMS NK JACKET E IT BUCKET				
			LE WALL - TA					
ANK ID:		K - DISPE M - DOUI N - APPR J - PRESS K - DISPE M - DOUI N - APPR J - PRESS K - DISPE M - DOUI	URIZED PIPINC SNSER LINERS BLE WALL - PIP OVED SYNTHE URIZED PIPINC SNSER LINERS BLE WALL - PIP OVED SYNTHE URIZED PIPINC SNSER LINERS BLE WALL - PIP	E JACKET TIC MATERIAL SYSTEM E JACKET TIC MATERIAL SYSTEM				
IONITORI	NG INFORMATIO	N						
<u>'ANK ID:</u>	L - AUTOMATI	H - MECH K - MONI L - AUTO F - MONI H - MECH K - MONI L - AUTO F - MONI H - MECH	TOR DBL WALI IANICAL LINE TOR DBL WAL MATIC TANK (TOR DBL WALI IANICAL LINE TOR DBL WALI MATIC TANK (FOR DBL WALI IANICAL LINE TOR DBL WALI	LEAK DETECTO L PIPE SPACE GAUGING - USTS L TANK SPACE LEAK DETECTO L PIPE SPACE GAUGING - USTS L TANK SPACE LEAK DETECTO	2			

Target Property:	STATE ROAD 40 ORMOND BEACH FL 32174	Ļ	JOB: 01-11-0047-301
		UST	
SEARCH ID: 14	DIST/DIR: 0.00	ELEVATION:	20 MAP ID: 1
NAME: 7-ELEVEN FOOD S' ADDRESS: 1950 W GRANADA ORMOND BEACH H VOLUSIA CONTACT: TROY DAVIDSON SOURCE:	BLVD	REV: ID1: ID2: STATUS: PHONE:	7/6/11 649700500 9700500.00 OPEN CATHY WISE
SITE INFORMATION			
TOTAL NUMBER OF TANKS:	3		
FACILITY TYPE: DEP CO:	A - RETAIL STATION N		
TANK INFORMATION			
TANK ID: TVI: INSTALLED:	1 TANK 01-MAY-1997	STATUS: DEP CO: STAT DATE:	OPEN N 01-MAY-1997
TK STAT: CAPACITY(GAL): CONTENT: PLACE: TYPE:	U - IN SERVICE 10000 B - UNLEADED GAS UNDERGROUND A - RETAIL STATION		
TANK ID: TVI: INSTALLED:	2 TANK 01-MAY-1997	STATUS: DEP CO: STAT DATE:	OPEN N 01-MAY-1997
TK STAT: CAPACITY(GAL): CONTENT: PLACE: TYPE:	U - IN SERVICE 10000 B - UNLEADED GAS UNDERGROUND A - RETAIL STATION		
TANK ID: TVI: INSTALLED:	3 TANK 01-MAY-1997	STATUS: DEP CO: STAT DATE:	OPEN N 01-MAY-1997
TK STAT: CAPACITY(GAL): CONTENT: PLACE: TYPE:	U - IN SERVICE 10000 B - UNLEADED GAS UNDERGROUND A - RETAIL STATION		
1 1 1 1 1 1 2	A - BALL CHECK VALVE C - STEEL M - SPILL CONTAINMEN N - FLOW SHUT-OFF O - TIGHT FILL P - LEVEL GAUGES/ALAI R - DOUBLE WALL - TAN A - BALL CHECK VALVE	T BUCKET RMS IK JACKET	
			Continued on next page -

				UST				
SEARCH	ID: 14	DIST/DIR:	0.00	ELEVA	TION:	20	MAP ID:	1
NAME: ADDRESS: CONTACT: SOURCE:	7-ELEVEN FOOD S 1950 W GRANADA ORMOND BEACH I VOLUSIA TROY DAVIDSON	BLVD			REV: ID1: ID2: STATUS: PHONE:	7/6/11 649700500 9700500.00 OPEN CATHY WISE		
2 2 2 2 2 3 3 3 3 3 3 3 3 3 3 3 3 3 3 3	DRMATION	N - FLOW O - TIGHT P - LEVEI R - DOUB A - BALL C - STEEI M - SPILL N - FLOW O - TIGHT P - LEVEI R - DOUB J - PRESS K - DISPE M - DOUH N - APPR(J - PRESS K - DISPE M - DOUH N - APPR(J - PRESS K - DISPE M - DOUH N - APPR(J - PRESS K - DISPE M - DOUH	CONTAINMH SHUT-OFF FILL GAUGES/AL LE WALL - T. CHECK VAL' CONTAINMH SHUT-OFF FILL GAUGES/AL LE WALL - T. URIZED PIPIN NSER LINERS SLE WALL - P OVED SYNTH URIZED PIPIN NSER LINERS SLE WALL - P OVED SYNTH URIZED PIPIN NSER LINERS SLE WALL - P	ANK JACKET VE ENT BUCKET ARMS ANK JACKET G SYSTEM S IPE JACKET IETIC MATERIAL G SYSTEM S IPE JACKET IETIC MATERIAL IG SYSTEM S				
MONITORIN	IG INFORMATION							
TANK ID: 1 1 1 2 2 2 3 3 3 3	L - AUTOMATIC	H - MECH K - MONI L - AUTO F - MONI H - MECH K - MONI L - AUTO F - MONI H - MECH	COR DBL WA ANICAL LINI FOR DBL WA MATIC TANK COR DBL WA ANICAL LINI FOR DBL WA COR DBL WA ANICAL LINI FOR DBL WA	LL TANK SPACE E LEAK DETECTOI LL PIPE SPACE GAUGING - USTS LL TANK SPACE E LEAK DETECTOI LL PIPE SPACE GAUGING - USTS LL TANK SPACE E LEAK DETECTOI LL PIPE SPACE	R			

Target Property:	STATE ROAD 40 ORMOND BEACH FL 3217		JOB: 01-11-0047-301
		SPILLS	
SEARCH ID: 11	DIST/DIR: 0.00	ELEVATION:	16 MAP ID: 1
NAME: 7-ELEVEN FOOD S ADDRESS: 1980 W GRANADA ORMOND BEACH VOLUSIA CONTACT: TROY DAVIDSON SOURCE:	ABLVD	REV: ID1: ID2: STATUS: PHONE:	7/6/11 649700500 9700500.00 OPEN CATHY WISE
SITE INFORMATION			
OPERATOR: NAME UPDATED: ADDR UPDATED: BAD ADDR INDICATOR: CLEAN UP STATUS: CLEANUP STATUS DATE: RANK:	KATHI EWELL 04/23/2008 10/14/2010 N SRCR - SRCR COMPLET 02/25/2008	Έ	
CLEAN UP STATUS: CLEANUP STATUS DATE: RANK:	VCCR - VERIFIED CON 06/08/2010	TAMINATION, CLEANUP REQ	UIRED
RP ID: RP ROLE: RP BEGIN: NAME:	20385 ACCOUNT OWNER 04/08/1997 7-ELEVEN INC PO BOX 711 ATTN: FL DALLAS TX 75221 711	REGION COMPLIANCE MGR	
PHONE:	(407)446-4291		
DISCHARGE INFORMATION			
DISCHARGE DATE: COMBINED: SCORE DATE: DRINK WELLS AFFECTED: SOIL AFFECTED: G WATER AFFECTED:	10/23/2006 06/05/2007 Y N	POLLUTANT: SCORE: GAL DISCHARGED: MONITORING WELLS: S WATER AFFECTED: CLEANUP ELIG:	B - UNLEADED GAS 86 N N I - INELIGIBLE
CLEANUP REQUIRED: WORK STATUS: INFO SOURCE: OTHER SOURCE: SITE MANAGER: MANAGER END DATE: TANK OFFICE:	R - CLEANUP REQUIRE COMPLETED D - DISCHARGE NOTIFI SQUIRES_HJ 02/25/2008 PCLP64 - VOLUSIA CNT		
CLEANUP REQUIRED: WORK STATUS: INFO SOURCE: OTHER SOURCE: SITE MANAGER: MANAGER END DATE: TANK OFFICE:	R - CLEANUP REQUIRE INACTIVE D - DISCHARGE NOTIFI		
<u>SA</u>			
		- (Continued on next page -

Target Property:	STATE ROAD 40 ORMOND BEACH FL 32174	J	OB: 01-	11-0047-301
		SPILLS		
SEARCH ID: 11	DIST/DIR: 0.00	ELEVATION:	16	MAP ID: 1
NAME: 7-ELEVEN FOOD S ADDRESS: 1980 W GRANADA ORMOND BEACH VOLUSIA CONTACT: TROY DAVIDSON SOURCE:	BLVD	REV: ID1: ID2: STATUS: PHONE:	7/6/11 649700500 9700500.00 OPEN CATHY WIS	Е
ID NUMBER: COMPLETION DATE: ACTUAL COST:	80242	CLEANUP RESP: PAYMENT DATE:	-	
<u>RAP</u> TASK ID NUMBER: LAST ORDER APPROVED: PAYMENT DATE: <u>RA</u>		CLEANUP RESP: ACTUAL COMPLETION: ACTUAL COST:	-	
TASK ID NUMBER: ACTUAL COST: F ELIGIBILITY TYPE:	82410	CLEANUP RESP: YEARS TO COMP:	RP - RESP 0	ONSIBLE PARTY
<u>SR</u>				
ID NUMBER: ORAL DATE:		CLEANUP RESP: WRITTEN DATE:	-	
FREE PROD REMOVAL: TONNAGE REMOVED: OTHER TREATMENT: COMPLETION DATE: ACTUAL COST: SR ALTERNATE PROCEDURE SR ALTERNATE PROCEDURE SR ALTERNATE PROCEDURE SR ALTERNATE PROCEDURE	STATUS: STATUS DATE:	SOIL REMOVAL: TREATMENT: PAYMENT DATE:		
<u>SRC</u>				
ACTION TYPE: REVIEW DATE: COMP STATUS DATE: COMPLETION STATUS: COMM <u>SRC</u>	-	SUBMIT DATE: ISSUE DATE:		
ACTION TYPE: REVIEW DATE: COM	SRCR - SITE REHABILITA 02-25-2008	TION COMPLETION REPORT ISSUE DATE:	SUBMIT I 03-13-2008	

I al get I toperty t	STATE ROAD 40 DRMOND BEACH FL 32174		JOB:	01-11-0047-301	
		LUST			
SEARCH ID: 31	DIST/DIR: 0.01 SE	ELEVATION:	24	MAP ID:	2
NAME: SHELL-FIRST COAST ADDRESS: 1546 W GRANADA BI ORMOND BEACH FL VOLUSIA CONTACT: SOURCE: FL DEP	LVD	REV: ID1: ID2: STATUS: PHONE:		7248	
SITE INFORMATION					
OPERATOR: NAME UPDATED: ADDR UPDATED: BAD ADDR INDICATOR: RP ID: RP ROLE:	ROBIN RYAN-HENSON 06/08/2010 06/08/2010 N 45875 ACCOUNT OWNER				
RP BEGIN: NAME: PHONE:	05/13/1999 FIRST COAST ENERGY LLP 7014 A C SKINNER PKY 290 JACKSONVILLE FL (904)596-3271	ATTN: ROBIN RYAN-H	ENSON		
	(301)370 3211				
DISCHARGE INFORMATION					
DISCHARGE DATE: COMBINED:	07/02/1992				
SCORE:	73				
SCORE DATE: CLEANUP REQUIRED:	11/05/2009 N - NO CLEANUP REQUIREI)			
WORK STATUS:	COMPLETED	, ,			
DISCHARGE CLEANUP STATUS:		UIRED			
INFO SOURCE:	C - CLOSURE REPORT				
OTHER SOURCE:					
SITE MANAGER: MANAGER END DATE:	MATRAI_G 03/18/2010				
TANK OFFICE:	PCLP64 - VOLUSIA CNTY EN	VIRONMENTAL MGMT			
DISCHARGE DATE:	09/09/1991				
COMBINED: SCORE:	73				
SCORE DATE:	11/05/2009				
CLEANUP REQUIRED:	R - CLEANUP REQUIRED				
WORK STATUS: DISCUARCE CLEANUR STATUS.	INACTIVE DA DA ONCODIC				
DISCHARGE CLEANUP STATUS: INFO SOURCE: OTHER SOURCE:	RA - RA ONGOING D - DISCHARGE NOTIFICAT	ON			
SITE MANAGER: MANAGER END DATE:	MATRAI_G				
TANK OFFICE:	PCLP64 - VOLUSIA CNTY EN	VIRONMENTAL MGMT			
POLLUTANT: GALLONS DISCHARGED: DRINK WELLS AFFECTED: MONITORING WELLS: SOIL AFFECTED: S WATER AFFECTED:	Z - OTHER NON REGULATE	D			
G WATER AFFECTED:	NONE ON EU E				
OTHER DESCRIPTION:	NONE ON FILE		a .•	. .	
		- (ontinue	ed on next page -	

Target Property:	STATE ROAD 40 ORMOND BEACH FL 32174		JOB: 01-11-004	/-301
		LUST		
SEARCH ID: 31	DIST/DIR: 0.01 SE	ELEVATION:	24 M A	AP ID: 2
NAME: SHELL-FIRST COA ADDRESS: 1546 W GRANADA ORMOND BEACH I VOLUSIA CONTACT: SOURCE: FL DEP		REV: ID1: ID2: STATUS: PHONE:	7/6/11 648517248 8517248.00 FACILITY CLOSED (904) 596-3200	
POLLUTANT:	B - UNLEADED GAS			
GALLONS DISCHARGED:	b enellible ens			
DRINK WELLS AFFECTED:	0			
MONITORING WELLS:	NO			
SOIL AFFECTED:	YES			
S WATER AFFECTED: G WATER AFFECTED:	NO NO			
OTHER DESCRIPTION:	NO			
APPLICATION RECD:	6/12/1996			
ELIGIBILITY STATUS:	E			
ELIGIBILITY DATE:	12/13/1996			
LETTER OF INTENT:	11/22/1996			
ELIG LETTER SENT:	12/13/1996			
REDETERMINED: INSPECTION DATE:	N 03/01/1991			
DEDUCTIBLE AMOUNT:	10500			
DED PAID TO DATE:	10500			
CO PAY AMOUNT:	0			
CO-PAID PAID TO DATE:	0			
CAP AMOUNT:	1200000			
UST INFORMATION				
TOTAL NUMBER OF TANKS:	16			
FACILITY TYPE: DEP CO:	A - RETAIL STATION N			
TANK INFORMATION				
TANK ID:	1A	STATUS:	CLOSED	
TVI: INSTALLED:	TANK 01-FEB-1967	DEP CO: STAT DATE:	N 31-MAR-1988	
TK STAT:	B - REMOVED			
CAPACITY(GAL):	4000			
CONTENT:	A - LEADED GAS			
PLACE:	UNDERGROUND			
ГҮРЕ:	A - RETAIL STATION			
PANIZ ID.	10	<u>ምፑ ል ጥር ነዋ-</u>	CLOSED	
TANK ID: TVI:	1B TANK	STATUS: DEP CO:	CLOSED N	
IVI: INSTALLED:	01-FEB-1967	STAT DATE:	31-MAR-1988	
тк стат.				
TK STAT: CAPACITY(GAL):	B - REMOVED 4000			
	A - LEADED GAS			
UUNIENI:				
CONTENT: PLACE:	UNDERGROUND			

Target Property:	STATE ROAD 40 ORMOND BEACH FL 32174	4	JOB: 01-11-0047-301
		LUST	
SEARCH ID: 31	DIST/DIR: 0.01 SE	ELEVATION:	24 MAP ID: 2
NAME: SHELL-FIRST CO ADDRESS: 1546 W GRANAD ORMOND BEACH VOLUSIA CONTACT: SOURCE: FL DEP		REV: ID1: ID2: STATUS: PHONE:	7/6/11 648517248 8517248.00 FACILITY CLOSED (904) 596-3200
ТУРЕ:	A - RETAIL STATION		
TANK ID: TVI: INSTALLED: TK STAT: CAPACITY(GAL): CONTENT: PLACE: TYPE:	1R1 TANK 01-MAR-1988 B - REMOVED 10000 B - UNLEADED GAS UNDERGROUND A - RETAIL STATION	STATUS: DEP CO: STAT DATE:	CLOSED N 01-JUN-2010
TANK ID: TVI: INSTALLED: TK STAT: CAPACITY(GAL): CONTENT: PLACE: TYPE:	2A TANK 01-FEB-1967 B - REMOVED 4000 B - UNLEADED GAS UNDERGROUND A - RETAIL STATION	STATUS: DEP CO: STAT DATE:	CLOSED N 31-MAR-1988
TANK ID: TVI: INSTALLED: TK STAT: CAPACITY(GAL): CONTENT:	2B TANK 01-FEB-1967 B - REMOVED 4000 B - UNLEADED GAS	STATUS: DEP CO: STAT DATE:	CLOSED N 31-MAR-1988
PLACE: TYPE: TANK ID: TVI: INSTALLED: TK STAT: CAPACITY(GAL): CONTENT: PLACE: TYPE:	UNDERGROUND A - RETAIL STATION 2R1 TANK 01-MAR-1988 B - REMOVED 10000 B - UNLEADED GAS UNDERGROUND A - RETAIL STATION	STATUS: DEP CO: STAT DATE:	CLOSED N 01-JUN-2010
TANK ID: TVI: INSTALLED: TK STAT:	3A TANK 01-APR-1967 B. REMOVED	STATUS: DEP CO: STAT DATE:	CLOSED N 31-MAR-1988
TK STAT: CAPACITY(GAL):	B - REMOVED 3000	- (Continued on next page -

Target Property:	STATE ROAD 40 ORMOND BEACH FL 32174		JOB: 01-11-0047-301	
		LUST		
SEARCH ID: 31	DIST/DIR: 0.01 SE	ELEVATION:	24 MAP ID: 2	
NAME: SHELL-FIRST COA ADDRESS: 1546 W GRANADA ORMOND BEACH VOLUSIA CONTACT: SOURCE: FL DEP		REV: ID1: ID2: STATUS: PHONE:	7/6/11 648517248 8517248.00 FACILITY CLOSED (904) 596-3200	
CONTENT: PLACE: TYPE:	B - UNLEADED GAS UNDERGROUND A - RETAIL STATION			
TANK ID: TVI: INSTALLED:	3B TANK 01-APR-1967	STATUS: DEP CO: STAT DATE:	CLOSED N 31-MAR-1988	
TK STAT: CAPACITY(GAL): CONTENT: PLACE: TYPE:	B - REMOVED 3000 B - UNLEADED GAS UNDERGROUND A - RETAIL STATION			
TANK ID: TVI: INSTALLED:	3R1 TANK 01-MAR-1988	STATUS: DEP CO: STAT DATE:	CLOSED N 01-JUN-2010	
TK STAT: CAPACITY(GAL): CONTENT: PLACE: TYPE:	B - REMOVED 10000 B - UNLEADED GAS UNDERGROUND A - RETAIL STATION			
TANK ID: TVI: INSTALLED:	4A TANK 01-NOV-1968	STATUS: DEP CO: STAT DATE:	CLOSED N 31-MAR-1988	
TK STAT: CAPACITY(GAL): CONTENT: PLACE: TYPE:	B - REMOVED 4000 D - VEHICULAR DIESEL UNDERGROUND A - RETAIL STATION			
TANK ID: TVI: INSTALLED:	4B TANK 01-DEC-1983	STATUS: DEP CO: STAT DATE:	CLOSED N 31-MAR-1988	
TK STAT: CAPACITY(GAL): CONTENT: PLACE: TYPE:	B - REMOVED 10000 D - VEHICULAR DIESEL UNDERGROUND A - RETAIL STATION			
TANK ID: TVI: INSTALLED:	4R1 TANK 01-MAR-1988	STATUS: DEP CO: STAT DATE:	CLOSED N 01-JUN-2010	
		-	Continued on next page -	

		LUST		
SEARCH ID: 31	DIST/DIR: 0.01 SE	ELEVATION:	24 MAP ID:	2
NAME: SHELL-FIRST COA ADDRESS: 1546 W GRANADA ORMOND BEACH VOLUSIA CONTACT: SOURCE: FL DEP		REV: ID1: ID2: STATUS: PHONE:	7/6/11 648517248 8517248.00 FACILITY CLOSED (904) 596-3200	
IK STAT: CAPACITY(GAL): CONTENT: PLACE: IYPE:	B - REMOVED 10000 B - UNLEADED GAS UNDERGROUND A - RETAIL STATION			
TANK ID: TVI: INSTALLED: TK STAT: CAPACITY(GAL): CONTENT: PLACE: TYPE:	5 TANK 01-JUL-1967 B - REMOVED 550 K - KEROSENE UNDERGROUND A - RETAIL STATION	STATUS: DEP CO: STAT DATE:	CLOSED N 31-MAR-1988	
TANK ID: TVI: INSTALLED: TK STAT: CAPACITY(GAL): CONTENT: PLACE: TYPE:	5R1 TANK 01-MAR-1988 B - REMOVED 1000 L - WASTE OIL UNDERGROUND A - RETAIL STATION	STATUS: DEP CO: STAT DATE:	CLOSED N 30-NOV-1991	
TANK ID: TVI: INSTALLED: TK STAT: CAPACITY(GAL): CONTENT: PLACE: TYPE:	6 TANK 01-FEB-1967 B - REMOVED 550 L - WASTE OIL UNDERGROUND A - RETAIL STATION	STATUS: DEP CO: STAT DATE:	CLOSED N 31-MAR-1988	
TANK ID: TVI: INSTALLED: TK STAT: CAPACITY(GAL): CONTENT: PLACE: TYPE:	6R1 TANK 01-MAR-1988 B - REMOVED 1000 K - KEROSENE UNDERGROUND A - RETAIL STATION	STATUS: DEP CO: STAT DATE:	CLOSED N 30-NOV-1991	

Target Property:	STATE ROAD 40 ORMOND BEACH FL 32174		JOB: 01-11-0047-301	
		UST		
SEARCH ID: 17	DIST/DIR: 0.01 SE	ELEVATION:	24 MAP ID:	2
NAME: SHELL-FIRST COA ADDRESS: 1546 W GRANADA ORMOND BEACH H VOLUSIA CONTACT: ROBIN RYAN-HENS SOURCE:	FL 32174	REV: ID1: ID2: STATUS: PHONE:	7/6/11 648517248 8517248.00 CLOSED EMERG: 904-860-5363	
SITE INFORMATION				
TOTAL NUMBER OF TANKS:	16			
FACILITY TYPE: DEP CO:	A - RETAIL STATION N			
TANK INFORMATION				
TANK ID: TVI: INSTALLED:	1A TANK 01-FEB-1967	STATUS: DEP CO: STAT DATE:	CLOSED N 31-MAR-1988	
TK STAT: CAPACITY(GAL): CONTENT: PLACE: TYPE:	B - REMOVED 4000 A - LEADED GAS UNDERGROUND A - RETAIL STATION			
TANK ID: TVI: INSTALLED:	1B TANK 01-FEB-1967	STATUS: DEP CO: STAT DATE:	CLOSED N 31-MAR-1988	
TK STAT: CAPACITY(GAL): CONTENT: PLACE: TYPE:	B - REMOVED 4000 A - LEADED GAS UNDERGROUND A - RETAIL STATION			
TANK ID: TVI: INSTALLED:	1R1 TANK 01-MAR-1988	STATUS: DEP CO: STAT DATE:	CLOSED N 01-JUN-2010	
TK STAT: CAPACITY(GAL): CONTENT: PLACE: TYPE:	B - REMOVED 10000 B - UNLEADED GAS UNDERGROUND A - RETAIL STATION			
TANK ID: TVI: INSTALLED:	2A TANK 01-FEB-1967	STATUS: DEP CO: STAT DATE:	CLOSED N 31-MAR-1988	
TK STAT: CAPACITY(GAL): CONTENT: DI ACE.	B - REMOVED 4000 B - UNLEADED GAS			
PLACE:	UNDERGROUND	- 1	Continued on next page -	

Target Property:	STATE ROAD 40 ORMOND BEACH FL 32174		JOB: 01-11-0047-301
		UST	
SEARCH ID: 17	DIST/DIR: 0.01 SE	ELEVATION:	24 MAP ID: 2
NAME: SHELL-FIRST CO. ADDRESS: 1546 W GRANADA ORMOND BEACH VOLUSIA CONTACT: ROBIN RYAN-HEI SOURCE:	I FL 32174	REV: ID1: ID2: STATUS: PHONE:	7/6/11 648517248 8517248.00 CLOSED EMERG: 904-860-5363
ТҮРЕ:	A - RETAIL STATION		
TANK ID: TVI: INSTALLED: TK STAT: CAPACITY(GAL): CONTENT: PLACE: TYPE:	2B TANK 01-FEB-1967 B - REMOVED 4000 B - UNLEADED GAS UNDERGROUND A - RETAIL STATION	STATUS: DEP CO: STAT DATE:	CLOSED N 31-MAR-1988
TANK ID: TVI: INSTALLED: TK STAT: CAPACITY(GAL): CONTENT: PLACE: TYPE:	2R1 TANK 01-MAR-1988 B - REMOVED 10000 B - UNLEADED GAS UNDERGROUND A - RETAIL STATION	STATUS: DEP CO: STAT DATE:	CLOSED N 01-JUN-2010
TANK ID: TVI: INSTALLED: TK STAT: CAPACITY(GAL): CONTENT: PLACE:	3A TANK 01-APR-1967 B - REMOVED 3000 B - UNLEADED GAS UNDERGROUND	STATUS: DEP CO: STAT DATE:	CLOSED N 31-MAR-1988
TYPE: TANK ID: TVI: INSTALLED: TK STAT: CAPACITY(GAL): CONTENT: PLACE: TYPE:	A - RETAIL STATION 3B TANK 01-APR-1967 B - REMOVED 3000 B - UNLEADED GAS UNDERGROUND A - RETAIL STATION	STATUS: DEP CO: STAT DATE:	CLOSED N 31-MAR-1988
TANK ID: TVI: INSTALLED: TK STAT:	3R1 TANK 01-MAR-1988 B - REMOVED	STATUS: DEP CO: STAT DATE:	CLOSED N 01-JUN-2010
CAPACITY(GAL):	10000		Continued on next page -

Target Property:	STATE ROAD 40 ORMOND BEACH FL 32174		JOB: 01-11-0047-301
		UST	
SEARCH ID: 17	DIST/DIR: 0.01 SE	ELEVATION:	24 MAP ID: 2
NAME: SHELL-FIRST COA ADDRESS: 1546 W GRANADA ORMOND BEACH VOLUSIA CONTACT: ROBIN RYAN-HEN SOURCE:	FL 32174	REV: ID1: ID2: STATUS: PHONE:	7/6/11 648517248 8517248.00 CLOSED EMERG: 904-860-5363
CONTENT: PLACE: TYPE:	B - UNLEADED GAS UNDERGROUND A - RETAIL STATION		
TANK ID: TVI: INSTALLED:	4A TANK 01-NOV-1968	STATUS: DEP CO: STAT DATE:	CLOSED N 31-MAR-1988
TK STAT: CAPACITY(GAL): CONTENT: PLACE: TYPE:	B - REMOVED 4000 D - VEHICULAR DIESEL UNDERGROUND A - RETAIL STATION		
TANK ID: TVI: INSTALLED:	4B TANK 01-DEC-1983	STATUS: DEP CO: STAT DATE:	CLOSED N 31-MAR-1988
TK STAT: CAPACITY(GAL): CONTENT: PLACE: TYPE:	B - REMOVED 10000 D - VEHICULAR DIESEL UNDERGROUND A - RETAIL STATION		
TANK ID: TVI: INSTALLED:	4R1 TANK 01-MAR-1988	STATUS: DEP CO: STAT DATE:	CLOSED N 01-JUN-2010
TK STAT: CAPACITY(GAL): CONTENT: PLACE: TYPE:	B - REMOVED 10000 B - UNLEADED GAS UNDERGROUND A - RETAIL STATION		
TANK ID: TVI: INSTALLED:	5 TANK 01-JUL-1967	STATUS: DEP CO: STAT DATE:	CLOSED N 31-MAR-1988
TK STAT: CAPACITY(GAL): CONTENT: PLACE: TYPE:	B - REMOVED 550 K - KEROSENE UNDERGROUND A - RETAIL STATION		
TANK ID: TVI: INSTALLED:	5R1 TANK 01-MAR-1988	STATUS: DEP CO: STAT DATE:	CLOSED N 30-NOV-1991
			Continued on next page -

SEARCH ID: 17 DIST/DIR: 0.01 SE ELEVATION: 24 MAP ID: 2 NAME: SHELL-FIRST COAST ENERGY 1099/2517 REV: 7/6/11 ADDRESS: 1546 W GRANADA BLVD ORMOND BEACH FL.32174 IDI: 648517248 ORMOND BEACH FL.32174 STATUS: CLOSED CONTACT: ROBIN RYAN-HENSON PHONE: EMERG: 904-860-5363 CONTACT: ROBIN RYAN-HENSON PHONE: EMERG: 904-860-5363 CONTEXT: L -WASTE OIL PHONE: EMERG: 904-860-5363 CONTEXT: L WASTE OIL PHONE: EMERG: 904-860-5363 CONTEXT: L WASTE OIL PHONE: EMERG: 904-860-5363 TYPE: A - RETAIL STATION STATUS: CLOSED TANK ID: 6 STATUS: CLOSED TVI: TANK DEP CO: N INSTALLED: 01-MER 1988 STAT DATE: 31-MAR-1988 TK STATI: B - REMOVED STAT DATE: 30-NOV-1991 TYPE: A - RETAIL STATION STAT DATE: 30-NOV-1991 TK STATI: B - REMOVED			UST			
ADDRESS: 1546 WGRANADA BLVD ORMOND BEACH FL 32174 VOLUSIA VOLUSIA VOLUSIA VOLUSIA VOLUSIA STATUS: CLOSED PHONE: EMERG: 904-860-5363 VOLOSED PHONE: EMERG: 904-860-5363 VOLOSED PHONE: EMERG: 904-860-5363 VOLOSED VOLO	SEARCH ID: 17	DIST/DIR: 0.01 SE	ELEVATION:	24	MAP ID:	2
CAPACITY(GAL): 1000 CONTENT: L - WASTE OIL PLACE: UNDERGROUND A - RETAIL STATION TAPE: A - RETAIL STATION TANK ID: 6 STATUS: CLOSED TVI: TANK DEP CO: N INSTALLED: 01-FEB-1967 STAT DATE: 31-MAR-1988 TK STAT: B - REMOVED CAPACITY(GAL): 550 CONTENT: L - WASTE OIL PLACE: UNDERGROUND TYPE: A - RETAIL STATION TANK D: 6R1 STATUS: CLOSED TVI: TANK DEP CO: N INSTALLED: 01-MAR-1988 STAT DATE: 30-NOV-1991 TK STAT: B - REMOVED CAPACITY(GAL): 01-MAR-1988 STAT DATE: 30-NOV-1991 TK STAT: B - REMOVED CAPACITY(GAL): 1000 CONTENT: L - WASTE OIL PLACE: UNDERGROUND	ADDRESS: 1546 W GRANADA ORMOND BEACH VOLUSIA CONTACT: ROBIN RYAN-HEM	A BLVD FL 32174	ID1: ID2: STATUS:	648517248 8517248.00 CLOSED	360-5363	
TVI: INSTALLED:TANK 01-FEB-1967DEP CO: STAT DATE:NTK STAT: CAPACITY(GAL):B - REMOVED 550S1-MAR-1988TV: PLACE: TYPE:L - WASTE OIL UNDERGROUND A - RETAIL STATIONSTATUS: DEP CO: NCLOSED NTANK ID: TVI: INSTALLED:6R1 TANK 01-MAR-1988STAT DATE:S0-NOV-1991TK STAT: CAPACITY(GAL): OO CONTENT: HACE: UNDERGROUNDB - REMOVED STAT DATE:S0-NOV-1991	CAPACITY(GAL): CONTENT: PLACE:	1000 L - WASTE OIL UNDERGROUND				
CAPACITY(GAL):550CONTENT:L - WASTE OILPLACE:UNDERGROUNDTYPE:A - RETAIL STATIONTANK ID:6R1STATUS:CLOSEDTVI:TANKDEP CO:NINSTALLED:01-MAR-1988B - REMOVEDCAPACITY(GAL):1000CONTENT:K - KEROSENEPLACE:UNDERGROUND	TVI:	TANK	DEP CO:	Ν	8	
TVI:TANKDEP CO:NINSTALLED:01-MAR-1988STAT DATE:30-NOV-1991TK STAT:B - REMOVEDCAPACITY(GAL):1000CONTENT:K - KEROSENEPLACE:UNDERGROUND	CAPACITY(GAL): CONTENT: PLACE:	550 L - WASTE OIL UNDERGROUND				
CAPACITY(GAL): 1000 CONTENT: K - KEROSENE PLACE: UNDERGROUND	TVI:	TANK	DEP CO:	Ν	1	
	CAPACITY(GAL): CONTENT: PLACE:	1000 K - KEROSENE UNDERGROUND				

Target Property:	STATE ROAD 40 ORMOND BEACH FL 321'		JOB: 01-11-0047-301	
		SPILLS		
SEARCH ID: 12	DIST/DIR: 0.01 SE	ELEVATION:	24 MAP ID:	2
NAME: SHELL-FIRST COA ADDRESS: 1546 W GRANADA ORMOND BEACH VOLUSIA CONTACT: ROBIN RYAN-HEN SOURCE:	FL 32174	REV: ID1: ID2: STATUS: PHONE:	7/6/11 648517248 8517248.00 CLOSED EMERG: 904-860-5363	
<u>SITE INFORMATION</u>				
OPERATOR: NAME UPDATED: ADDR UPDATED: BAD ADDR INDICATOR: CLEAN UP STATUS: CLEANUP STATUS DATE: RANK:	ROBIN RYAN-HENSON 06/08/2010 06/08/2010 N RA - RA ONGOING 02/07/2002 1275			
CLEAN UP STATUS: CLEANUP STATUS DATE: RANK:	NREQ - CLEANUP NOT 08/31/2009 1275	REQUIRED		
RP ID: RP ROLE: RP BEGIN: NAME: PHONE:	45875 ACCOUNT OWNER 05/13/1999 FIRST COAST ENERGY 7014 A C SKINNER PKY JACKSONVILLE FL (904)596-3271	LLP 290 ATTN: ROBIN RYAN-HE	ENSON	
DISCHARGE INFORMATION				
DISCHARGE DATE: COMBINED: SCORE DATE: DRINK WELLS AFFECTED: SOIL AFFECTED: G WATER AFFECTED:	09/09/1991 11/05/2009 0 Y N	POLLUTANT: SCORE: GAL DISCHARGED: MONITORING WELLS: S WATER AFFECTED: CLEANUP ELIG:	B - UNLEADED GAS 73 N N E - ELIGIBLE	
DISCHARGE DATE: COMBINED: SCORE DATE: DRINK WELLS AFFECTED: SOIL AFFECTED: G WATER AFFECTED:	07/02/1992 11/05/2009	POLLUTANT: SCORE: GAL DISCHARGED: MONITORING WELLS: S WATER AFFECTED: CLEANUP ELIG:	Z - OTHER NON REGULATED 73 I - INELIGIBLE	
CLEANUP REQUIRED: WORK STATUS: INFO SOURCE: OTHER SOURCE: SITE MANAGER: MANAGER END DATE: TANK OFFICE:	N - NO CLEANUP REQU COMPLETED C - CLOSURE REPORT MATRAL_G 03/18/2010 PCLP64 - VOLUSIA CNT	JIRED FY ENVIRONMENTAL MGMT		
CLEANUP REQUIRED: WORK STATUS: INFO SOURCE: OTHER SOURCE:	R - CLEANUP REQUIRE INACTIVE D - DISCHARGE NOTIF			
		- 0	Continued on next page -	

Target Property:	STATE ROAD 40 ORMOND BEACH FL 321	JOB:	01-11-0047-301
		SPILLS	
SEARCH ID: 12	DIST/DIR: 0.01 SE	ELEVATION: 24	MAP ID: 2
NAME: SHELL-FIRST COA ADDRESS: 1546 W GRANADA ORMOND BEACH VOLUSIA CONTACT: ROBIN RYAN-HEN SOURCE:	FL 32174	ID2: 85177 STATUS: CLO	17248 248.00
SITE MANAGER: MANAGER END DATE: TANK OFFICE:	MATRAI_G PCLP64 - VOLUSIA CN	Y ENVIRONMENTAL MGMT	
RAP			
TASK ID NUMBER: LAST ORDER APPROVED: PAYMENT DATE:		CLEANUP RESP: - ACTUAL COMPLETION: ACTUAL COST:	
RAP			
TASK ID NUMBER: LAST ORDER APPROVED: PAYMENT DATE <u>RA</u>	23484 10/6/1995		- RESPONSIBLE PARTY 06-1995
TASK ID NUMBER: ACTUAL COST: F ELIGIBILITY TYPE:	-	CLEANUP RESP: - YEARS TO COMP:	
<u>RA</u>			
TASK ID NUMBER: ACTUAL COST: F ELIGIBILITY TYPE:	64430 -	CLEANUP RESP: - YEARS TO COMP:	
<u>SA</u>			
ID NUMBER: COMPLETION DATE: ACTUAL COST:	65589	CLEANUP RESP: - PAYMENT DATE:	
<u>SA</u>			
ID NUMBER: COMPLETION DATE: ACTUAL COST:	23483 10-13-1994	CLEANUP RESP: RP PAYMENT DATE:	- RESPONSIBLE PARTY
<u>SR</u>			
ID NUMBER: ORAL DATE:		CLEANUP RESP: - WRITTEN DATE:	
FREE PROD REMOVAL: TONNAGE REMOVED: OTHER TREATMENT:		SOIL REMOVAL: TREATMENT:	
COMPLETION DATE: ACTUAL COST: SR ALTERNATE PROCEDURE SR ALTERNATE PROCEDURE SR ALTERNATE PROCEDURE SR ALTERNATE PROCEDURE	STATUS: STATUS DATE:	PAYMENT DATE:	
		- Continu	ed on next page -

Target Property:STATE ROAD 40ORMOND BEACH FL 32174	J	JOB: 01	-11-0047-301	
	SPILLS			
SEARCH ID: 12 DIST/DIR: 0.01 SE	ELEVATION:	24	MAP ID:	2
NAME: SHELL-FIRST COAST ENERGY 1099/2517 ADDRESS: 1546 W GRANADA BLVD ORMOND BEACH FL 32174 VOLUSIA CONTACT: ROBIN RYAN-HENSON SOURCE:	REV: ID1: ID2: STATUS: PHONE:	7/6/11 648517248 8517248.00 CLOSED EMERG: 9		
SR ID NUMBER: ORAL DATE: FREE PROD REMOVAL: TONNAGE REMOVED: OTHER TREATMENT: COMPLETION DATE: ACTUAL COST: SR ALTERNATE PROCEDURE RECEIVED DATE: SR ALTERNATE PROCEDURE STATUS: SR ALTERNATE PROCEDURE STATUS SR ALTERNATE PROCEDURE STATUS SR ALTERNATE PROCEDURE STATUS DATE: SD ALTERNATE PROCEDURE COMMENT:	CLEANUP RESP: WRITTEN DATE: SOIL REMOVAL: TREATMENT: PAYMENT DATE:	-		
SR ALTERNATE PROCEDURE COMMENT: <u>SRC</u>				
ACTION TYPE: - REVIEW DATE: COMP STATUS DATE: COMPLETION STATUS: - COMM	SUBMIT DATE: ISSUE DATE:			

Target Property:STATE ROAD 40ORMOND BEACH FL	32174	JOB:	01-11-0047-301	
	RCRANLR			
SEARCH ID: 7 DIST/DIR: 0.01 SE	ELEVATION:	24	MAP ID:	2
NAME:BP OIL CO 24475ADDRESS:1546 W GRANADA BLVD ORMOND BEACH FL 32174 VOLUSIACONTACT:EPA	REV: ID1: ID2: STATUS: PHONE:	7/11/1 FLD9 NLR	1 84215780	
<u>SITE INFORMATION</u>				
CONTACT INFORMATION: FRANK BARCO PO BOX 2179 MOUNT PLEASAN	Г SC 29465-2179			
PHONE: 8038492190				
UNIVERSE INFORMATION:				
SUBJECT TO CORRECTIVE ACTION (SUBJCA)				
SUBJCA: SUBJCA TSD 3004: SUBJCA NON TSD: SIGNIFICANT NON-COMPLIANCE(SNC): BEGINNING OF THE YEAR SNC: PERMIT WORKLOAD: CLOSURE WORKLOAD: POST CLOSURE WORKLOAD: PERMITTING /CLOSURE/POST-CLOSURE PROGRESS: CORRECTIVE ACTION WORKLOAD: GENERATOR STATUS: INSTITUTIONAL CONTROL: HUMAN EXPOSURE:	N - NO N - NO N - NO N - NO N - NO N N			
HUMAN EXPOSURE: GW CONTROLS: LAND TYPE:	Р			
NAIC INFORMATION				
562998 - ALL OTHER MISCELLANEOUS WASTE MANAGEM	ENT SERVICES			
ENFORCEMENT INFORMATION:				
VIOLATION INFORMATION:				
HAZARDOUS WASTE INFORMATION: D001 - Ignitable waste D018 - Benzene				

SEARCH ID: 2 DISTOIR: 0.01 SE ELEVATION: 24 MAP ID: 2 AMME: BPOLICO: 1.95 and 3R.40 ORMOND BLACK IL 29465 BRI: 2000 ORMOND BLACK IL 29465 BRI: 2000 ORMOND BLACK IL 29465 BRI: 2000 OTH CF: FA BRI: 2000 STEINS: SOURCE: FA BRI: 2000 SOURCE: SOURCE: FA BRI: 2000 SOURCE: SOURCE: SOURCE: SOURCE: SOURCE: SOURCE: SOURCE: SOURCE: SOURCE: SOURC	Target Property:	STATE ROAD 40 ORMOND BEACH FL 32174		JOB:	01-11-0047-301	
NAME: BP OIL CO 24475 REV: 2/16/10 ADDRESS: 1-95 and SR 40 ID1: FLD984215780 ORMOND BEACH FL 29465 ID2: STATUS: SGN VOLUSIA STATUS: SGN SGN CONTACT: PHONE: STATUS: SGN SITE INFORMATION FRANK BARCO PO BOX 2179 MOUNT PLEASANT SC 294650 PHONE: 8038492190 UNIVERSE INFORMATION: 8038492190 UNIVERSE INFORMATION: ENFORCEMENT INFORMATION: ENFORCEMENT INFORMATION:]	RCRAGN			
ADDRESS: L95 and SR 40 ORMOND BEACH FL 29465 VOLUSIA CONTACT: SOURCE: EPA SITE INFORMATION CONTACT INFORMATION: FRANK BARCO PO BOX 2179 MOUNT PLEASANT SC 294650 PHONE: 8038492190 UNIVERSE INFORMATION: NAIC INFORMATION:	SEARCH ID: 2	DIST/DIR: 0.01 SE	ELEVATION:	24	MAP ID:	2
CONTACT INFORMATION: FRANK BARCO PO BOX 2179 MOUNT PLEASANT SC 294650 PHONE: 8038492190 UNIVERSE INFORMATION:	ADDRESS: I-95 and SR 40 ORMOND BEACH VOLUSIA CONTACT:	I FL 29465	ID1: ID2: STATUS:	FLD9		
PO BOX 2179 MOUNT PLEASANT SC 294650 PHONE: 8038492190 UNIVERSE INFORMATION: NAIC INFORMATION ENFORCEMENT INFORMATION:	SITE INFORMATION					
UNIVERSE INFORMATION: NAIC INFORMATION ENFORCEMENT INFORMATION:	CONTACT INFORMATION:	PO BOX 2179	650			
NAIC INFORMATION ENFORCEMENT INFORMATION:	PHONE:	8038492190				
ENFORCEMENT INFORMATION:	UNIVERSE INFORMATION:					
	NAIC INFORMATION					

Target Property:	STATE ROAD 40 ORMOND BEACH FL 32174		JOB: 01-11-0047-301
		SPILLS	
SEARCH ID: 13	DIST/DIR: 0.01 NW	ELEVATION:	20 MAP ID: 3
NAME: SUNRISE FOOD M ADDRESS: 1641 W GRANADA ORMOND BEACH VOLUSIA CONTACT: RAJENDRA SHAH SOURCE: FL DEP	NBLVD FL 32174	REV: ID1: ID2: STATUS: PHONE:	11/3/09 648622825 8622825.00 OPEN
CLEAN UP STATUS: CLEANUP STATUS DATE: RANK:	SRCR - SRCR COMPLETE 12-18-2009 1043		
DISCHARGE INFORMATION			
DISCHARGE DATE: COMBINED: SCORE DATE: DRINK WELLS AFFECTED: SOIL AFFECTED: G WATER AFFECTED:	11-16-1995 12-13-2006 0 N N	POLLUTANT: SCORE: GAL DISCHARGED: MONITORING WELLS: S WATER AFFECTED: CLEANUP ELIG:	M - FUEL OIL - ONSITE HEAT 70 500 Y N E - ELIGIBLE
CLEANUP REQUIRED: WORK STATUS: INFO SOURCE: OTHER SOURCE: SITE MANAGER: MANAGER END DATE: TANK OFFICE:	R - CLEANUP REQUIRED COMPLETED D - DISCHARGE NOTIFICA SPICOLA_J PCLP64 - VOLUSIA COUN	TION	
<u>SRC</u>			
ACTION TYPE: REVIEW DATE: STATUS EFFECTIVE DATE:	SRCR 12/18/2009 12/18/2009	SUBMIT DATE: ISSUE DATE:	12/10/2009 1/14/2010
<u>SA</u>			
ID NUMBER: COMPLETION DATE: ACTUAL COST:	23426 07-22-1997	CLEANUP RESP: PAYMENT DATE:	-
RA			
TASK ID NUMBER: ACTUAL COST: F ELIGIBILITY TYPE:	60636	CLEANUP RESP: YEARS TO COMP:	-
RAP			
TASK ID NUMBER: LAST ORDER APPROVED: PAYMENT DATE: <u>SR</u>	61619	CLEANUP RESP: ACTUAL COMPLETION: ACTUAL COST	: 02-17-2000
ID NUMBER: ORAL DATE:		CLEANUP RESP: WRITTEN DATE:	-
FREE PROD REMOVAL: TONNAGE REMOVED: OTHER TREATMENT:		SOIL REMOVAL: TREATMENT:	
		- C	Continued on next page -

		SPILLS			
SEARCH ID: 13	DIST/DIR: 0.01 NW	ELEVATION:	20	MAP ID:	3
NAME: SUNRISE FOOD M ADDRESS: 1641 W GRANADA ORMOND BEACH VOLUSIA CONTACT: RAJENDRA SHAH SOURCE: FL DEP	A BLVD FL 32174	REV: ID1: ID2: STATUS: PHONE:	11/3/09 648622825 8622825.00 OPEN		
COMPLETION DATE: ACTUAL COST: SR ALTERNATE PROCEDURE SR ALTERNATE PROCEDURE SR ALTERNATE PROCEDURE SR ALTERNATE PROCEDURE	E STATUS: E STATUS DATE:	PAYMENT DATE:			

	ATE ROAD 40 MOND BEACH FL 32174		JOB: 01-1	1-0047-301
		LUST		
SEARCH ID: 28 D	IST/DIR: 0.01 NW	ELEVATION:	20	MAP ID: 3
NAME: SUNRISE FOOD MART 2 ADDRESS: 1641 HWY 40 and I-10 ORMOND BEACH FL 321 VOLUSIA CONTACT: SOURCE: FL DEP		REV: ID1: ID2: STATUS: PHONE:	7/6/11 648622825 8622825.00 FACILITY O (813) 684-802	
DISCHARGE INFORMATION				
DISCHARGE DATE: COMBINED: SCORE: SCORE DATE: CLEANUP REQUIRED: WORK STATUS: DISCHARGE CLEANUP STATUS: INFO SOURCE: OTHER SOURCE: SITE MANAGER: MANAGER END DATE: TANK OFFICE: POLLUTANT: GALLONS DISCHARGED: DRINK WELLS AFFECTED: MONITORING WELLS: SOIL AFFECTED: S WATER AFFECTED: G WATER AFFECTED: G WATER AFFECTED: OTHER DESCRIPTION: APPLICATION RECD: ELIGIBILITY STATUS: ELIGIBILITY DATE: LETTER OF INTENT: ELIG LETTER SENT: REDETERMINED: INSPECTION DATE: DEDUCTIBLE AMOUNT: DED PAID TO DATE: CO-PAID PAID TO DATE: CAP AMOUNT:	11/16/1995 70 12/13/2006 R - CLEANUP REQUIRED COMPLETED SRCR - SRCR COMPLETE D - DISCHARGE NOTIFICATI SPICOLA_J 03/18/2010 PCLP64 - VOLUSIA CNTY EN M - FUEL OIL - ONSITE HEAT 500 0 YES NO NO NO NO 12/13/1995 E 5/10/1996 04/29/1996 05/10/1996 N 11/20/1995 10000 0 0 400000	VIRONMENTAL MGMT		
UST INFORMATION				
TOTAL NUMBER OF TANKS:	8			
FACILITY TYPE: DEP CO:	A - RETAIL STATION N			
TANK INFORMATION				
TANK ID: TVI: INSTALLED:	TANK I	STATUS: DEP CO: STAT DATE:	OPEN N 01-APR-20	06
		- (Continued on a	next page -

Target Property:	STATE ROAD 40 ORMOND BEACH FL 32174		JOB: 01-11-0047-301
		LUST	
SEARCH ID: 28	DIST/DIR: 0.01 NW	ELEVATION:	20 MAP ID: 3
NAME: SUNRISE FOOD M ADDRESS: 1641 HWY 40 and 1 ORMOND BEACH VOLUSIA CONTACT: SOURCE: FL DEP	I-10	REV: ID1: ID2: STATUS: PHONE:	7/6/11 648622825 8622825.00 FACILITY OPEN (813) 684-8029
TK STAT: CAPACITY(GAL): CONTENT: PLACE: TYPE:	B - REMOVED 6000 B - UNLEADED GAS UNDERGROUND A - RETAIL STATION		
TANK ID: TVI: INSTALLED:	2 TANK 01-NOV-1984	STATUS: DEP CO: STAT DATE:	OPEN N 01-APR-2006
TK STAT: CAPACITY(GAL): CONTENT: PLACE: TYPE:	B - REMOVED 6000 B - UNLEADED GAS UNDERGROUND A - RETAIL STATION		
TANK ID: TVI: INSTALLED:	3 TANK 01-NOV-1984	STATUS: DEP CO: STAT DATE:	OPEN N 01-APR-2006
TK STAT: CAPACITY(GAL): CONTENT: PLACE: TYPE:	B - REMOVED 6000 B - UNLEADED GAS UNDERGROUND A - RETAIL STATION		
TANK ID: TVI: INSTALLED:	4 TANK 01-NOV-1984	STATUS: DEP CO: STAT DATE:	OPEN N 01-APR-2006
TK STAT: CAPACITY(GAL): CONTENT: PLACE: TYPE:	B - REMOVED 6000 B - UNLEADED GAS UNDERGROUND A - RETAIL STATION		
TANK ID: TVI: INSTALLED:	5 TANK	STATUS: DEP CO: STAT DATE:	OPEN N
TK STAT: CAPACITY(GAL): CONTENT: PLACE: TYPE:	B - REMOVED 550 B - UNLEADED GAS UNDERGROUND A - RETAIL STATION		
TANK ID: TVI:	6 TANK	STATUS: DEP CO:	OPEN N
		- (Continued on next page -

Target Property:	STATE ROAD 40 ORMOND BEACH FL 3217	4	JOB: 01-11-	0047-301
		LUST		
SEARCH ID: 28	DIST/DIR: 0.01 NW	ELEVATION:	20	MAP ID: 3
NAME: SUNRISE FOOD M ADDRESS: 1641 HWY 40 and I ORMOND BEACH VOLUSIA CONTACT: SOURCE: FL DEP	-10	REV: ID1: ID2: STATUS: PHONE:	7/6/11 648622825 8622825.00 FACILITY OPE (813) 684-8029	Ν
INSTALLED:		STAT DATE:	01-SEP-1999	
TK STAT: CAPACITY(GAL): CONTENT: PLACE: TYPE:	B - REMOVED 550 L - WASTE OIL UNDERGROUND A - RETAIL STATION			
TANK ID: TVI: INSTALLED:	7 TANK 01-APR-2006	STATUS: DEP CO: STAT DATE:	OPEN N 01-APR-2006	
TK STAT: CAPACITY(GAL): CONTENT: PLACE: TYPE:	U - IN SERVICE 12000 B - UNLEADED GAS UNDERGROUND A - RETAIL STATION			
TANK ID: TVI: INSTALLED:	8 TANK 01-APR-2006	STATUS: DEP CO: STAT DATE:	OPEN N 01-APR-2006	
TK STAT: CAPACITY(GAL): CONTENT: PLACE: TYPE:	U - IN SERVICE 12000 B - UNLEADED GAS UNDERGROUND A - RETAIL STATION			
7 7 7 7 8 8 8 8 8 8 8 8 8 8 8 8	F - FIBERGLASS CLAD S M - SPILL CONTAINMEN N - FLOW SHUT-OFF O - TIGHT FILL R - DOUBLE WALL - TAI F - FIBERGLASS CLAD S L - COMPARTMENTED M - SPILL CONTAINMEN N - FLOW SHUT-OFF O - TIGHT FILL R - DOUBLE WALL - TAI	VT BUCKET NK JACKET TEEL VT BUCKET		
PIPING INFORMATION				
<u>TANK ID:</u> 7 7 7 7 8 8	DESCRIPTION: C - FIBERGLASS F - DOUBLE WALL J - PRESSURIZED PIPINO K - DISPENSER LINERS C - FIBERGLASS F - DOUBLE WALL	S SYSTEM		
		- (Continued on ne.	xt page -

Targ	et Property:	STATE ROAL ORMOND BEA			JOB: 01	-11-0047-301	
				LUST			
SEARCH	ID: 28	DIST/DIR:	0.01 NW	ELEVATION:	20	MAP ID:	3
NAME: ADDRESS:	SUNRISE FOOD 1 1641 HWY 40 and ORMOND BEACH VOLUSIA	I-10		REV: ID1: ID2: STATUS:	7/6/11 648622825 8622825.00 FACILITY		
CONTACT: SOURCE:	FL DEP			PHONE:	(813) 684-8	029	
8 8			URIZED PIPING ENSER LINERS	SYSTEM			
<u>MONITORI</u>	NG INFORMATIO	<u>DN</u>					
TANK ID: 7 7 7 8 8 8 8 8 8	K - MONITOR I	4 - VISUA F - MONI H - MECI K - MON 3 - ELEC 4 - VISUA F - MONI	FRONTC MONITC AL INSPECT DIS TOR DBL WALL IANICAL LINE L ITOR DBL WALL FRONIC MONITC AL INSPECT DIS TOR DBL WALL IANICAL LINE L	PENSER LINERS TANK SPACE EAK DETECTOR PIPE SPACE DR PIPE SUMPS PENSER LINERS			

Target Property:	STATE ROAD 40 ORMOND BEACH FL 32174		JOB: 01-11-	0047-301	
		UST			
SEARCH ID: 18	DIST/DIR: 0.01 NW	ELEVATION:	20	MAP ID:	3
NAME: SUNRISE FOOD M. ADDRESS: 1641 HWY 40 and I- ORMOND BEACH VOLUSIA CONTACT: RAJENDRA SHAH SOURCE: FL DEP	10 FL 32174	REV: ID1: ID2: STATUS: PHONE:	7/6/11 648622825 8622825.00 OPEN (321) 690-0807		
SITE INFORMATION					
TOTAL NUMBER OF TANKS:	8				
FACILITY TYPE: DEP CO:	A - RETAIL STATION N				
TANK INFORMATION					
TANK ID: TVI:	1 TANK	STATUS: DEP CO:	OPEN N		
TVI: INSTALLED:	1ANK 01-NOV-1984	DEP CO: STAT DATE:	N 01-APR-2006		
TK STAT:	B - REMOVED				
CAPACITY(GAL): CONTENT:	6000 B - UNLEADED GAS				
PLACE: TYPE:	UNDERGROUND A - RETAIL STATION				
1112.	A - KLIAL STATION				
TANK ID:	2	STATUS:	OPEN		
TVI: INSTALLED:	TANK 01-NOV-1984	DEP CO: STAT DATE:	N 01-APR-2006		
TK STAT:	B - REMOVED				
CAPACITY(GAL):	6000				
CONTENT: PLACE:	B - UNLEADED GAS UNDERGROUND				
TYPE:	A - RETAIL STATION				
TANK ID:	3	STATUS:	OPEN		
TVI:	5 TANK	DEP CO:	N		
INSTALLED:	01-NOV-1984	STAT DATE:	01-APR-2006		
TK STAT:	B - REMOVED				
CAPACITY(GAL): CONTENT:	6000 B - UNLEADED GAS				
PLACE:	UNDERGROUND				
TYPE:	A - RETAIL STATION				
TANK ID:	4	STATUS:	OPEN		
TVI:	TANK	DEP CO:	Ν		
INSTALLED:	01-NOV-1984	STAT DATE:	01-APR-2006		
TK STAT:	B - REMOVED				
CAPACITY(GAL): CONTENT:	6000 B - UNLEADED GAS				
PLACE:	UNDERGROUND				
		-	Continued on ne.	rt nage -	

Target Property:	STATE ROAD 40 ORMOND BEACH FL 32174		JOB: 01-11-0047-301
		UST	
SEARCH ID: 18	DIST/DIR: 0.01 NW	ELEVATION:	20 MAP ID: 3
NAME: SUNRISE FOOD M ADDRESS: 1641 HWY 40 and 1 ORMOND BEACH VOLUSIA CONTACT: RAJENDRA SHAH SOURCE: FL DEP	I-10 I FL 32174	REV: ID1: ID2: STATUS: PHONE:	7/6/11 648622825 8622825.00 OPEN (321) 690-0807
ТҮРЕ:	A - RETAIL STATION		
TANK ID: TVI: INSTALLED: TK STAT: CAPACITY(GAL): CONTENT:	5 TANK B - REMOVED 550 B - UNLEADED GAS	STATUS: DEP CO: STAT DATE:	OPEN N
PLACE: TYPE:	UNDERGROUND A - RETAIL STATION		
TANK ID: TVI: INSTALLED:	6 TANK	STATUS: DEP CO: STAT DATE:	OPEN N 01-SEP-1999
TK STAT: CAPACITY(GAL): CONTENT: PLACE: TYPE:	B - REMOVED 550 L - WASTE OIL UNDERGROUND A - RETAIL STATION		
TANK ID: TVI: INSTALLED:	7 TANK 01-APR-2006	STATUS: DEP CO: STAT DATE:	OPEN N 01-APR-2006
TK STAT: CAPACITY(GAL): CONTENT: PLACE: TYPE:	U - IN SERVICE 12000 B - UNLEADED GAS UNDERGROUND A - RETAIL STATION		
TANK ID: TVI: INSTALLED:	8 TANK 01-APR-2006	STATUS: DEP CO: STAT DATE:	OPEN N 01-APR-2006
TK STAT: CAPACITY(GAL): CONTENT: PLACE: TYPE:	U - IN SERVICE 12000 B - UNLEADED GAS UNDERGROUND A - RETAIL STATION		
7 7 7 7 7 8	F - FIBERGLASS CLAD ST M - SPILL CONTAINMENT N - FLOW SHUT-OFF O - TIGHT FILL R - DOUBLE WALL - TAN F - FIBERGLASS CLAD ST	T BUCKET K JACKET	
			Continued on next page -

Targ	et Pi	roperty:	STATE ROAD ORMOND BEA		4		JOB:	01-11	-0047-301	
					UST					
SEARCH	ID:	18	DIST/DIR:	0.01 NW	ELEVA	FION:	20		MAP ID:	3
NAME: ADDRESS: CONTACT: SOURCE:	1641 ORM VOL		-10	URE		REV: ID1: ID2: STATUS: PHONE:	7/6/11 64862 86228 OPEN (321)	2825 25.00		
8 8 8 8 8			M - SPILI N - FLOW O - TIGHT	PARTMENTED CONTAINMEN SHUT-OFF FILL BLE WALL - TAN						
PIPING INF	ORM	ATION								
TANK ID: 7 7 7 7 8 8 8 8 8 8			J - PRESS K - DISPE C - FIBER F - DOUB J - PRESS	GLASS LE WALL URIZED PIPING ENSER LINERS						
MONITORI	NG IN	FORMATION	<u>1</u>							
TANK ID: 7 7 7 7 7 8 8 8 8 8 8 8 8 8	K	MONITOR D	4 - VISUA F - MONI H - MECH K - MONI 3 - ELECT 4 - VISUA F - MONI	TRONIC MONIT L INSPECT DIS TOR DBL WALI IANICAL LINE I TOR DBL WALI TRONIC MONIT L INSPECT DIS TOR DBL WALI IANICAL LINE I	LEAK DETECTOR L PIPE SPACE 'OR PIPE SUMPS SPENSER LINERS					

Target Property:	STATE ROAD 40 ORMOND BEACH FL 32174	JOB: 01-11-0047-301				
		UST				
SEARCH ID: 21	DIST/DIR: 0.01 SE	ELEVATION:	24 MAP ID: 4			
NAME: THE PANTRY 2574 ADDRESS: 1520 SR 40 and WILI ORMOND BEACH F VOLUSIA CONTACT: RAMON INCIONG (SOURCE: FL DEP	FL 32174	REV: ID1: ID2: STATUS: PHONE:	7/6/11 648517430 8517430.00 OPEN (386) 916-6267			
SITE INFORMATION						
TOTAL NUMBER OF TANKS:	6					
FACILITY TYPE: DEP CO:	A - RETAIL STATION N					
TANK INFORMATION						
TANK ID: TVI: INSTALLED:	1 TANK 01-MAY-1984	STATUS: DEP CO: STAT DATE:	OPEN N 26-OCT-2009			
TK STAT: CAPACITY(GAL): CONTENT: PLACE: TYPE:	B - REMOVED 12000 B - UNLEADED GAS UNDERGROUND A - RETAIL STATION					
TANK ID: TVI: INSTALLED:	2 TANK 01-MAY-1984	STATUS: DEP CO: STAT DATE:	OPEN N 26-OCT-2009			
TK STAT: CAPACITY(GAL): CONTENT: PLACE: TYPE:	B - REMOVED 12000 B - UNLEADED GAS UNDERGROUND A - RETAIL STATION					
TANK ID: TVI: INSTALLED:	3 TANK 01-MAY-1984	STATUS: DEP CO: STAT DATE:	OPEN N 26-OCT-2009			
TK STAT: CAPACITY(GAL): CONTENT: PLACE: TYPE:	B - REMOVED 12000 B - UNLEADED GAS UNDERGROUND A - RETAIL STATION					
TANK ID: TVI: INSTALLED:	4 TANK 01-MAY-1984	STATUS: DEP CO: STAT DATE:	OPEN N 26-OCT-2009			
TK STAT: CAPACITY(GAL): CONTENT:	B - REMOVED 12000 D - VEHICULAR DIESEL					
PLACE:	UNDERGROUND	- 1	Continued on next page -			

Target Property:	STATE ROAD 40 ORMOND BEACH FL 32174		JOB: 01-11-	0047-301
		UST		
SEARCH ID: 21	DIST/DIR: 0.01 SE	ELEVATION:	24	MAP ID: 4
NAME: THE PANTRY 257 ADDRESS: 1520 SR 40 and WI ORMOND BEACH VOLUSIA CONTACT: RAMON INCIONG SOURCE: FL DEP	FL 32174	REV: ID1: ID2: STATUS: PHONE:	7/6/11 648517430 8517430.00 OPEN (386) 916-6267	
ТҮРЕ:	A - RETAIL STATION			
TANK ID: TVI: INSTALLED: TK STAT: CAPACITY(GAL): CONTENT: PLACE: TYPE:	5 TANK 01-OCT-2009 U - IN SERVICE 20000 B - UNLEADED GAS UNDERGROUND A - RETAIL STATION	STATUS: DEP CO: STAT DATE:	OPEN N 01-OCT-2009	
TANK ID: TVI: INSTALLED: TK STAT: CAPACITY(GAL): CONTENT: PLACE: TYPE:	6 TANK 01-OCT-2009 U - IN SERVICE 16000 B - UNLEADED GAS UNDERGROUND A - RETAIL STATION	STATUS: DEP CO: STAT DATE:	OPEN N 01-OCT-2009	
5 5 5 5 6 6 6 6 6 6	A - BALL CHECK VALVE C - STEEL M - SPILL CONTAINMENT O - TIGHT FILL R - DOUBLE WALL - TANH A - BALL CHECK VALVE C - STEEL M - SPILL CONTAINMENT O - TIGHT FILL R - DOUBLE WALL - TANH	K JACKET BUCKET		
PIPING INFORMATION				
TANK ID: 5 5 5 5 6 6 6 6 6	DESCRIPTION: J - PRESSURIZED PIPING S K - DISPENSER LINERS M - DOUBLE WALL - PIPE N - APPROVED SYNTHETI J - PRESSURIZED PIPING S K - DISPENSER LINERS M - DOUBLE WALL - PIPE N - APPROVED SYNTHETI	JACKET C MATERIAL SYSTEM JACKET		
MONITORING INFORMATION	<u>N</u>			
TANK ID:	DESCRIPTION:		Contra 1	
		-	Continued on ne.	xt page -

Targ	et Property:	STATE ROAD ORMOND BEA				JOB:	01-11	-0047-301	
				UST					
SEARCH	ID: 21	DIST/DIR:	0.01 SE	ELEVAT	FION:	24		MAP ID:	4
NAME: ADDRESS: CONTACT: SOURCE:	THE PANTRY 2574 1520 SR 40 and WIL ORMOND BEACH VOLUSIA RAMON INCIONG FL DEP	FL 32174			REV: ID1: ID2: STATUS: PHONE:	7/6/11 64851 85174 OPEN (386) 9	7430 30.00		
5 5 5 5 5 5 6 6 6 6 6 6 6 6 6 6 6 6 6 6	K - MONITOR D	2 - VISUA 3 - ELECT 4 - VISUA F - MONI H - MECH K - MONI 1 - CONTI 2 - VISUA 3 - ELECT 4 - VISUA F - MONI	INUOUS ELECTRO L INSPECT PIPE SU TRONIC MONITOR L INSPECT DISPEJ TOR DBL WALL TA HANICAL LINE LEA TOR DBL WALL PI INUOUS ELECTRO L INSPECT DISPEJ TOR DBL WALL TA HANICAL LINE LEA CE	UMPS PIPE SUMPS NSER LINERS ANK SPACE AK DETECTOR PE SPACE NIC SENSING UMPS PIPE SUMPS NSER LINERS ANK SPACE					

	STATE ROAD 40 DRMOND BEACH FL 32174		JOB:	01-11-0047-301	
		LUST			
SEARCH ID: 32	DIST/DIR: 0.01 SE	ELEVATION:	24	MAP ID:	4
NAME: THE PANTRY 2574 E ADDRESS: 1520 SR 40 and WILLI ORMOND BEACH FL VOLUSIA CONTACT: SOURCE: FL DEP		REV: ID1: ID2: STATUS: PHONE:			
<u>SITE INFORMATION</u>					
OPERATOR: NAME UPDATED: ADDR UPDATED: BAD ADDR INDICATOR: RP ID: RP ROLE: RP BEGIN: NAME:	KAREN MYERS 12/22/2009 12/22/2009 N 10563 ACCOUNT OWNER 05/03/1999 THE PANTRY INC 8930 WESTERN WAY 4 ATT JACKSONVILLE FL 32256	N: RAMON INCIONG			
PHONE:	(386)916-6267				
DISCHARGE INFORMATION					
DISCHARGE DATE: COMBINED: SCORE: SCORE DATE: CLEANUP REQUIRED: WORK STATUS: DISCHARGE CLEANUP STATUS: INFO SOURCE: OTHER SOURCE: SITE MANAGER: MANAGER END DATE: TANK OFFICE:	09/28/1987 71 03/12/2007 R - CLEANUP REQUIRED INACTIVE RA - RA ONGOING E - EDI GOSA_SW PCLP64 - VOLUSIA CNTY EN	VIRONMENTAL MGMT			
POLLUTANT: GALLONS DISCHARGED: DRINK WELLS AFFECTED: MONITORING WELLS: SOIL AFFECTED: S WATER AFFECTED: G WATER AFFECTED: OTHER DESCRIPTION: APPLICATION RECD:	Z - OTHER NON REGULATEI 0 YES NO NO YES 9/30/1987)			
ELIGIBILITY STATUS: ELIGIBILITY DATE: LETTER OF INTENT: ELIG LETTER SENT: REDETERMINED: INSPECTION DATE: DEDUCTIBLE AMOUNT: DED PAID TO DATE:	E 3/28/1988 07/28/1994 03/28/1988 N 03/01/1988 0				
CO PAY AMOUNT: CO-PAID PAID TO DATE:	0		Contine	d on mout-	
		- (Continue	ed on next page -	

Target Property:	STATE ROAD 40 ORMOND BEACH FL 32174		JOB: 01-11-0047-301	
		LUST		
SEARCH ID: 32	DIST/DIR: 0.01 SE	ELEVATION:	24 MAP ID: 4	
NAME: THE PANTRY 2574 ADDRESS: 1520 SR 40 and WIL ORMOND BEACH F VOLUSIA CONTACT: SOURCE: FL DEP		REV: ID1: ID2: STATUS: PHONE:	7/6/11 648517430 8517430.00 FACILITY OPEN (386) 672-1686	
CAP AMOUNT:				
UST INFORMATION				
TOTAL NUMBER OF TANKS:	6			
FACILITY TYPE: DEP CO:	A - RETAIL STATION N			
TANK INFORMATION				
TANK ID: TVI: INSTALLED:	1 TANK 01-MAY-1984	STATUS: DEP CO: STAT DATE:	OPEN N 26-OCT-2009	
TK STAT: CAPACITY(GAL): CONTENT: PLACE: TYPE:	B - REMOVED 12000 B - UNLEADED GAS UNDERGROUND A - RETAIL STATION			
TANK ID: TVI: INSTALLED:	2 TANK 01-MAY-1984	STATUS: DEP CO: STAT DATE:	OPEN N 26-OCT-2009	
TK STAT: CAPACITY(GAL): CONTENT: PLACE: TYPE:	B - REMOVED 12000 B - UNLEADED GAS UNDERGROUND A - RETAIL STATION			
TANK ID: TVI: INSTALLED:	3 TANK 01-MAY-1984	STATUS: DEP CO: STAT DATE:	OPEN N 26-OCT-2009	
TK STAT: CAPACITY(GAL): CONTENT: PLACE: TYPE:	B - REMOVED 12000 B - UNLEADED GAS UNDERGROUND A - RETAIL STATION			
TANK ID: TVI: INSTALLED:	4 TANK 01-MAY-1984	STATUS: DEP CO: STAT DATE:	OPEN N 26-OCT-2009	
TK STAT: CAPACITY(GAL): CONTENT:	B - REMOVED 12000 D - VEHICULAR DIESEL			
		-	Continued on next page -	

Target Property:	STATE ROAD 40 ORMOND BEACH FL 32174		JOB: 01-11-0047-301	
		LUST		
SEARCH ID: 32	DIST/DIR: 0.01 SE	ELEVATION:	24 MAP ID :	4
NAME: THE PANTRY 2574 ADDRESS: 1520 SR 40 and WIL ORMOND BEACH VOLUSIA CONTACT: SOURCE: FL DEP		REV: ID1: ID2: STATUS: PHONE:	7/6/11 648517430 8517430.00 FACILITY OPEN (386) 672-1686	
PLACE: TYPE:	UNDERGROUND A - RETAIL STATION			
TANK ID: TVI: INSTALLED: TK STAT:	5 TANK 01-OCT-2009 U - IN SERVICE	STATUS: DEP CO: STAT DATE:	OPEN N 01-OCT-2009	
CAPACITY(GAL): CONTENT: PLACE: TYPE:	0 - IN SERVICE 20000 B - UNLEADED GAS UNDERGROUND A - RETAIL STATION			
TANK ID: TVI: INSTALLED:	6 TANK 01-OCT-2009	STATUS: DEP CO: STAT DATE:	OPEN N 01-OCT-2009	
TK STAT: CAPACITY(GAL): CONTENT: PLACE: TYPE:	U - IN SERVICE 16000 B - UNLEADED GAS UNDERGROUND A - RETAIL STATION			
5 5 5 5 6 6 6 6 6	A - BALL CHECK VALVE C - STEEL M - SPILL CONTAINMENT O - TIGHT FILL R - DOUBLE WALL - TANH A - BALL CHECK VALVE C - STEEL M - SPILL CONTAINMENT O - TIGHT FILL R - DOUBLE WALL - TANH	K JACKET BUCKET		
PIPING INFORMATION				
<u>TANK ID:</u> 5 5 5 6 6 6 6 6	DESCRIPTION: J - PRESSURIZED PIPING S K - DISPENSER LINERS M - DOUBLE WALL - PIPE N - APPROVED SYNTHETI J - PRESSURIZED PIPING S K - DISPENSER LINERS M - DOUBLE WALL - PIPE N - APPROVED SYNTHETI	JACKET C MATERIAL YSTEM JACKET		
MONITORING INFORMATION	L			
			Continued on next page -	

Target Property:	STATE ROAD 40 ORMOND BEACH FL 32174	J	OB: 01-12	1-0047-301	
		LUST			
SEARCH ID: 32	DIST/DIR: 0.01 SE	ELEVATION: 2	24	MAP ID: 4	
NAME: THE PANTRY 257 ADDRESS: 1520 SR 40 and WI ORMOND BEACH VOLUSIA CONTACT: SOURCE: FL DEP		REV: ID1: ID2: STATUS: PHONE:	7/6/11 648517430 8517430.00 FACILITY OP (386) 672-1680		
TANK ID: 5 5 5 5 5 5 6 6 6 6 6 7 8 9 8 9 9 10 10 10 10 10 11 12 13 14 15 15 15 15 15 16 16 17 18 19 10 10 11 12 13 14 15 15 16 17 18 19 10 10 110 12 12 13	DESCRIPTION: 1 - CONTINUOUS ELECTR 2 - VISUAL INSPECT PIPE 3 - ELECTRONIC MONITO 4 - VISUAL INSPECT DISH F - MONITOR DBL WALL 1 - CONTINUOUS ELECTR 2 - VISUAL INSPECT PIPE 3 - ELECTRONIC MONITO 4 - VISUAL INSPECT DISH F - MONITOR DBL WALL H - MECHANICAL LINE LI DBL WALL PIPE SPACE	SUMPS OR PIPE SUMPS PENSER LINERS TANK SPACE EAK DETECTOR PIPE SPACE RONIC SENSING SUMPS OR PIPE SUMPS PENSER LINERS TANK SPACE			

COCOA FL 32924 PHONE: (321)690-0807 DISCHARGE INFORMATION DISCHARGE DATE: 12/21/1988 COMBINED: SCORE: 72 SCORE 72 SCORE ATE: 11/04/1997 CLEANUP REQUIRED: R - CLEANUP RE WORK STATUS: INACTIVE DISCHARGE CLEANUP STATUS: RA - RA ONGOIN INFO SOURCE: E - EDI OTHER SOURCE: E - EDI OTHER SOURCE: SITE MANAGER: MATRALG MANAGER END DATE:	FL 32174	JOB:	01-11-0047-301	
NAME: SUNRISE FOOD MART 57 ADDRESS: 1629 HWY 40 and I-75 ORMOND BEACH FL 32174 VOLUSIA CONTACT: SOURCE: FL DEP SITE INFORMATION OPERATOR: DANNY PHILLIP: NAME UPDATED: 08/26/2004 ADDR UPDATED: 08/26/2004 BAD ADDR INDICATOR: N RP ID: 49635 RP ROLE: ACCOUNT OWN RP BEGIN: 08/26/2004 NAME: TRISTAR INVESC 402 HIGHPOINT I COCOA FL 32924 PHONE: (321)690-0807 DISCHARGE INFORMATION DISCHARGE DATE: 12/21/1988 COMBINED: SCORE: 72 SCORE:	LUST			
ADDRESS: 1629 HWY 40 and I-75 ORMOND BEACH FL 32174 VOLUSIA CONTACT: SOURCE: FL DEP SITE INFORMATION OPERATOR: DANNY PHILLIP: NAME UPDATED: 08/26/2004 ADDR UPDATED: 08/26/2004 BAD ADDR INDICATOR: N RP ID: 49635 RP ROLE: ACCOUNT OWN RP BEGIN: 08/26/2004 NAME: TRISTAR INVESS 40/24/2004 NAME: 49635 RP ROLE: ACCOUNT OWN RP BEGIN: 08/26/2004 NAME: TRISTAR INVESS 40/2 HIGHPOINT 1 COCOA FL 32924 PHONE: (321)690-0807 DISCHARGE DATE: 12/21/1988 COMBINED: SCORE: 72 SCORE DATE: 11/04/1997 CLEANUP REQUIRED: R - CLEANUP RE WORK STATUS: INACTIVE DISCHARGE CLEANUP STATUS: RA - RA ONGOIN INFO SOURCE: E - EDI OTHER SOURCE: SITE MANGER: MATRALG MANAGER END DATE: TANK OFFICE: PCLP64 - VOLUS POLLUTANT: Y - UNKNOWN/N GALLONS DISCHARGED: MATRALG MONITORING WELLS: YES SOIL AFFECTED: YES SWATER AFFECTED: YES SWATER AFFECTED: YES SWATER AFFECTED: YES SWATER AFFECTED: YES OTHER AFFECTED: YES SWATER AFFECTED: YES OTHER AFFECTED: YES	NW ELEVATION	N: 20	MAP ID:	5
OPERATOR:DANNY PHILLIP:NAME UPDATED:08/26/2004ADDR UPDATED:08/26/2004BAD ADDR INDICATOR:NRP ID:49635RP ROLE:ACCOUNT OWNRP BEGIN:08/26/2004NAME:TRISTAR INVESCI402 HIGHPOINT ICOCOA FL 32924PHONE:(321)690-0807DISCHARGE INFORMATIONCOCOA FL 32924PHONE:(321)690-0807DISCHARGE DATE:12/21/1988COMBINED:72SCORE:72SCORE:72SCORE:72SCORE:R - CLEANUP REWORK STATUS:INACTIVEDISCHARGE CLEANUP STATUS:RA - RA ONGOININFO SOURCE:E - EDIOTHER SOURCE:STTE MANAGER:MANAGER END DATE:Y - UNKNOWN/NGALLONS DISCHARGED:0DINK WELLS AFFECTED:0MONITORING WELLS:YESSOIL AFFECTED:NOG WATER AFFECTED:NOG WATER AFFECTED:YESOTHER DESCRIPTION:YESAPPLICATION RECD:12/27/1988ELIGIBILITY STATUS:EELIGIBILITY STATUS:EELIGIBILITY STATUS:EELIGIBILITY STATUS:EELIGIBILITY STATUS:EELIGIBILITY STATUS:EELIGIBILITY STATUS:EELIGIBILITY STATUS:EELIGIBILITY STATUS:HELIGIBILITY STATUS:NKATER AFFECTED:NOTHER DESCRIPTION:H	REV: ID1: ID2: STAT PHON	6485 8517 'US: FAC I	1 17543 543.00 ILITY OPEN 9 684-8029	
NAME UPDATED:08/26/2004ADDR UPDATED:08/26/2004BAD ADDR INDICATOR:NRP ID:49635RP ROLE:ACCOUNT OWNIRP BEGIN:08/26/2004NAME:TRISTAR INVESO402 HIGHPOINT ICOCOA FL 32924PHONE:(321)690-0807DISCHARGE DATE:12/21/1988COMBINED:SCORE:SCORE:72SCORE DATE:11/04/1997CLEANUP REQUIRED:R - CLEANUP REWORK STATUS:INACTIVEDISCHARGE CLEANUP STATUS:RA - RA ONGOININFO SOURCE:E - EDIOTHER SOURCE:STITE MANAGER:MANAGER END DATE:Y - UNKNOWN/NGALLONS DISCHARGED:0DINK WELLS AFFECTED:0MONITORING WELLS:YESSOIL AFFECTED:YESSOIL AFFECTED:YESOTHER DESCRIPTION:YESAPPLICATION RECD:12/27/1988ELIGIBILITY STATUS:EELIGIBILITY MATE:4/12/1991LETTER OF INTENT:12/28/1990ELIG LETTER SENT:04/12/1991REDETERMINED:N				
DISCHARGE INFORMATION DISCHARGE DATE: 12/21/1988 COMBINED: SCORE: 72 SCORE DATE: 72 SCORE DATE: 11/04/1997 CLEANUP REQUIRED: R - CLEANUP RE WORK STATUS: INACTIVE DISCHARGE CLEANUP STATUS: RA - RA ONGOIN INFO SOURCE: E - EDI OTHER SOURCE: E - EDI OTHER SOURCE: 8 SITE MANAGER: MATRAI_G MANAGER END DATE: TANK OFFICE: PCLP64 - VOLUS POLLUTANT: Y - UNKNOWN/N GALLONS DISCHARGED: 0 MONITORING WELLS: YES SOIL AFFECTED: 0 MONITORING WELLS: YES SOIL AFFECTED: YES S WATER AFFECTED: YES S WATER AFFECTED: YES S WATER AFFECTED: YES OTHER DESCRIPTION: APPLICATION RECD: 12/27/1988 ELIGIBILITY STATUS: E ELIGIBILITY DATE: 4/12/1991 LETTER OF INTENT: 12/28/1990 ELIG LETTER SENT: 04/12/1991 REDETERMINED: N	NER SCO INC ' DR 201 ATTN: ANGELICA RY	ζAN		
DISCHARGE DATE: 12/21/1988 COMBINED: SCORE: 72 SCORE DATE: 11/04/1997 CLEANUP REQUIRED: R - CLEANUP RE WORK STATUS: INACTIVE DISCHARGE CLEANUP STATUS: RA - RA ONGOIN INFO SOURCE: E - EDI OTHER SOURCE: E - EDI OTHER SOURCE: SITE MANAGER: MATRAI_G MANAGER END DATE: TANK OFFICE: PCLP64 - VOLUS POLLUTANT: Y - UNKNOWN/N GALLONS DISCHARGED: DRINK WELLS AFFECTED: 0 MONITORING WELLS: YES SOIL AFFECTED: YES SOIL AFFECTED: YES SOIL AFFECTED: YES OTHER AFFECTED: YES OTHER DESCRIPTION: APPLICATION RECD: 12/27/1988 ELIGIBILITY STATUS: E ELIGIBILITY DATE: 4/12/1991 LETTER OF INTENT: 12/28/1990 ELIG LETTER SENT: 04/12/1991 REDETERMINED: N				
COMBINED:72SCORE:72SCORE DATE:11/04/1997CLEANUP REQUIRED:R - CLEANUP REWORK STATUS:INACTIVEDISCHARGE CLEANUP STATUS:RA - RA ONGOININFO SOURCE:E - EDIOTHER SOURCE:SITE MANAGER:MANAGER END DATE:MATRALGTANK OFFICE:PCLP64 - VOLUSPOLLUTANT:Y - UNKNOWN/NGALLONS DISCHARGED:0DRINK WELLS AFFECTED:0MONITORING WELLS:YESSOIL AFFECTED:YESS WATER AFFECTED:NOG WATER AFFECTED:YESOTHER DESCRIPTION:12/27/1988ELIGIBILITY STATUS:EELIGIBILITY STATUS:EELIGIBILITY STATUS:EELIGIBILITY STATUS:EELIGIBILITY STATUS:12/28/1990ELIG LETTER SENT:04/12/1991REDETERMINED:N				
GALLONS DISCHARGED:DRINK WELLS AFFECTED:0MONITORING WELLS:YESSOIL AFFECTED:YESS WATER AFFECTED:NOG WATER AFFECTED:YESOTHER DESCRIPTION:12/27/1988ELIGIBILITY STATUS:EELIGIBILITY DATE:4/12/1991LETTER OF INTENT:12/28/1990ELIG LETTER SENT:04/12/1991REDETERMINED:N	-	IGMT		
ELIGIBILITY STATUS: E ELIGIBILITY DATE: 4/12/1991 LETTER OF INTENT: 12/28/1990 ELIG LETTER SENT: 04/12/1991 REDETERMINED: N	NOT REPORTED			
DEDUCTIBLE AMOUNT: DED PAID TO DATE: 0				
CO PAY AMOUNT: CO-PAID PAID TO DATE: 0		- Continu	ed on next page -	

Target Property:	STATE ROAD 40 ORMOND BEACH FL 3217	4	JOB: 01-11-0047-301	
		LUST		
SEARCH ID: 29	DIST/DIR: 0.02 NW	ELEVATION:	20 MAP ID :	5
NAME: SUNRISE FOOD MA ADDRESS: 1629 HWY 40 and 1-7 ORMOND BEACH F VOLUSIA CONTACT: SOURCE: FL DEP	5	REV: ID1: ID2: STATUS: PHONE:	7/6/11 648517543 8517543.00 FACILITY OPEN (813) 684-8029	
CAP AMOUNT:				
UST INFORMATION				
TOTAL NUMBER OF TANKS:	4			
FACILITY TYPE: DEP CO:	A - RETAIL STATION N			
TANK INFORMATION				
TANK ID: TVI: INSTALLED:	2 TANK 01-JUL-1982	STATUS: DEP CO: STAT DATE:	OPEN N 01-DEC-2009	
TK STAT: CAPACITY(GAL): CONTENT: PLACE: TYPE:	B - REMOVED 10000 B - UNLEADED GAS UNDERGROUND A - RETAIL STATION			
TANK ID: TVI: INSTALLED:	3 TANK 01-JUL-1982	STATUS: DEP CO: STAT DATE:	OPEN N 01-DEC-2009	
TK STAT: CAPACITY(GAL): CONTENT: PLACE: TYPE:	B - REMOVED 10000 B - UNLEADED GAS UNDERGROUND A - RETAIL STATION			
TANK ID: TVI: INSTALLED:	4 TANK 01-JUL-1982	STATUS: DEP CO: STAT DATE:	OPEN N 01-DEC-2009	
TK STAT: CAPACITY(GAL): CONTENT: PLACE: TYPE:	B - REMOVED 10000 B - UNLEADED GAS UNDERGROUND A - RETAIL STATION			
TANK ID: TVI: INSTALLED:	5 TANK 01-OCT-2009	STATUS: DEP CO: STAT DATE:	OPEN N 01-DEC-2009	
TK STAT: CAPACITY(GAL): CONTENT:	U - IN SERVICE 22000 B - UNLEADED GAS			
			Continued on next page -	

ADDRESS: 1629 HWY 40 and 1-75 OKNOND BEACH FL 32174 VOLUSIA DI: 648517543.0 DI2: 6915743.0 STATUS: FACILITY OPEN PROME: CONTACT: VOLUSIA STATUS: FACILITY OPEN PHONE: (813) 684-8029 PLACE: UNDERGROUND FACILITY OPEN PHONE: (813) 684-8029 PLACE: UNDERGROUND F F S0URCC: F. FIBERGLASS CLAD STEEL S F S A - BALL CHECK VALVE S F S F - FIBERGLASS CLAD STEEL S F S I. COMPARTMENTED F FIBERGLASS F S F - DUBLE GAUGES/ALARMS F F FIBERGLASS S R - DOUBLE WALL - TANK JACKET F F F PIPING INFORMATION TANK ID: C - FIBERGLASS C - FIBERGLASS F S G - FIBERGLASS S - S F F F S C - FIBERGLASS S - S F F F S F - DOUBLE WALL - TANK JACKET F F F S F - DOUBLE WALL - PIPE JACKET F F F							LUST					
ADDRESS: In29 HWY 40 and 1-75 ORMOND BEACH FL 32174 DI: 648517543 0 DI2: S15743 0 STATUS: CONTACT: STATUS: FACILITY OPEN PHONE: (813) 684-8029 OULUSIA A RETAIL STATION STATUS: FACILITY OPEN PHONE: PLACE: UNDERGROUND HUNE: (813) 684-8029 PLACE: UNDERGROUND Status: Status: Status: A - BALL CHECK VALVE Status: Status: Status: Status: Status: Status: <tr< th=""><th>SEARCH</th><th>ID: 29</th><th></th><th>DIST/DI</th><th>R:</th><th>0.02 NW</th><th>ELEV</th><th>ATION:</th><th>20</th><th>N</th><th>IAP ID:</th><th>5</th></tr<>	SEARCH	ID: 29		DIST/DI	R:	0.02 NW	ELEV	ATION:	20	N	IAP ID:	5
PLACE: UNDERGROUND TYPE: A - RETAIL STATION 5 A - RETAIL STATION 5 A - RETAIL STATION 5 A - BALL CHECK VALVE 5 F - FIBERGLASS CLAD STEEL 5 K - AST CONTAINMENT 5 L - COMPARTMENTED 5 M - SPILL CONTAINMENT BUCKET 5 P - LEVEL GAUGES/ALARMS 5 R - DOUBLE WALL - TANK JACKET PIPING INFORMATION TANK ID: 5 C - FIBERGLASS 5 C - FIBERGLASS 5 C - FIBERGLASS 5 J - PRESSURIZED PIPING SYSTEM 5 J - PRESSURIZED IPING SYSTEM 5 M - DOUBLE WALL - PIPE JACKET MONITORING INFORMATION I - CONTINUOUS ELECTRONIC SENSING 5 I - CONTINUOUS ELECTRONIC MONITOR PIPE SUMPS 5 I - CONTINUOUS ELECTRONIC SENSING 5 I - CONTINUOUS ELECTRONIC MONITOR PIPE SUMPS 5 I - CONTINUOUS ELECTRONIC MONITOR PI	CONTACT:	1629 HWY ORMONE VOLUSIA	Y 40 and I-7 D BEACH F	75				ID1: ID2: STATUS:	64851 85175 FACI	17543 543.00 LITY OPEN		
5 F - FIBERGLASS CLAD STEEL 5 K - AST CONTAINMENT 5 L - COMPARTMENTED 5 M - SPILL CONTAINMENT BUCKET 5 P - LEVEL GAUGES/ALARMS 5 R - DOUBLE WALL - TANK JACKET PIPING INFORMATION TANK ID: 5 C - FIBERGLASS 5 F - DOUBLE WALL 5 C - FIBERGLASS 5 F - DOUBLE WALL 5 C - FIBERGLASS 5 F - DOUBLE WALL 5 J - PRESSURIZED PIPING SYSTEM 5 K - DISPENSER LINERS 5 M - DOUBLE WALL - PIPE JACKET MONITORING INFORMATION TANK ID: 5 1 - CONTINUOUS ELECTRONIC SENSING 5 2 - VISUAL INSPECT PIPE SUMPS 5 3 - ELECTRONIC MONITOR PIPE SUMPS 5 3 - ELECTRONIC MONITOR PIPE SUMPS 5 4 - VISUAL INSPECT DISPENSER LINERS 5 4 - VISUAL INSPECT DISPENSER LINERS 5 F - MONITOR DBL WALL TANK SPACE 5 H - MECHANICAL LINE LEAK DETECTOR 5	PLACE: TYPE:	FL DEP										
5 C - FIBERGLASS 5 F - DOUBLE WALL 5 J - PRESSURIZED PIPING SYSTEM 5 K - DISPENSER LINERS 5 M - DOUBLE WALL - PIPE JACKET MONITORING INFORMATION TANK ID: 5 1 - CONTINUOUS ELECTRONIC SENSING 5 2 - VISUAL INSPECT PIPE SUMPS 5 3 - ELECTRONIC MONTOR PIPE SUMPS 5 4 - VISUAL INSPECT DISPENSER LINERS 5 F - MONITOR DBL WALL TANK SPACE 5 F - MONITOR DBL WALL TANK SPACE 5 K - MONITOR DBL WALL PIPE SPACE	5 5 5 5 5 5			F - F K - A L - C M - S P - L	IBERO AST CO COMPA SPILL EVEL	GLASS CLAD ONTAINMEN ARTMENTED CONTAINME GAUGES/AL	STEEL Г NT BUCKET ARMS					
5 C - FIBERGLASS 5 F - DOUBLE WALL 5 J - PRESSURIZED PIPING SYSTEM 5 K - DISPENSER LINERS 5 M - DOUBLE WALL - PIPE JACKET MONITORING INFORMATION TANK ID: 5 1 - CONTINUOUS ELECTRONIC SENSING 5 2 - VISUAL INSPECT PIPE SUMPS 5 3 - ELECTRONIC MONTOR PIPE SUMPS 5 4 - VISUAL INSPECT DISPENSER LINERS 5 F - MONITOR DBL WALL TANK SPACE 5 F - MONITOR DBL WALL TANK SPACE 5 K - MONITOR DBL WALL PIPE SPACE	PIPING INF	ORMATIC	<u>N</u>									
51 - CONTINUOUS ELECTRONIC SENSING52 - VISUAL INSPECT PIPE SUMPS53 - ELECTRONIC MONITOR PIPE SUMPS54 - VISUAL INSPECT DISPENSER LINERS5F - MONITOR DBL WALL TANK SPACE5H - MECHANICAL LINE LEAK DETECTOR5K - MONITOR DBL WALL PIPE SPACE	5 5 5 5			C - F F - D J - Pl K - I	IBER(OUBI RESSU DISPEN	GLASS LE WALL JRIZED PIPIN NSER LINERS						
 5 1 - CONTINUOUS ELECTRONIC SENSING 5 2 - VISUAL INSPECT PIPE SUMPS 5 3 - ELECTRONIC MONITOR PIPE SUMPS 5 4 - VISUAL INSPECT DISPENSER LINERS 5 F - MONITOR DBL WALL TANK SPACE 5 H - MECHANICAL LINE LEAK DETECTOR 5 K - MONITOR DBL WALL PIPE SPACE 	MONITORI	NG INFOR	MATION									
	5 5 5 5 5 5 5 5 5 5	L - AU1	TOMATIC 1	1 - C 2 - V 3 - E 4 - V F - M H - M K - N	ONTII ISUAI LECTI ISUAI IONIT IONIT IECHI IONIT	NUOUS ELEC LINSPECT PII RONIC MONI LINSPECT D OR DBL WAI ANICAL LINE OR DBL WAI	PE SUMPS TOR PIPE SUMP ISPENSER LINE L TANK SPACE LEAK DETECT	S RS				

Target Property:	STATE ROAD 40 ORMOND BEACH FL 32174		JOB: 01-11-	0047-301
		UST		
SEARCH ID: 19	DIST/DIR: 0.02 NW	ELEVATION:	20	MAP ID: 5
NAME: SUNRISE FOOD MA ADDRESS: 1629 HWY 40 and I- ORMOND BEACH I VOLUSIA CONTACT: ANGELICA RYAN SOURCE: FL DEP	75	REV: ID1: ID2: STATUS: PHONE:	7/6/11 648517543 8517543.00 OPEN (321) 690-0807	
SITE INFORMATION				
TOTAL NUMBER OF TANKS:	4			
FACILITY TYPE: DEP CO:	A - RETAIL STATION N			
TANK INFORMATION				
TANK ID:	2 TANK	STATUS:	OPEN N	
TVI: INSTALLED:	TANK 01-JUL-1982	DEP CO: STAT DATE:	N 01-DEC-2009	
TK STAT:	B - REMOVED			
CAPACITY(GAL): CONTENT:	10000 B - UNLEADED GAS			
PLACE: TYPE:	UNDERGROUND A - RETAIL STATION			
TANK ID: TVI:	3 TANK	STATUS: DEP CO:	OPEN N	
INSTALLED:	01-JUL-1982	STAT DATE:	01-DEC-2009	
TK STAT: CAPACITY(GAL):	B - REMOVED 10000			
CONTENT:	B - UNLEADED GAS			
PLACE: TYPE:	UNDERGROUND A - RETAIL STATION			
TANK ID:	4	STATUS:	OPEN	
TVI: INSTALLED:	TANK 01-JUL-1982	DEP CO: STAT DATE:	N 01-DEC-2009	
TK STAT:	B - REMOVED			
CAPACITY(GAL):	10000			
CONTENT: PLACE:	B - UNLEADED GAS UNDERGROUND			
TYPE:	A - RETAIL STATION			
TANK ID:	5	STATUS:	OPEN	
TVI: INSTALLED:	TANK 01-OCT-2009	DEP CO: STAT DATE:	N 01-DEC-2009	
TK STAT:	U - IN SERVICE			
CAPACITY(GAL):	22000			
CONTENT: PLACE:	B - UNLEADED GAS UNDERGROUND			
		- (Continued on ne:	xt page -

TANK ID: DESCRIPTION: 5 C - FIBERGLASS 5 F - DOUBLE WALL 5 J - PRESSURIZED PIPING SYSTEM 5 K - DISPENSER LINERS 5 M - DOUBLE WALL - PIPE JACKET MONITORING INFORMATION DESCRIPTION: 5 1 - CONTINUOUS ELECTRONIC SENSING 5 2 - VISUAL INSPECT PIPE SUMPS 5 3 - ELECTRONIC MITOR PIPE SUMPS 5 4 - VISUAL INSPECT DISPENSER LINERS 5 F - MONITOR DBL WALL TANK SPACE 5 H - MECHANICAL LINE LEAK DETECTOR 5 K - MONITOR DBL WALL PIPE SPACE					UST			
ADDRESS: 1629 HWY 40 and 1-75 ORMOND BEACH FL 32174 ID2: 648517543 VOLUSIA VOLUSIA ID2: 8517543.00 VOLUSIA STATUS: OPEN CONTACT: ANCELICA RYAN PHONE: (321) 690-0807 SOURCE: FL DEP A - RETAIL STATION Status: Status: 5 A - BALL CHECK VALVE F F FEBERGLASS CLAD STEEL Status: Status:	SEARCH	ID: 19	DIST/DIR:	0.02 NW	ELEVATION:	20	MAP ID:	5
TYPE: A - RETAIL STATION 5 A - BALL CHECK VALVE 5 F - FIBERGLASS CLAD STEEL 5 K - AST CONTAINMENT 5 L - COMPARTMENTED 5 M - SPILL CONTAINMENT BUCKET 5 P - LEVEL GAUGES/ALARMS 7 P - LEVEL GAUGES/ALARMS 7 R - DOUBLE WALL - TANK JACKET PIPING INFORMATION ESCRIPTION: 7 C - FIBERGLASS 5 F - DOUBLE WALL 5 C - FIBERGLASS 5 F - DOUBLE WALL 5 C - FIBERGLASS 5 F - DOUBLE WALL 5 J - PRESSURIZED PIPING SYSTEM 5 K - DISPENSER LINERS 5 M - DOUBLE WALL 5 M - DOUBLE WALL - PIPE JACKET MONITORING INFORMATION EACHITION: 5 1 - CONTINUOUS ELECTRONIC SENSING 5 2 - VISUAL INSPECT PIPE SUMPS 5 3 - ELECTRONIC MONITOR PIPE SUMPS 5 4 - VISUAL INSPECT DISPENSER LINERS 5 4 - VISUAL INSPECT TOR 5 F - MONITOR DBL WALL TANK SPACE	ADDRESS: CONTACT:	1629 HWY 40 and I- ORMOND BEACH VOLUSIA ANGELICA RYAN	-75		ID1: ID2: STATUS:	648517543 8517543.00 OPEN		
5 F - FIBERGLASS CLAD STEEL 5 K - AST CONTAINMENT 5 L - COMPARTMENTED 5 M - SPILL CONTAINMENT BUCKET 5 P - LEVEL GAUGES/ALARMS 5 R - DOUBLE WALL - TANK JACKET PIPING INFORMATION TANK ID: 5 C - FIBERGLASS 5 F - DOUBLE WALL 5 C - FIBERGLASS 5 F - DOUBLE WALL 5 C - FIBERGLASS 5 F - DOUBLE WALL 5 J - PRESSURIZED PIPING SYSTEM 5 J - PRESSURIZED PIPING SYSTEM 5 M - DOUBLE WALL - PIPE JACKET MONITORING INFORMATION TANK ID: DESCRIPTION: 5 M - DOUBLE WALL - PIPE JACKET MONITOR INFORMATION TANK ID: DESCRIPTION: 5 1 - CONTINUOUS ELECTRONIC SENSING 5 2 - VISUAL INSPECT PIPE SUMPS 5 3 - ELECTRONIC MONITOR PIPE SUMPS 5 4 - VISUAL INSPECT DISPENSER LINERS 5 F		FL DEF	A - RETA	IL STATION				
5 C - FIBERGLASS 5 F - DOUBLE WALL 5 J - PRESSURIZED PIPING SYSTEM 5 K - DISPENSER LINERS 5 M - DOUBLE WALL - PIPE JACKET MONITORING INFORMATION TANK ID: 5 1 CONTINUOUS ELECTRONIC SENSING 5 2 - VISUAL INSPECT PIPE SUMPS 5 3 - ELECTRONIC MONITOR PIPE SUMPS 5 4 - VISUAL INSPECT DISPENSER LINERS 5 F - MONITOR DBL WALL TANK SPACE 5 H - MECHANICAL LINE LEAK DETECTOR 5 K - MONITOR DBL WALL PIPE SPACE	5 5 5 5 5 5		F - FIBER K - AST C L - COMF M - SPILI P - LEVEI	GLASS CLAD ST ONTAINMENT ARTMENTED CONTAINMENT GAUGES/ALAR	`BUCKET MS			
5 C - FIBERGLASS 5 F - DOUBLE WALL 5 J - PRESSURIZED PIPING SYSTEM 5 K - DISPENSER LINERS 5 M - DOUBLE WALL - PIPE JACKET MONITORING INFORMATION TANK ID: 5 1 - CONTINUOUS ELECTRONIC SENSING 5 2 - VISUAL INSPECT PIPE SUMPS 5 3 - ELECTRONIC MONITOR PIPE SUMPS 5 4 - VISUAL INSPECT DISPENSER LINERS 5 5 5 4 - VISUAL INSPECT DISPENSER LINERS 5 F - MONITOR DBL WALL TANK SPACE 5 H - MECHANICAL LINE LEAK DETECTOR 5 K - MONITOR DBL WALL PIPE SPACE	PIPING INF	ORMATION						
51 - CONTINUOUS ELECTRONIC SENSING52 - VISUAL INSPECT PIPE SUMPS53 - ELECTRONIC MONITOR PIPE SUMPS54 - VISUAL INSPECT DISPENSER LINERS5F - MONITOR DBL WALL TANK SPACE5H - MECHANICAL LINE LEAK DETECTOR5K - MONITOR DBL WALL PIPE SPACE	5 5 5 5		C - FIBER F - DOUB J - PRESS K - DISPE	GLASS LE WALL URIZED PIPING S NSER LINERS				
5I - CONTINUOUS ELECTRONIC SENSING52 - VISUAL INSPECT PIPE SUMPS53 - ELECTRONIC MONITOR PIPE SUMPS54 - VISUAL INSPECT DISPENSER LINERS5F - MONITOR DBL WALL TANK SPACE5H - MECHANICAL LINE LEAK DETECTOR5K - MONITOR DBL WALL PIPE SPACE	MONITORI	NG INFORMATION	I					
	5 5 5 5 5 5 5 5 5 5	L - AUTOMATIC	1 - CONT 2 - VISUA 3 - ELECT 4 - VISUA F - MONT H - MECH K - MONT	NUOUS ELECTR L INSPECT PIPE RONIC MONITO L INSPECT DISF FOR DBL WALL IANICAL LINE LI TOR DBL WALL	SUMPS R PIPE SUMPS PENSER LINERS TANK SPACE EAK DETECTOR			

Target Property:	STATE ROAD 40 ORMOND BEACH FL 32174		JOB: 01-11	-0047-301	
	R	CRAGN			
SEARCH ID: 3	DIST/DIR: 0.02 NW	ELEVATION:	20	MAP ID:	5
NAME: CHEVRON STATIC ADDRESS: 1629 SR 40 ORMOND BEACH VOLUSIA CONTACT: SOURCE: EPA		REV: ID1: ID2: STATUS: PHONE:	4/22/11 FLD984210187 SGN		
<u>SITE INFORMATION</u>					
CONTACT INFORMATION:	JUDY MCCOURT PO BOX 1706 ATLANTA CA 303010				
PHONE:	4049844135				
UNIVERSE INFORMATION:					
NAIC INFORMATION					
VIOLATION INFORMATION:					

Target Property:	STATE ROAD ORMOND BEA			JOB: 01-1	1-0047-301	
			SPILLS			
SEARCH ID: 10	DIST/DIR:	0.02 NW	ELEVATION:	20	MAP ID:	6
NAME: JIFFY FOOD STOR ADDRESS: 1999 SR 40 and TYN ORMOND BEACH VOLUSIA CONTACT: HERMAN WOOD SOURCE:			REV: ID1: ID2: STATUS: PHONE:	10/6/03 648517451 8517451 CLOSED		
SITE INFORMATION						
OPERATOR: NAME UPDATED: ADDR UPDATED:		WOOD FOODS	, INC.			
BAD ADDR INDICATOR: CLEAN UP STATUS: CLEANUP STATUS DATE: RANK:	N RA - RA O 02-07-2002 1337					
RP ID: RP ROLE: RP BEGIN: NAME:	155 BUCK	WOOD FOODS				
PHONE:	(904) 672-7	7725				
DISCHARGE INFORMATION						
DISCHARGE DATE: COMBINED: SCORE DATE: DRINK WELLS AFFECTED: SOIL AFFECTED: G WATER AFFECTED:	04-13-1999 03-08-2001 Y Y		POLLUTANT: SCORE: GAL DISCHARGED: MONITORING WELLS: S WATER AFFECTED: CLEANUP ELIG:	D - VEHICUL 71 0 I - INELIGIBL		
DISCHARGE DATE: COMBINED: SCORE DATE:	04-13-1999		POLLUTANT: SCORE: GAL DISCHARGED:	B - UNLEADE 71 0	ED GAS	
DRINK WELLS AFFECTED: SOIL AFFECTED: G WATER AFFECTED:	Y Y		MONITORING WELLS: S WATER AFFECTED: CLEANUP ELIG:	I - INELIGIBL	E	
CLEANUP REQUIRED: WORK STATUS: INFO SOURCE: OTHER SOURCE: SITE MANAGER: MANAGER END DATE: TANK OFFICE:	ACTIVE D - DISCH FUGLER_:	IUP REQUIRED ARGE NOTIFIC / /OLUSIA COUN	CATION			
<u>SRC</u>						
ACTION TYPE: REVIEW DATE: COMPLETION DATE: COMPLETION STATUS:	-		SUBMIT DATE: ISSUE DATE:			
COMPLETION STATUS: COMME	-		- (Continued on 1	next page -	

Target Property:	STATE ROAD 40 ORMOND BEACH FL 32174	JO	B: 0	1-11-0047-301	
		SPILLS			
SEARCH ID: 10	DIST/DIR: 0.02 NW	ELEVATION: 20		MAP ID:	6
NAME: JIFFY FOOD STOR ADDRESS: 1999 SR 40 and TYI ORMOND BEACH VOLUSIA CONTACT: HERMAN WOOD SOURCE:		ID1: 6 ID2: 8	0/6/03 54851745 3517451 CLOSED		
<u>SA</u>					
ID NUMBER: COMPLETION DATE: ACTUAL COST:	66817	CLEANUP RESP: PAYMENT DATE:	-		
<u>RA</u>					
TASK ID NUMBER: ACTUAL COST: F ELIGIBILITY TYPE:	-	CLEANUP RESP: YEARS TO COMP:	-		
RAP					
TASK ID NUMBER: LAST ORDER APPROVED: PAYMENT DATE:		CLEANUP RESP: ACTUAL COMPLETION: ACTUAL COST:	-		
<u>SR</u>					
ID NUMBER: ORAL DATE:		CLEANUP RESP: WRITTEN DATE:	-		
FREE PROD REMOVAL: TONNAGE REMOVED:		SOIL REMOVAL: TREATMENT:			
OTHER TREATMENT: COMPLETION DATE:		PAYMENT DATE:			
ACTUAL COST: SR ALTERNATE PROCEDURE SR ALTERNATE PROCEDURE SR ALTERNATE PROCEDURE SR ALTERNATE PROCEDURE	C STATUS: C STATUS DATE:				

Target Property:	ORMOND BEACH FL 32174		JOB: 01-11-		
		UST			
SEARCH ID: 15	DIST/DIR: 0.02 NW	ELEVATION:	20	MAP ID:	6
NAME: JIFFY FOOD STORE ADDRESS: 1999 SR 40 and TYMI ORMOND BEACH FI VOLUSIA CONTACT: HERMAN WOOD SOURCE: FL DEP	ER CREEK	REV: ID1: ID2: STATUS: PHONE:	7/6/11 648517451 8517451.00 CLOSED (904) 672-7725		
<u>SITE INFORMATION</u>					
TOTAL NUMBER OF TANKS:	2				
FACILITY TYPE: DEP CO:	A - RETAIL STATION N				
TANK INFORMATION					
TANK ID: TVI: INSTALLED:	1 TANK 01-JUN-1976	STATUS: DEP CO: STAT DATE:	CLOSED N 19-APR-1999		
TK STAT: CAPACITY(GAL): CONTENT: PLACE: TYPE:	B - REMOVED 6000 B - UNLEADED GAS UNDERGROUND A - RETAIL STATION				
TANK ID: TVI: INSTALLED:	2 TANK 01-JUN-1976	STATUS: DEP CO: STAT DATE:	CLOSED N 19-APR-1999		
TK STAT: CAPACITY(GAL): CONTENT: PLACE: TYPE:	B - REMOVED 6000 B - UNLEADED GAS UNDERGROUND A - RETAIL STATION				

I al get I l'oper e j'	ATE ROAD 40 MOND BEAC			JOB:	01-11-0047-301	
			LUST			
SEARCH ID: 26 D	IST/DIR: 0.	02 NW	ELEVATION:	20	MAP ID:	6
NAME: JIFFY FOOD STORE 1894 ADDRESS: 1999 SR 40 and TYMER C ORMOND BEACH FL 321 VOLUSIA CONTACT: SOURCE: FL DEP	REEK		REV: ID1: ID2: STATUS: PHONE:		7451	
DISCHARGE INFORMATION						
DISCHARGE DATE: COMBINED: SCORE: SCORE DATE: CLEANUP REQUIRED: WORK STATUS: DISCHARGE CLEANUP STATUS: INFO SOURCE: OTHER SOURCE: SITE MANAGER END DATE: TANK OFFICE: POLLUTANT: GALLONS DISCHARGED: DRINK WELLS AFFECTED: MONITORING WELLS: SOIL AFFECTED: G WATER AFFECTED: G WATER AFFECTED: OTHER DESCRIPTION: POLLUTANT: GALLONS DISCHARGED: DRINK WELLS AFFECTED: G WATER AFFECTED: SWATER AFFECTED: SOIL AFFECTED: SOIL AFFECTED: SOIL AFFECTED: SOIL AFFECTED: MONITORING WELLS: SOIL AFFECTED: SWATER AFFECTED: G WATER AFFECTED: G WATER AFFECTED: G WATER AFFECTED: G WATER AFFECTED: G WATER AFFECTED: G WATER AFFECTED: OTHER DESCRIPTION:	D - DISCHAF FUGLER_J 10/23/2003	COMPLETE RGE NOTIFICATION LUSIA CNTY EN LAR DIESEL	DN VIRONMENTAL MGMT			
UST INFORMATION						
TOTAL NUMBER OF TANKS:	2					
FACILITY TYPE: DEP CO:	A - RETAIL S N	STATION				
TANK INFORMATION						
TANK ID: TVI: INSTALLED:	1 TANK 01-JUN-1976	D	TATUS: EP CO: TAT DATE:	Ν	DSED APR-1999	
TK STAT: CAPACITY(GAL): CONTENT: PLACE:	B - REMOVE 6000 B - UNLEAD UNDERGRO	ED GAS				
			- (Continue	ed on next page -	

Target Property:	STATE ROAD 40 ORMOND BEACH FL 32174		JOB: 01-11-0047-301	
		LUST		
SEARCH ID: 26	DIST/DIR: 0.02 NW	ELEVATION:	20 MAP ID:	6
NAME: JIFFY FOOD STOR ADDRESS: 1999 SR 40 and TYI ORMOND BEACH VOLUSIA CONTACT: SOURCE: FL DEP		REV: ID1: ID2: STATUS: PHONE:	7/6/11 648517451 8517451.00 FACILITY CLOSED (904) 672-7725	
ТҮРЕ:	A - RETAIL STATION			
TYPE: TANK ID: TVI: INSTALLED: TK STAT: CAPACITY(GAL): CONTENT: PLACE: TYPE:	A - RETAIL STATION 2 TANK 01-JUN-1976 B - REMOVED 6000 B - UNLEADED GAS UNDERGROUND A - RETAIL STATION 3	STATUS: DEP CO: STAT DATE:	CLOSED N 19-APR-1999	

Target Property:	STATE ROAD 40 ORMOND BEACH FL 32174		JOB:	01-11-0047-301						
RCRAGN										
SEARCH ID: 1	DIST/DIR: 0.03 SE	ELEVATION:	20	MAP ID:	7					
NAME: AMOCO SERVICE ADDRESS: 1628 SR 40 ORMOND BEACH VOLUSIA CONTACT: SOURCE: EPA		REV: ID1: ID2: STATUS: PHONE:	7/11/11 FLD984 SGN							
SITE INFORMATION										
CONTACT INFORMATION:	ROBERT TALLANT 1628 S RD 40 ORMOND BEACH FL 327040									
PHONE:	9046726462									
UNIVERSE INFORMATION:										
NAIC INFORMATION										
VIOLATION INFORMATION:										

i i gov i ropervji	STATE ROAD RMOND BEA			JOB:	01-11-0047-301	
			LUST			
SEARCH ID: 30	DIST/DIR:	0.03 SE	ELEVATION:	20	MAP ID:	7
NAME: SUNSHINE FOOD MA ADDRESS: 1628 SR 40 ORMOND BEACH FL VOLUSIA CONTACT: SOURCE: FL DEP			REV: ID1: ID2: STATU PHON	85172 S: FACI	l 17258 258.00 LITY OPEN 672-6564	
<u>SITE INFORMATION</u>						
OPERATOR: NAME UPDATED: ADDR UPDATED: BAD ADDR INDICATOR:	COSME B 08/12/200 10/16/200					
RP ID: RP ROLE: RP BEGIN: NAME:	08/12/2004 MONICA	INVESTMENT G POINT DR	ROUP INC			
PHONE:	(407)631-0)245				
DISCHARGE INFORMATION						
DISCHARGE DATE: COMBINED:	12/05/198	8				
SCORE: SCORE DATE:	76 12/10/2010	n				
CLEANUP REQUIRED:		NUP REQUIRED				
WORK STATUS:	INACTIVI	-				
DISCHARGE CLEANUP STATUS:		ONGOING				
INFO SOURCE:	E - EDI					
OTHER SOURCE: SITE MANAGER: MANAGER END DATE:	MATRAI_	G				
TANK OFFICE:	PCLP64 -	VOLUSIA CNTY	ENVIRONMENTAL MO	GMT		
POLLUTANT: GALLONS DISCHARGED:	P - GENEI	RIC GASOLINE				
DRINK WELLS AFFECTED:	0					
MONITORING WELLS: SOIL AFFECTED:	YES					
SOIL AFFECTED: S WATER AFFECTED:	YES NO					
G WATER AFFECTED: OTHER DESCRIPTION:	YES					
APPLICATION RECD:	12/8/1988					
ELIGIBILITY STATUS:	E 2/5/1001					
ELIGIBILITY DATE: LETTER OF INTENT:	3/5/1991 12/08/198	8				
ELIG LETTER SENT:	03/05/199					
REDETERMINED:	N					
INSPECTION DATE:	04/05/198	9				
DEDUCTIBLE AMOUNT: DED BAID TO DATE:	0					
DED PAID TO DATE: CO PAY AMOUNT:	U					
CO-PAID PAID TO DATE:	0					
-						

Target Property:	STATE ROAD 40 ORMOND BEACH FL 32174		JOB: 01-11-0047	7-301
		LUST		
SEARCH ID: 30	DIST/DIR: 0.03 SE	ELEVATION:	20 MA	PID: 7
NAME: SUNSHINE FOOD M ADDRESS: 1628 SR 40 ORMOND BEACH F VOLUSIA CONTACT: SOURCE: FL DEP		REV: ID1: ID2: STATUS: PHONE:	7/6/11 648517258 8517258.00 FACILITY OPEN (386) 672-6564	
CAP AMOUNT:				
UST INFORMATION				
TOTAL NUMBER OF TANKS:	8			
FACILITY TYPE: DEP CO:	A - RETAIL STATION N			
TANK INFORMATION				
TANK ID:	1	STATUS:	OPEN	
TVI: INSTALLED:	TANK 01-AUG-1967	DEP CO: STAT DATE:	N 30-NOV-1989	
TK STAT: CAPACITY(GAL): CONTENT: PLACE: TYPE:	B - REMOVED 6000 A - LEADED GAS UNDERGROUND A - RETAIL STATION			
TANK ID:	2	STATUS:	OPEN	
TVI: INSTALLED:	TANK 01-AUG-1967	DEP CO: STAT DATE:	N 30-NOV-1989	
TK STAT: CAPACITY(GAL): CONTENT: PLACE: TYPE:	B - REMOVED 6000 B - UNLEADED GAS UNDERGROUND A - RETAIL STATION			
TANK ID: TVI: INSTALLED:	3 TANK 01-AUG-1967	STATUS: DEP CO: STAT DATE:	OPEN N 30-NOV-1989	
TK STAT: CAPACITY(GAL): CONTENT: PLACE: TYPE:	B - REMOVED 6000 B - UNLEADED GAS UNDERGROUND A - RETAIL STATION			
TANK ID: TVI: INSTALLED:	4 TANK 01-AUG-1967	STATUS: DEP CO: STAT DATE:	OPEN N 30-NOV-1989	
TK STAT: CAPACITY(GAL): CONTENT:	B - REMOVED 6000 B - UNLEADED GAS			
		- (Continued on next pa	1ge -

Target Property:	STATE ROAD 40 ORMOND BEACH FL 32174		JOB: 01-11-0047-301
		LUST	
SEARCH ID: 30	DIST/DIR: 0.03 SE	ELEVATION:	20 MAP ID: 7
NAME: SUNSHINE FOOD ADDRESS: 1628 SR 40 ORMOND BEACH VOLUSIA CONTACT: SOURCE: FL DEP		REV: ID1: ID2: STATUS: PHONE:	7/6/11 648517258 8517258.00 FACILITY OPEN (386) 672-6564
PLACE: TYPE:	UNDERGROUND A - RETAIL STATION		
TANK ID: TVI: INSTALLED:	5 TANK 01-NOV-1989	STATUS: DEP CO: STAT DATE:	OPEN N 27-NOV-2006
TK STAT: CAPACITY(GAL): CONTENT: PLACE: TYPE:	B - REMOVED 10000 B - UNLEADED GAS UNDERGROUND A - RETAIL STATION		
TANK ID: TVI: INSTALLED:	6 TANK 01-NOV-1989	STATUS: DEP CO: STAT DATE:	OPEN N 27-NOV-2006
TK STAT: CAPACITY(GAL): CONTENT: PLACE: TYPE:	B - REMOVED 10000 B - UNLEADED GAS UNDERGROUND A - RETAIL STATION		
TANK ID: TVI: INSTALLED:	7 TANK 01-NOV-1989	STATUS: DEP CO: STAT DATE:	OPEN N 27-NOV-2006
TK STAT: CAPACITY(GAL): CONTENT: PLACE: TYPE:	B - REMOVED 10000 B - UNLEADED GAS UNDERGROUND A - RETAIL STATION		
TANK ID: TVI: INSTALLED:	8 TANK 01-NOV-2006	STATUS: DEP CO: STAT DATE:	OPEN N 01-NOV-2006
TK STAT: CAPACITY(GAL): CONTENT: PLACE: TYPE:	U - IN SERVICE 22000 B - UNLEADED GAS UNDERGROUND A - RETAIL STATION		
8 8 8 8	F - FIBERGLASS CLAD ST L - COMPARTMENTED M - SPILL CONTAINMENT N - FLOW SHUT-OFF		
8	R - DOUBLE WALL - TAN		Continued on next page -

Target Property:	STATE ROAD ORMOND BEA			JOB:	01-11-0047-301					
LUST										
SEARCH ID: 30	DIST/DIR:	0.03 SE	ELEVATION:	20	MAP ID:	7				
NAME: SUNSHINE FOOD 1 ADDRESS: 1628 SR 40 ORMOND BEACH VOLUSIA CONTACT: SOURCE: FL DEP			REV: ID1: ID2: STATUS: PHONE:							
PIPING INFORMATION										
<u>TANK ID:</u> 8 8 8 8 8		GLASS	YSTEM							
MONITORING INFORMATION	[
TANK ID: 8 8 8 8 8 8 8 8 8 8 8 8 8 8 8 8 8 8 8	4 - VISUA F - MONIT	RONIC MONITOR L INSPECT DISPE COR DBL WALL T ANICAL LINE LE	INSER LINERS ANK SPACE							

Target Property:	STATE ROAD 40 ORMOND BEACH FL 32174		JOB: 01-11-0047-301	
		UST		
SEARCH ID: 20	DIST/DIR: 0.03 SE	ELEVATION:	20 MAP ID:	7
NAME: SUNSHINE FOOD M ADDRESS: 1628 SR 40 ORMOND BEACH 1 VOLUSIA CONTACT: MIKE SHAH OR JO SOURCE: FL DEP	FL 32074	REV: ID1: ID2: STATUS: PHONE:	7/6/11 648517258 8517258.00 OPEN (407) 631-0245	
SITE INFORMATION				
TOTAL NUMBER OF TANKS:	8			
FACILITY TYPE: DEP CO:	A - RETAIL STATION N			
TANK INFORMATION				
TANK ID: TVI:	1 TANK	STATUS: DEP CO:	OPEN N	
TVI: INSTALLED:	1ANK 01-AUG-1967	DEP CO: STAT DATE:	N 30-NOV-1989	
TK STAT:	B - REMOVED			
CAPACITY(GAL): CONTENT:	6000 A - LEADED GAS			
PLACE: TYPE:	UNDERGROUND A - RETAIL STATION			
IIFE:	A - RETAIL STATION			
TANK ID:	2	STATUS:	OPEN	
TVI: INSTALLED:	TANK 01-AUG-1967	DEP CO: STAT DATE:	N 30-NOV-1989	
TK STAT:	B - REMOVED			
CAPACITY(GAL):	6000			
CONTENT: PLACE:	B - UNLEADED GAS UNDERGROUND			
TYPE:	A - RETAIL STATION			
	2		ODEN	
TANK ID: TVI:	3 TANK	STATUS: DEP CO:	OPEN N	
INSTALLED:	01-AUG-1967	STAT DATE:	30-NOV-1989	
TK STAT:	B - REMOVED			
CAPACITY(GAL):	6000 B. LINI EADED GAS			
CONTENT: PLACE:	B - UNLEADED GAS UNDERGROUND			
TYPE:	A - RETAIL STATION			
TANK ID:	4	STATUS:	OPEN	
TVI:	TANK	DEP CO:	Ν	
INSTALLED:	01-AUG-1967	STAT DATE:	30-NOV-1989	
TK STAT:	B - REMOVED			
CAPACITY(GAL): CONTENT:	6000 B - UNLEADED GAS			
PLACE:	UNDERGROUND			
		- 1	Continued on next page -	

Target Propert	ORMOND BEACH FL 3217			
		UST		
SEARCH ID: 20	DIST/DIR: 0.03 SE	ELEVATION:	20	MAP ID: 7
ADDRESS: 1628 SR 40	OOD MART 204 ACH FL 32074 OR JOE FIELDS	REV: ID1: ID2: STATUS: PHONE:	7/6/11 648517258 8517258.00 OPEN (407) 631-0245	
ТҮРЕ:	A - RETAIL STATION			
TANK ID: TVI: INSTALLED: TK STAT: CAPACITY(GAL): CONTENT: PLACE:	5 TANK 01-NOV-1989 B - REMOVED 10000 B - UNLEADED GAS UNDERGROUND	STATUS: DEP CO: STAT DATE:	OPEN N 27-NOV-2006	
TYPE:	A - RETAIL STATION			
TANK ID: TVI: INSTALLED:	6 TANK 01-NOV-1989	STATUS: DEP CO: STAT DATE:	OPEN N 27-NOV-2006	
TK STAT: CAPACITY(GAL): CONTENT: PLACE: TYPE:	B - REMOVED 10000 B - UNLEADED GAS UNDERGROUND A - RETAIL STATION			
TANK ID: TVI: INSTALLED:	7 TANK 01-NOV-1989	STATUS: DEP CO: STAT DATE:	OPEN N 27-NOV-2006	
TK STAT: CAPACITY(GAL): CONTENT: PLACE: TYPE:	B - REMOVED 10000 B - UNLEADED GAS UNDERGROUND A - RETAIL STATION			
TANK ID: TVI: INSTALLED:	8 TANK 01-NOV-2006	STATUS: DEP CO: STAT DATE:	OPEN N 01-NOV-2006	
TK STAT: CAPACITY(GAL): CONTENT: PLACE: TYPE:	U - IN SERVICE 22000 B - UNLEADED GAS UNDERGROUND A - RETAIL STATION			
8 8 8 8 8	F - FIBERGLASS CLAD S L - COMPARTMENTED M - SPILL CONTAINMEN N - FLOW SHUT-OFF R - DOUBLE WALL - TA	NT BUCKET		
		- 1	Continued on nex	rt nage -

		,	JENIOND DEA	0 40 ACH FL 32174		JOB: 01-11	-0047-301		
UST									
SEARCH	ID: 20		DIST/DIR:	0.03 SE	ELEVATION:	20	MAP ID:	7	
CONTACT:	1628 SR 40 ORMOND VOLUSIA	BEACH FI	2 32074		REV: ID1: ID2: STATUS: PHONE:	7/6/11 648517258 8517258.00 OPEN (407) 631-0245			
PIPING INF	ORMATIO	<u>N</u>							
ANK ID:			J - PRESS		YSTEM				
MONITORI	NG INFORI	MATION							
ANK ID:	K - MON	NITOR DBI	4 - VISUA F - MONI	IRONIC MONITOR AL INSPECT DISPE TOR DBL WALL T. HANICAL LINE LEA	INSER LINERS ANK SPACE				

Target Property:	STATE ROAD 40 ORMOND BEACH FL 32174		JOB: 01-11-	0047-301	
		UST			
SEARCH ID: 25	DIST/DIR: 0.03 SE	ELEVATION:	24	MAP ID:	8
NAME: RACETRAC 332 ADDRESS: 1670 W GRANADA ORMOND BEACH I VOLUSIA CONTACT: MAX MCBRAYER/ SOURCE: FL DEP	FL 32174	REV: ID1: ID2: STATUS: PHONE:	7/6/11 649812188 9812188.00 OPEN (404) 227-0835		
SITE INFORMATION					
TOTAL NUMBER OF TANKS:	3				
FACILITY TYPE: DEP CO:	C - FUEL USER/NON-RET/ N	AIL			
TANK INFORMATION					
TANK ID: TVI: INSTALLED:	1 TANK 01-JUN-2010	STATUS: DEP CO: STAT DATE:	OPEN N 01-JUL-2010		
TK STAT: CAPACITY(GAL): CONTENT: PLACE: TYPE:	U - IN SERVICE 20000 B - UNLEADED GAS UNDERGROUND C - FUEL USER/NON-RETA	AIL			
TANK ID: TVI: INSTALLED:	2 TANK 01-JUN-2010	STATUS: DEP CO: STAT DATE:	OPEN N 01-JUL-2010		
TK STAT: CAPACITY(GAL): CONTENT: PLACE: TYPE:	U - IN SERVICE 12000 B - UNLEADED GAS UNDERGROUND C - FUEL USER/NON-RETA	AIL			
TANK ID: TVI: INSTALLED:	3 TANK 01-JUN-2010	STATUS: DEP CO: STAT DATE:	OPEN N 01-JUL-2010		
TK STAT: CAPACITY(GAL): CONTENT: PLACE: TYPE:	U - IN SERVICE 12000 D - VEHICULAR DIESEL UNDERGROUND C - FUEL USER/NON-RETA	AIL			
1 1 1 1 1 1 2	A - BALL CHECK VALVE F - FIBERGLASS CLAD ST M - SPILL CONTAINMENT N - FLOW SHUT-OFF O - TIGHT FILL P - LEVEL GAUGES/ALAR R - DOUBLE WALL - TANI A - BALL CHECK VALVE	T BUCKET MS			
-	A BALL CHECK VALVE	- (Continued on ne	xt page -	

				UST				
SEARCH	ID: 25	DIST/DIR:	0.03 SE	ELEVA	TION:	24	MAP ID:	8
NAME: ADDRESS: CONTACT: SOURCE:	RACETRAC 332 1670 W GRANADA ORMOND BEACH VOLUSIA MAX MCBRAYER FL DEP	FL 32174	431.7600		REV: ID1: ID2: STATUS: PHONE:	7/6/11 649812188 9812188.00 OPEN (404) 227-0835		
2 2 2 2 2 3 3 3 3 3 3 3 3 3 3 3 3 3 3 3	<u>ORMATION</u>	M - SPILL N - FLOW O - TIGHT P - LEVEI R - DOUB A - BALL F - FIBER M - SPILL N - FLOW O - TIGHT P - LEVEI R - DOUB J - PRESS K - DISPE C - FIBER F - DOUB J - PRESS K - DISPE C - FIBER F - DOUB J - PRESS K - DISPE C - FIBER F - DOUB J - PRESS	GAUGES/ALARI LE WALL - TANK CHECK VALVE GLASS CLAD STI CONTAINMENT SHUT-OFF FILL GAUGES/ALARI LE WALL - TANK URIZED PIPING S NSER LINERS GLASS LE WALL JRIZED PIPING S NSER LINERS GLASS	BUCKET MS JACKET BUCKET MS JACKET YSTEM YSTEM				
MONITORI	NG INFORMATION	<u>1</u>						
TANK ID: 1 1 1 2 2 2 3 3 3 3	G - ELECTRONIO	4 - VISUA F - MONIT G - ELECT 2 - VISUA 4 - VISUA F - MONIT G - ELECT 2 - VISUA 4 - VISUA	L INSPECT PIPE S L INSPECT DISP OR DBL WALL 1 TONIC LINE LEA L INSPECT PIPE S OR DBL WALL 1 TONIC LINE LEA L INSPECT PIPE S L INSPECT DISP OR DBL WALL 1	ENSER LINERS ANK SPACE AK DETECTOR SUMPS ENSER LINERS ANK SPACE AK DETECTOR SUMPS ENSER LINERS	3			

Target Property:	STATE ROAD 40 ORMOND BEACH FL 32174		JOB: 01-11	-0047-301							
RCRAGN											
SEARCH ID: 4	DIST/DIR: 0.05 SE	ELEVATION:	20	MAP ID:	9						
NAME: NE CLEANERS ADDRESS: 1640 W GRANADA ORMOND BEACH VOLUSIA CONTACT: GOURCE: EPA	A BLVD FL 32174	REV: ID1: ID2: STATUS: PHONE:	7/11/11 FLR000094045 SGN								
ITE INFORMATION											
CONTACT INFORMATION:	NAEL HANNOUSH 1640 W GRANADA ORMOND BEACH FL 32174										
PHONE:	3866776572										
JNIVERSE INFORMATION:											
NAIC INFORMATION											
/IOLATION INFORMATION:											

Target Property:	STATE ROAD 40 ORMOND BEACH FL 32174		JOB: 01-	11-0047-301							
DRYCLEANER											
SEARCH ID: 33	DIST/DIR: 0.05 SE	ELEVATION:	20	MAP ID:	9						
NAME: NE CLEANERS ADDRESS: 1640 W GRANADA ORMOND BEACH VOLUSIA CONTACT: SOURCE: FL DEP		REV: ID1: ID2: STATUS: PHONE:	5/3/11 9811233 OPEN								
SITE INFORMATION											
FACILITY TYPE: TYPE DESCRIPTION: START DATE: OWNER ID: OWNER TYPE: OWNER NAME: ADDRESS: CONTACT: PHONE: FACILITY TYPE: TYPE DESCRIPTION:	1 - Drycleaner 3/19/2009 64484 ACCOUNT OWNER HANNOUSH, NAEL 1640 W GRANADA B ORMOND BEACH FI NAEL HANNOUSH (386)677-6572 1 - Drycleaner										
START DATE: OWNER ID: OWNER TYPE: OWNER NAME: ADDRESS:	3/19/2009 64484 PROPERTY OWNER HANNOUSH, NAEL 1640 W GRANADA B ORMOND BEACH FI										
CONTACT: PHONE:	NAEL HANNOUSH (386)677-6572										

Target Property:	STATE ROAD 40 ORMOND BEACH FL 32174		JOB: 01-11-	0047-301	
	RC	CRANLR			
SEARCH ID: 8	DIST/DIR: 0.05 NW	ELEVATION:	22	MAP ID:	10
NAME: WAL MART 613 ADDRESS: 1521 W GRANADA ORMOND BEACH VOLUSIA CONTACT: DAN ERWIN SOURCE: EPA		REV: ID1: ID2: STATUS: PHONE:	6/6/06 FL0001007228 NLR 9046722104		
SITE INFORMATION					
CONTACT INFORMATION:	DAN ERWIN DEPT 8013 BENTONVILLE AR 727160				
PHONE:	9046722104				
UNIVERSE INFORMATION:					
NAIC INFORMATION					
ENFORCEMENT INFORMATI					

Target Property:	STATE ROAD 40
	ORMOND BEACH FL 32174

IF

JOB: 01-11-0047-301

			R	CRAGN			
SEARCH ID:	5	DIST/DIR:	0.05 NW	ELEVATION:	22	MAP ID:	10
ADDRESS: 152 OR	L-MART SUPER 1 W GRANADA MOND BEACH F LUSIA	BLVD		REV: ID1: ID2: STATUS: PHONE:	7/11/11 FL0001007228 SGN		
ITE INFORMAT	<u>"ION</u>						
UNIVERSE TYP	<u>E:</u>						
CEG - CONDITIO	NALLY EXEMP	Г SMALL QUANTI	ΓΥ GENERATORS: Ο	GENERATES LESS THA	N 100 KG/MONTH	OF HAZARDO	US WASTE
SIC INFORMAT							
		ED, OR UNKNOWN ED, OR UNKNOWN					
ENFORCEMENT	<u>: INFORMATIO</u>	<u>DN:</u>					
VIOLATION INH	ORMATION:						

		UST			
SEARCH ID: 22	DIST/DIR: 0.05 NW	ELEVATION:	22	MAP ID:	10
NAME: WAL-MART SUPER ADDRESS: 1521 W GRANADA ORMOND BEACH I VOLUSIA CONTACT: SHAW ENVIRONM SOURCE: FL DEP	BLVD FL 32174	REV: ID1: ID2: STATUS: PHONE:	7/6/11 649805752 9805752.00 OPEN (877) 829-5505		
SITE INFORMATION					
TOTAL NUMBER OF TANKS:	1				
FACILITY TYPE: DEP CO:	J - COLLECTION STATION	ИС			
TANK INFORMATION					
TANK ID: TVI: INSTALLED:	1 TANK 01-JAN-1995	STATUS: DEP CO: STAT DATE:	OPEN N 01-JAN-1995		
TK STAT: CAPACITY(GAL): CONTENT: PLACE: TYPE:	U - IN SERVICE 800 L - WASTE OIL ABOVEGROUND J - COLLECTION STATIO	ON			
1 1 1	C - STEEL I - DOUBLE WALL P - LEVEL GAUGES/AL/	ARMS			
PIPING INFORMATION					
<u>FANK ID:</u> 1 1 1 1 1	DESCRIPTION: A - ABV, NO SOIL CON B - STEEL/GALVANIZE F - DOUBLE WALL J - PRESSURIZED PIPINO N - APPROVED SYNTHI	D METAL G SYSTEM			
MONITORING INFORMATION					
<u>FANK ID:</u> 1 1	DESCRIPTION: 6 - EXTERNAL PIPING M D - SPCC PLAN F - MONITOR DBL WAL				

Target Property:	STATE ROAD 40 ORMOND BEACH FL 32174		JOB: 01-1	1-0047-301	
		UST			
SEARCH ID: 23	DIST/DIR: 0.13 SE	ELEVATION:	22	MAP ID:	11
NAME: ORMOND BEACH ADDRESS: 1482 W GRANADA ORMOND BEACH VOLUSIA CONTACT: ZUHEIR BAWLI SOURCE:	BLVD	REV: ID1: ID2: STATUS: PHONE:	11/3/00 649500356 OPEN 9046767700		
TOTAL NUMBER OF TANKS:	1				
TYPE OF FACILITY: FACILITY SCORE: FACILITY RANK:	DRYCLEANER				
TANK NUMBER: TANK STATUS: TANK STATUS DATE: TANK TYPE: NUMBER OF COMPARTMENT CONTENTS: DATE INSTALLED:	1 IN SERVICE 1/9/96 DRUM ABOVEGROU S: 1 TETRACHLOROETH				

DRYCLEANER										
SEARCH ID: 34 DIS	I/DIR: 0.13 SE EL	EVATION:	22	MAP ID:	11					
NAME: ORMOND BEACH CLEANE ADDRESS: 1482 W GRANADA BLVD ORMOND BEACH FL 32174 VOLUSIA CONTACT: SOURCE: FL DEP	RS	REV: ID1: ID2: STATUS: PHONE:	5/3/11 9500356 OPEN							
SITE INFORMATION										
RANK: CORE: /OLUNTARY CLEANUP: SRCO ISSUANCE DATE:	190 96									
FACILITY TYPE: TYPE DESCRIPTION: START DATE: OWNER ID: OWNER TYPE: OWNER NAME: ADDRESS:	1 - Drycleaner 12/14/2007 62140 ACCOUNT OWNER MAISURIA, PRAVIN 1482 W GRANDMA BLVD 61 ORMOND BEACH FL 32174	0								
CONTACT: PHONE:	PRAVIN MAISURIA (386)676-7700									
FACILITY TYPE: TYPE DESCRIPTION: START DATE: OWNER ID: OWNER TYPE: OWNER NAME: ADDRESS:	1 - Drycleaner 12/14/2007 62140 FACILITY OWNER MAISURIA, PRAVIN 1482 W GRANDMA BLVD 61 ORMOND BEACH FL 32174	0								
CONTACT: PHONE:	PRAVIN MAISURIA (386)676-7700									
FACILITY TYPE: TYPE DESCRIPTION: START DATE: OWNER ID: OWNER TYPE: OWNER NAME: ADDRESS:	1 - Drycleaner 1/9/1996 41189 PROPERTY OWNER DEVELOPERS DIVERSIFIED 34555 CHAGRIN BLVD-PO BO CHAGRIN FALLS OH 44022	DX 8022								
CONTACT: PHONE:	ANNA SCHUKERT (216)247-1764									

Target Property:	STATE ROAD 40 ORMOND BEACH FL 32174	
		 . ~ ~

JOB: 01-11-0047-301

				RC	RAGN				
SEARCH	ID:	6	DIST/DIR:	0.13 SE	ELEVATI	ON:	22	MAP ID:	11
NAME: ADDRESS: CONTACT: SOURCE:	1482 ORM	IOND BEACH C W GRENADA I IOND BEACH F USIA	BLVD		ID ID ST	EV: 01: 02: TATUS: HONE:	7/11/11 FLR000080903 VGN		
<u>SITE INFOR</u>	<u>RMATI</u>	<u>'ON</u>							
UNIVERSE	TYPE	<u>:</u>							
CEG - CONE	DITION	IALLY EXEMPT	Γ SMALL QUANTI	TY GENERATORS: GI	ENERATES LE	SS THAN	100 KG/MONTH	OF HAZARDO	US WASTE
SIC INFORM	MATIO	ON:							
			D, OR UNKNOWN	I					
ENFORCEM	IENT	INFORMATIO	N·						
			<u>11.</u>						
VIOLATION	N INF(ORMATION:							

Target Property:	STATE ROAD 40 ORMOND BEACH FL 32174		JOB: 01-11-	0047-301	
RCRANLR					
SEARCH ID: 9	DIST/DIR: 0.13 SE	ELEVATION:	22	MAP ID:	11
NAME: ORMOND BEACH ADDRESS: 1482 W GRENADA ORMOND BEACH VOLUSIA CONTACT: ZUHEIR BAWLI SOURCE: EPA	BLVD	REV: ID1: ID2: STATUS: PHONE:	6/6/06 FLR000080903 NLR 3866767770		
SITE INFORMATION					
CONTACT INFORMATION:	ZUHEIR BAWLI 1482 W GRENADA BLVD ORMOND BEACH FL 32174				
PHONE:	3866767770				
UNIVERSE INFORMATION:					
NAIC INFORMATION					
<u>VIOLATION INFORMATION:</u>					

	STATE ROAD 40 DRMOND BEACH FL 32174		JOB: 01-11-	0047-301	
		UST			
SEARCH ID: 24	DIST/DIR: 0.21 SE	ELEVATION:	25	MAP ID:	12
NAME: PUBLIX SUPER MAR ADDRESS: 1748 W GRANADA B ORMOND BEACH FI VOLUSIA CONTACT: MICHAEL W HEWET SOURCE: FL DEP	LVD . 32174	REV: ID1: ID2: STATUS: PHONE:	7/6/11 649808247 9808247.00 OPEN (863) 499-8562		
<u>SITE INFORMATION</u>					
TOTAL NUMBER OF TANKS:	1				
FACILITY TYPE: DEP CO:	C - FUEL USER/NON-RET N	`AIL			
TANK INFORMATION					
TANK ID: TVI: INSTALLED:	1 TANK 01-JUL-2006	STATUS: DEP CO: STAT DATE:	OPEN N 01-JUL-2006		
TK STAT: CAPACITY(GAL): CONTENT: PLACE: TYPE:	U - IN SERVICE 1000 G - EMERG GENERATOR ABOVEGROUND C - FUEL USER/NON-RET				
1 1 1 1	C - STEEL I - DOUBLE WALL M - SPILL CONTAINMEN P - LEVEL GAUGES/ALAI				
PIPING INFORMATION					
TANK ID: 1 1	<u>DESCRIPTION:</u> A - ABV, NO SOIL CONTA I - SUCTION PIPING SYST				
MONITORING INFORMATION					
TANK ID: 1 1 1 Q - VISUAL INSPE	<u>DESCRIPTION:</u> 1 - CONTINUOUS ELECT F - MONITOR DBL WALL CTION OF ASTS				

Environmental FirstSearch Descriptions

NPL: EPA NATIONAL PRIORITY LIST - The National Priorities List is a list of the worst hazardous waste sites that have been identified by Superfund. Sites are only put on the list after they have been scored using the Hazard Ranking System (HRS), and have been subjected to public comment. Any site on the NPL is eligible for cleanup using Superfund Trust money.

A Superfund site is any land in the United States that has been contaminated by hazardous waste and identified by the Environmental Protection Agency (EPA) as a candidate for cleanup because it poses a risk to human health and/or the environment.

FINAL - Currently on the Final NPL

PROPOSED - Proposed for NPL

NPL DELISTED: EPA NATIONAL PRIORITY LIST Subset - Database of delisted NPL sites. The National Oil and Hazardous Substances Pollution Contingency Plan (NCP) establishes the criteria that the EPA uses to delete sites from the NPL. In accordance with 40 CFR 300.425.(e), sites may be deleted from the NPL where no further response is appropriate.

DELISTED - Deleted from the Final NPL

COMPREHENSIVE ENVIRONMENTAL RESPONSE COMPENSATION AND **CERCLIS:** EPA LIABILITY INFORMATION SYSTEM (CERCLIS)- CERCLIS is a database of potential and confirmed hazardous waste sites at which the EPA Superfund program has some involvement. It contains sites that are either proposed to be or are on the National Priorities List (NPL) as well as sites that are in the screening and assessment phase for possible inclusion on the NPL.

PART OF NPL- Site is part of NPL site

DELETED - Deleted from the Final NPL FINAL - Currently on the Final NPL NOT PROPOSED - Not on the NPL NOT VALID - Not Valid Site or Incident PROPOSED - Proposed for NPL **REMOVED - Removed from Proposed NPL** SCAN PLAN - Pre-proposal Site

WITHDRAWN - Withdrawn

NFRAP: **EPA** COMPREHENSIVE ENVIRONMENTAL RESPONSE COMPENSATION AND LIABILITY INFORMATION SYSTEM ARCHIVED SITES - database of Archive designated CERCLA sites that, to the best of EPA's knowledge, assessment has been completed and has determined no further steps will be taken to list this site on the National Priorities List (NPL). This decision does not necessarily mean that there is no hazard associated with a given site; it only means that, based upon available information, the location is not judged to be a potential NPL site.

NFRAP - No Further Remedial Action Plan

- P Site is part of NPL site
- D Deleted from the Final NPL
- F Currently on the Final NPL
- N Not on the NPL
- O Not Valid Site or Incident
- P Proposed for NPL
- R Removed from Proposed NPL
- S Pre-proposal Site
- W Withdrawn

RCRA COR ACT: EPA RESOURCE CONSERVATION AND RECOVERY INFORMATION SYSTEM SITES - Database of hazardous waste information contained in the Resource Conservation and Recovery Act Information (RCRAInfo), a national program management and inventory system about hazardous waste handlers. In general, all generators, transporters, treaters, storers, and disposers of hazardous waste are required to provide information about their activities to state environmental agencies. These agencies, in turn pass on the information to regional and national EPA offices. This regulation is governed by the Resource Conservation and Recovery Act (RCRA), as amended by the Hazardous and Solid Waste Amendments of 1984.

RCRAInfo facilities that have reported violations and subject to corrective actions.

RCRA TSD: *EPA* RESOURCE CONSERVATION AND RECOVERY INFORMATION SYSTEM TREATMENT, STORAGE, and DISPOSAL FACILITIES. - Database of hazardous waste information contained in the Resource Conservation and Recovery Act Information (RCRAInfo), a national program management and inventory system about hazardous waste handlers. In general, all generators, transporters, treaters, storers, and disposers of hazardous waste are required to provide information about their activities to state environmental agencies. These agencies, in turn pass on the information to regional and national EPA offices. This regulation is governed by the Resource Conservation and Recovery Act (RCRA), as amended by the Hazardous and Solid Waste Amendments of 1984.

Facilities that treat, store, dispose, or incinerate hazardous waste.

RCRA GEN: *EPA/MA DEP/CT DEP* RESOURCE CONSERVATION AND RECOVERY INFORMATION SYSTEM GENERATORS - Database of hazardous waste information contained in the Resource Conservation and Recovery Act Information (RCRAInfo), a national program management and inventory system about hazardous waste handlers. In general, all generators, transporters, treaters, storers, and disposers of hazardous waste are required to provide information about their activities to state environmental agencies. These agencies, in turn pass on the information to regional and national EPA offices. This regulation is governed by the Resource Conservation and Recovery Act (RCRA), as amended by the Hazardous and Solid Waste Amendments of 1984.

Facilities that generate or transport hazardous waste or meet other RCRA requirements.

LGN - Large Quantity Generators

SGN - Small Quantity Generators

VGN – Conditionally Exempt Generator.

Included are RAATS (RCRA Administrative Action Tracking System) and CMEL (Compliance Monitoring & Enforcement List) facilities.

CONNECTICUT HAZARDOUS WASTE MANIFEST – Database of all shipments of hazardous waste within, into or from Connecticut. The data includes date of shipment, transporter and TSD info, and material shipped and quantity. This data is appended to the details of existing generator records.

MASSACHUSETTES HAZARDOUS WASTE GENERATOR – database of generators that are regulated under the MA DEP.

VQN-MA = generates less than 220 pounds or 27 gallons per month of hazardous waste or waste oil.

SQN-MA = generates 220 to 2,200 pounds or 27 to 270 gallons per month of waste oil.

LQG-MA = generates greater than 2,200 lbs of hazardous waste or waste oil per month.

RCRA NLR: EPA RESOURCE CONSERVATION AND RECOVERY INFORMATION SYSTEM SITES

- Database of hazardous waste information contained in the Resource Conservation and Recovery Act Information (RCRAInfo), a national program management and inventory system about hazardous waste handlers. In general, all generators, transporters, treaters, storers, and disposers of hazardous waste are required to provide information about their activities to state environmental agencies. These agencies, in turn pass on the information to regional and national EPA offices. This regulation is governed by the Resource Conservation and Recovery Act (RCRA), as amended by the Hazardous and Solid Waste Amendments of 1984.

Facilities not currently classified by the EPA but are still included in the RCRAInfo database. Reasons for non classification:

Failure to report in a timely matter.

No longer in business.

No longer in business at the listed address.

No longer generating hazardous waste materials in quantities which require reporting.

ERNS: *EPA/NRC* EMERGENCY RESPONSE NOTIFICATION SYSTEM (ERNS) - Database of incidents reported to the National Response Center. These incidents include chemical spills, accidents involving chemicals (such as fires or explosions), oil spills, transportation accidents that involve oil or chemicals, releases of radioactive materials, sightings of oil sheens on bodies of water, terrorist incidents involving chemicals, incidents where illegally dumped chemicals have been found, and drills intended to prepare responders to handle these kinds of incidents. Data since January 2001 has been received from the National Response System database as the EPA no longer maintains this data.

Tribal Lands: *DOI/BIA* INDIAN LANDS OF THE UNITED STATES - Database of areas with boundaries established by treaty, statute, and (or) executive or court order, recognized by the Federal Government as territory in which American Indian tribes have primary governmental authority. The Indian Lands of the United States map layer shows areas of 640 acres or more, administered by the Bureau of Indian Affairs. Included are

Federally-administered lands within a reservation which may or may not be considered part of the reservation. BUREAU OF INDIAN AFFIARS CONTACT - Regional contact information for the Bureau of Indian Affairs offices.

Tribal Lands: *BIA* INDIAN LANDS AND NATIVE ENTITIES IN FLORIDA - database of American Indian reservations in Florida.

State/Tribal Sites: *FL DER/DEP/EPA* FLORIDA SITES LIST - database of identified facilities and/or locations that the Florida Department of Environmental Regulation has recognized with potential or existing environmental contamination.

SUPERFUND HAZARDOUS WASTE SITES- database that correlates to the NPL list and includes active, delisted, and Federal sites.

State Spills 90: *FDEP* PETROLEUM CONTAMINATION AND CLEANUP REPORTS - database of contaminated facility reports provide the Facility ID, Facility Type, Score, Rank, Operator Information, and Owner Information, for facilities that currently have contamination

State/Tribal SWL: *FDEP* SOLID WASTE FACILITIES LIST - database concerned with the handling of waste and includes locations identified with solid waste landfilling or associated activities involving the handling of solid waste. The presence of a site on this list does not necessarily indicate existing environmental contamination, but rather the potential. The FDEP assigns scores to the sites based on the threat to human health and the environment. The Rank is determined by the site's Score and reflects the state's priority for remedial action from the state.

State/Tribal LUST: *FDEP* LEAKING UNDERGROUND STORAGE TANKS LIST - database of petroleum storage tank systems that have reported the possible release of contaminants. Included within this list are sites that are in the Florida Early Detection Incentive (EDI) Program, the Abandoned Tank Restoration Program (ATRP) and the Petroleum Liability Insurance Restoration Program (PLIRP). These programs support remedial action or reimbursement for those sites with environmental problems due to leaking fuel storage tanks. Some sites listed in the report have not yet been accepted in these programs.

State/Tribal UST/AST: *FDEP/EPA* STORAGE TANK AND CONTAMINATION MONITORING DATABASE - Database of all storage tank facilities registered with the Department and tracked for active storage tanks, storage tank history, or petroleum cleanup activity. Information includes facility identification number, site location information, and basic storage tank information such as size, placement, substance stored, installation date and current tank status.

TRIBAL LAND UNDERGROUND STORAGE TANKS - database of underground storage tanks that are reported to be on Native American lands. These sites are reported to the region 4 office of the EPA by the local tribal governments. The sites can be identified be their ID: NL-FL- number.

State/Tribal EC: *FDEP* INSTITUTIONAL CONTROLS REGISTRY DATABASE Subset- database of sites that have institutional controls and engineering controls was developed to assist with tracking those properties upon which an institutional control has been imposed pursuant to the provisions contained in Chapters 376 or 403, F.S. For Brownfield sites the ICR has been prepared for the public and local governments to monitor the status of those controls.

State/Tribal IC: *FDEP* INSTITUTIONAL CONTROLS REGISTRY DATABASE - database of institutional controls was developed to assist with tracking those properties upon which an institutional control has been imposed pursuant to the provisions contained in Chapters 376 or 403, F.S. For Brownfield sites the ICR has been prepared for the public and local governments to monitor the status of those controls.

State/Tribal VCP: *FL DEP* VOLUNTARY CLEANUP PROGRAM– A static state wide database of sites that have or may receive a tax credit. Tax credits are issued based on a percentage of the costs of "voluntary" cleanup. In other words, the person conducting cleanup ispaying for it rather than the site being cleaned up using state fundingthrough the Drycleaning Solvent Cleanup Program. The following three types of sites may be eligible for tax credits:(1) A drycleaning solvent contaminated site eligible for state-fundedsite rehabilitation under s. 376.3078(3), F.S.;(2) A drycleaning solvent contaminated site at which cleanup isundertaken by the real property owner pursuant to s. 376.3078(10), F.S., if the real property owner is not also, and has never been, the owner or operator of the drycleaning facility where the contamination exists; or(3) A brownfield site in a

designated brownfield area under s. 376.80, F.S.

State/Tribal Brownfields: *FDEP* BROWNFIELDS REDEVELOPMENT PROGRAM DATABASEdatabase of reports generated from the Brownfield Access Database which tracks the number of designated Brownfield areas, executed Brownfield site rehabilitation agreements, state and federal programs funding, and local Brownfield coordinators' contact information

RADON: *NTIS* NATIONAL RADON DATABASE - EPA radon data from 1990-1991 national radon project collected for a variety of zip codes across the United States.

Federal Other: *EPA* SECTION SEVEN TRACKING SYSTEM (SSTS) – database of registration and production data for facilities which manufacture pesticides.

VAPOR INTRUSION DATABASE – database that records the migration of volatile chemicals from the subsurface into overlying buildings. Volatile chemicals in contaminated soil or groundwater can emit vapors that may migrate through soil and into indoor air spaces.

State Other: *FDEP* SINKHOLES - database of sinkholes from the Florida Geological Survey Sinkholes. DRYCLEANERS LIST - database of dry cleaning facilities registered with the Department. Information includes facility identification number, site location information, related party (owner) information, and facility type and status. Data is taken from the Storage Tank & Contamination Monitoring database, the registration repository of dry cleaner facility data.

CATTLE DIPPING VATS - database of vats that were filled with an arsenic solution for the control and eradication of the cattle fever tick. Other pesticides such as DDT where also widely used. This is a static list from 1910 through 1950s.

State Other: *US DOJ* NATIONAL CLANDESTINE LABORATORY REGISTER - Database of addresses of some locations where law enforcement agencies reported they found chemicals or other items that indicated the presence of either clandestine drug laboratories or dumpsites. In most cases, the source of the entries is not the U.S. Department of Justice ("the Department"), and the Department has not verified the entry and does not guarantee its accuracy. All sites that are included in this data set will have an id that starts with NCLR.

Coal Gasification: *PROPRIETARY* COAL GASIFICATION - database of sites that have been involved in coal gasification.

Dry Cleaners: *FDEP* DRYCLEANERS LIST - database of dry cleaning facilities registered with the Department. Information includes facility identification number, site location information, related party (owner) information, and facility type and status. Data is taken from the Storage Tank & Contamination Monitoring database, the registration repository of dry cleaner facility data.

Meth Labs: *US DOJ* NATIONAL CLANDESTINE LABORATORY REGISTER - Database of addresses of some locations where law enforcement agencies reported they found chemicals or other items that indicated the presence of either clandestine drug laboratories or dumpsites. In most cases, the source of the entries is not the U.S. Department of Justice ("the Department"), and the Department has not verified the entry and does not guarantee its accuracy. All sites that are included in this data set will have an id that starts with NCLR.

Environmental FirstSearch Database Sources

NPL: EPA Environmental Protection Agency

Updated quarterly

NPL DELISTED: EPA Environmental Protection Agency

Updated quarterly

CERCLIS: EPA Environmental Protection Agency

Updated quarterly

NFRAP: EPA Environmental Protection Agency.

Updated quarterly

RCRA COR ACT: EPA Environmental Protection Agency.

Updated quarterly

RCRA TSD: EPA Environmental Protection Agency.

Updated quarterly

RCRA GEN: *EPA/MA DEP/CT DEP* Environmental Protection Agency, Massachusetts Department of Environmental Protection, Connecticut Department of Environmental Protection

Updated quarterly

RCRA NLR: EPA Environmental Protection Agency

Updated quarterly

ERNS: EPA/NRC Environmental Protection Agency

Updated annually

Tribal Lands: DOI/BIA United States Department of the Interior

Updated annually

Tribal Lands: BIA Bureau of Indian Affairs

Updated when available

State/Tribal Sites: *FL DER/DEP/EPA* Florida Department of Environmental Protection, Bureau of Waste Cleanup

Updated quarterly

State Spills 90: FDEP Florida Department of Environmental Protect

Updated quarterly

State/Tribal SWL: FDEP Florida Department of Environmental Protection

Updated annually

State/Tribal LUST: FDEP Florida Department of Environmental Protection

Updated quarterly

State/Tribal UST/AST: FDEP/EPA Florida Department of Environmental Protection

Updated quarterly

State/Tribal EC: FDEP Florida Department of Environmental Protect

Updated quarterly

State/Tribal IC: FDEP Florida Department of Environmental Protect

Updated quarterly

State/Tribal VCP: FL DEP Florida Department of Environmental Protection

Updated no longer available

State/Tribal Brownfields: *FDEP* The Florida Department of Environmental Protection, Division of Waste Management.

Updated quarterly

RADON: NTIS Environmental Protection Agency, National Technical Information Services

Updated periodically

Federal Other: EPA Environmental Protection Agency

Updated quarterly

State Other: FDEP Florida Department of Environmental Protection Storage Tank & Contamination

Monitoring. Florida Department of Environmental Protection Cattle Dipping Vats

Updated quarterly

State Other: US DOJ U.S. Department of Justice

Updated when available

Coal Gasification: *PROPRIETARY* Library of Congress Catalogue of Maps Published by Sanborn Mapping and Geographic Information Service in February 1988

Updated when available

Dry Cleaners: *FDEP* Florida Department of Environmental Protection Storage Tank & Contamination Monitoring.

Updated quarterly

Meth Labs: US DOJ U.S. Department of Justice

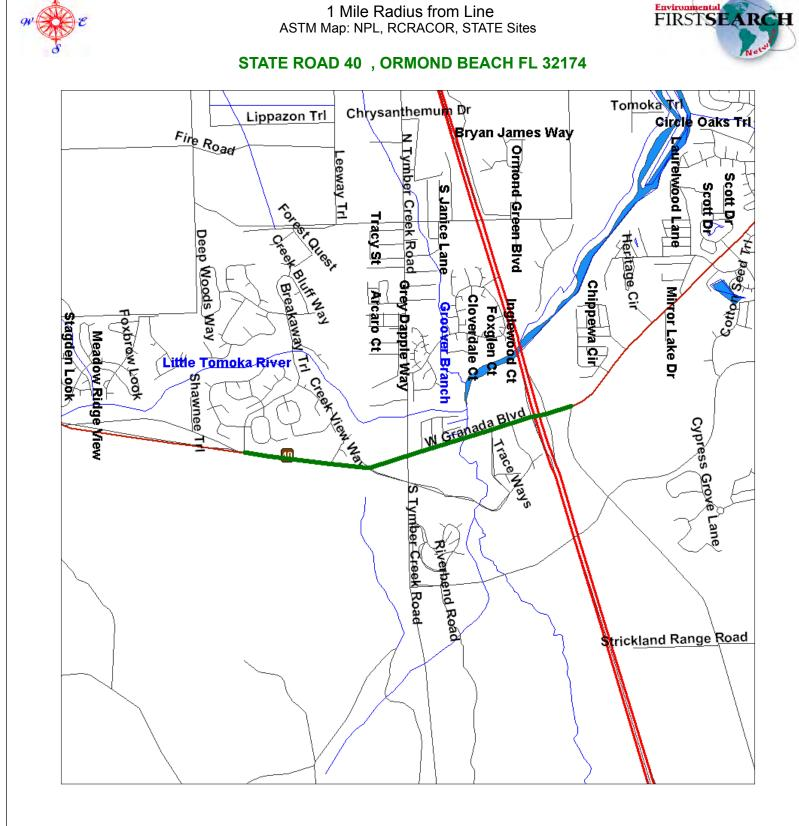
Updated when available

Environmental FirstSearch Street Name Report for Streets within .25 Mile(s) of Target Property

Target Property:STATE ROAD 40
ORMOND BEACH FL 32174

JOB: 01-11-0047-301

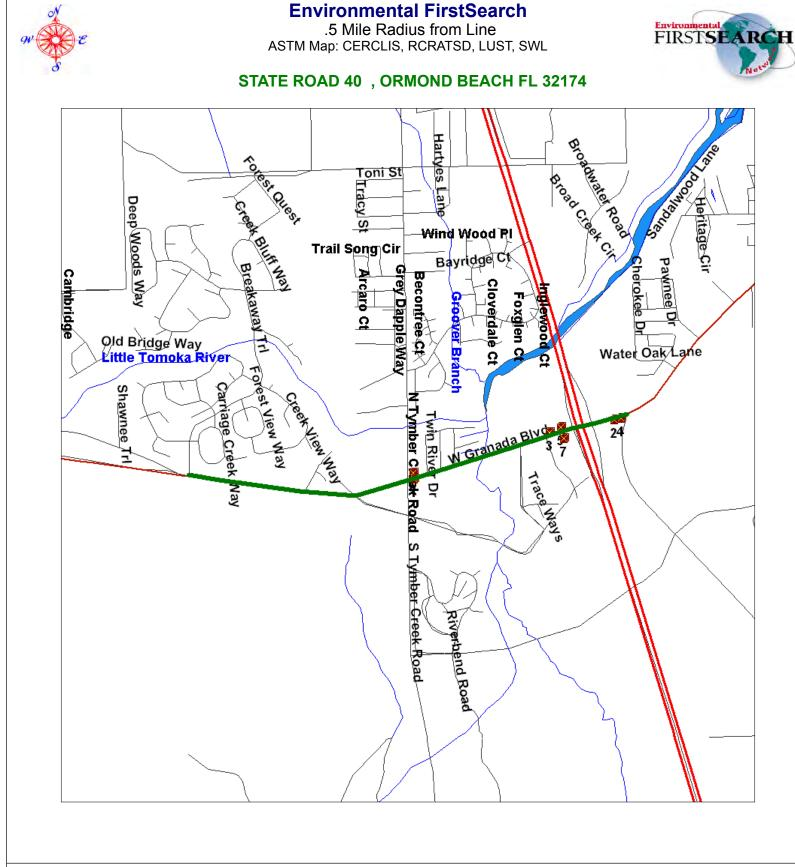
Street Name	Dist/Dir	Street Name	Dist/Dir
A			
Apian Way	0.06 NE		
Bayberry Dr	0.01 NW		
Booth Rd	0.00		
Breakaway Trl	0.01 NE		
Carriage Creek Way	0.13 NE		
Creek View Way	0.21 NE		
Crescent Lake Way	0.12 NW		
Forest View Way	0.23 NE		
Greenbriar Ave	0.20 NE		
I-95	0.00		
Indian Springs Cir	0.07 NE		
Indian Springs Dr	0.01 NE		
Interchange Blvd	0.00		
Lake Vista Way	0.25 NE		
Monte Sauino Blvd	0.02 NE		
N Tymber Creek Rd	0.01 NW		
Old Tomoka Rd	0.00		
Riverdale Ave	0.01 NW		
S Tymber Creek Rd	0.00		
Shadowcreek Way	0.17 NE		
State Highway 40	0.01 NE		
Twin River Dr	0.01 NW		
Via Roma	0.10 NE		
W Granada Blvd	0.01 NW		
Waterberry Cir	0.08 NW		
Williamson Blvd	0.01 NE		
Winding Creek Way	0.23 NE		
Stand Crook (ruj	0.20 1.12		



ſ

Environmental FirstSearch

Linear Search Line
Identified Site, Multiple Sites, Receptor
NPL, DELNPL, Brownfield, Solid Waste Landfill (SWL), Hazardous Waste
Triballand
Railroads



🔊 🧯

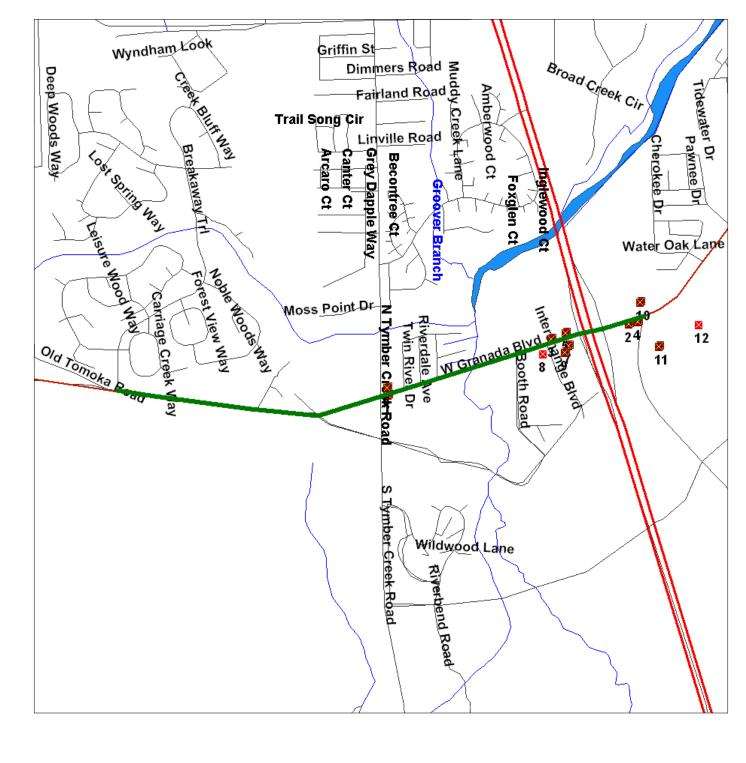
Linear Search Line
Identified Site, Multiple Sites, Receptor
NPL, DELNPL, Brownfield, Solid Waste Landfill (SWL), Hazardous Waste
Triballand
Railroads



Environmental FirstSearch .25 Mile Radius from Line ASTM Map: RCRAGEN, ERNS, UST, FED IC/EC, METH LABS



STATE ROAD 40, ORMOND BEACH FL 32174



ſ

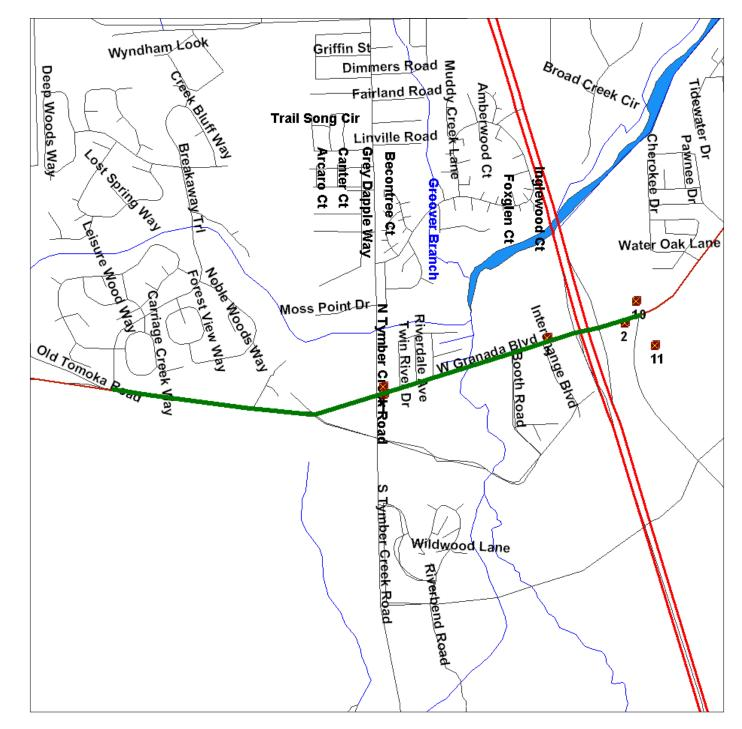
Linear Search Line
Identified Site, Multiple Sites, Receptor
NPL, DELNPL, Brownfield, Solid Waste Landfill (SWL), Hazardous Waste
Triballand
Railroads



Environmental FirstSearch .25 Mile Radius from Line Non-ASTM Map: RCRANLR, Spills 90



STATE ROAD 40, ORMOND BEACH FL 32174

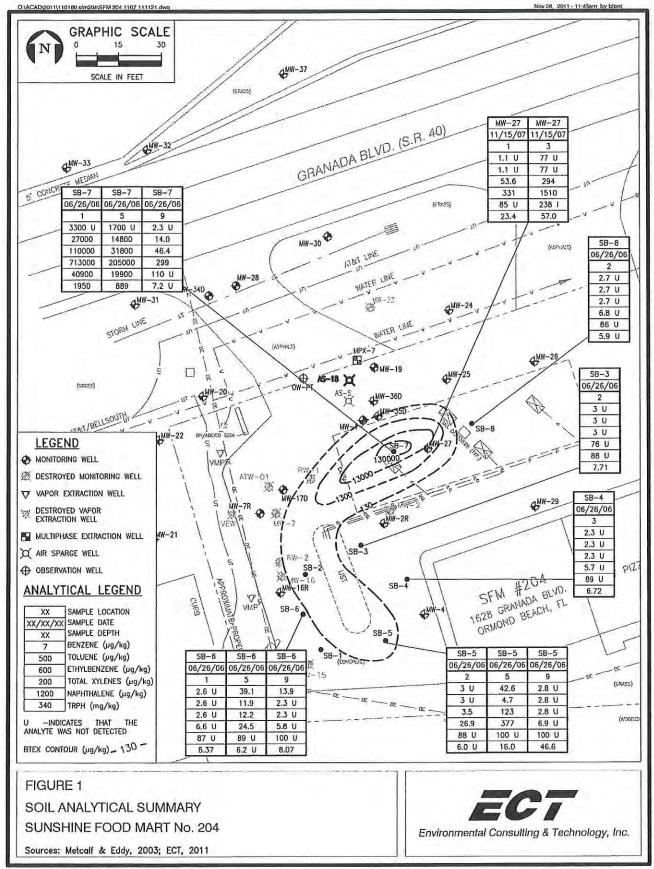


ſ

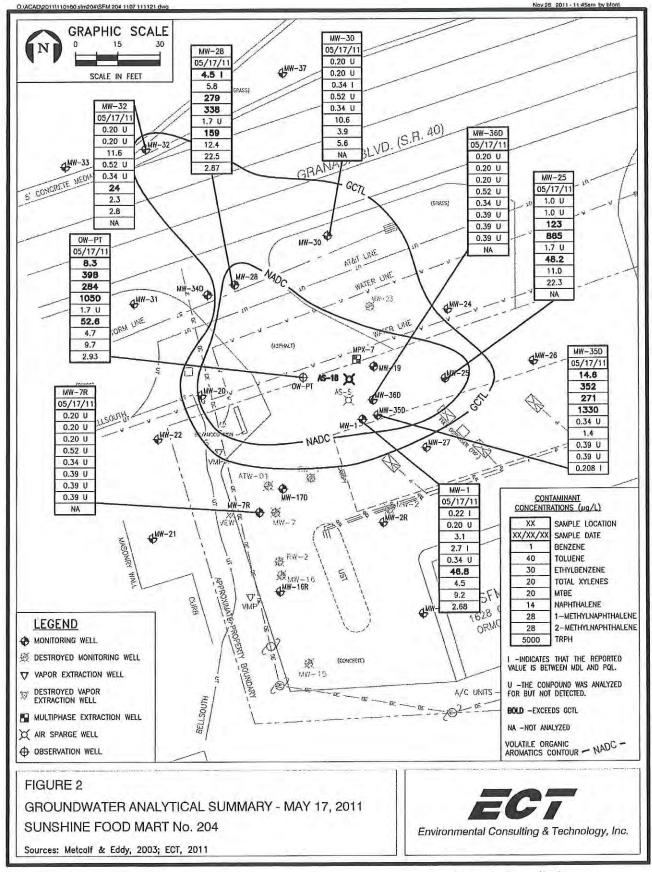
Linear Search Line	
Identified Site, Multiple Sites, Receptor	\times \times
NPL, DELNPL, Brownfield, Solid Waste Landfill (SWL), Hazardous Waste	\boxtimes
Triballand	\otimes
National Historic Sites and Landmark Sites	H 井
Railroads	

APPENDIX C

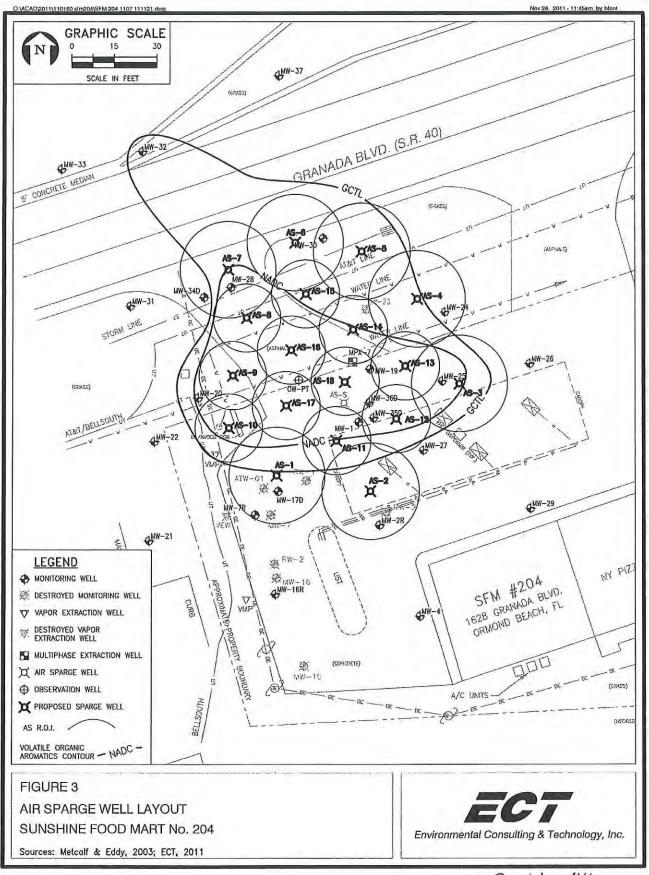
High Risk Facility Diagrams



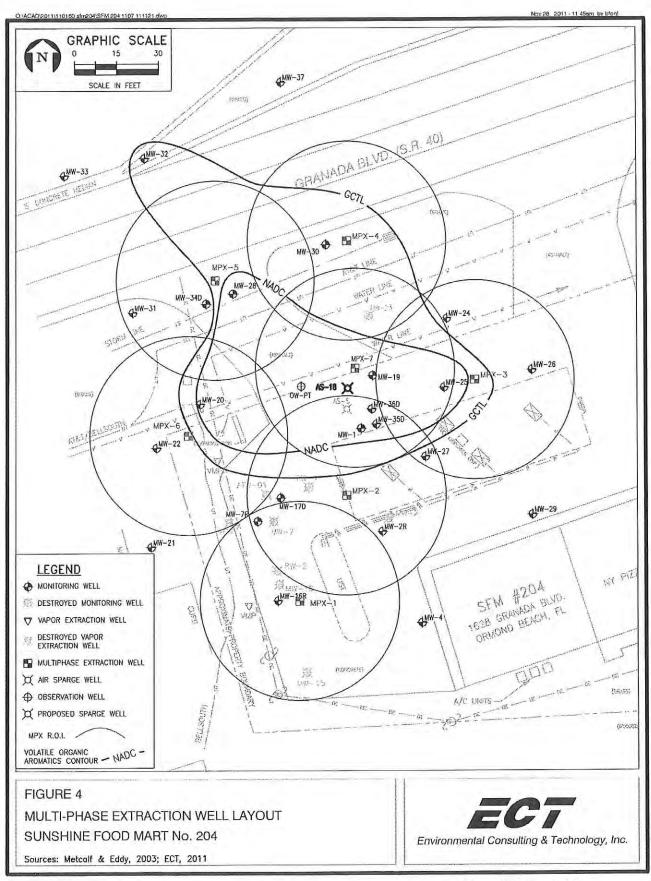
Facility #16



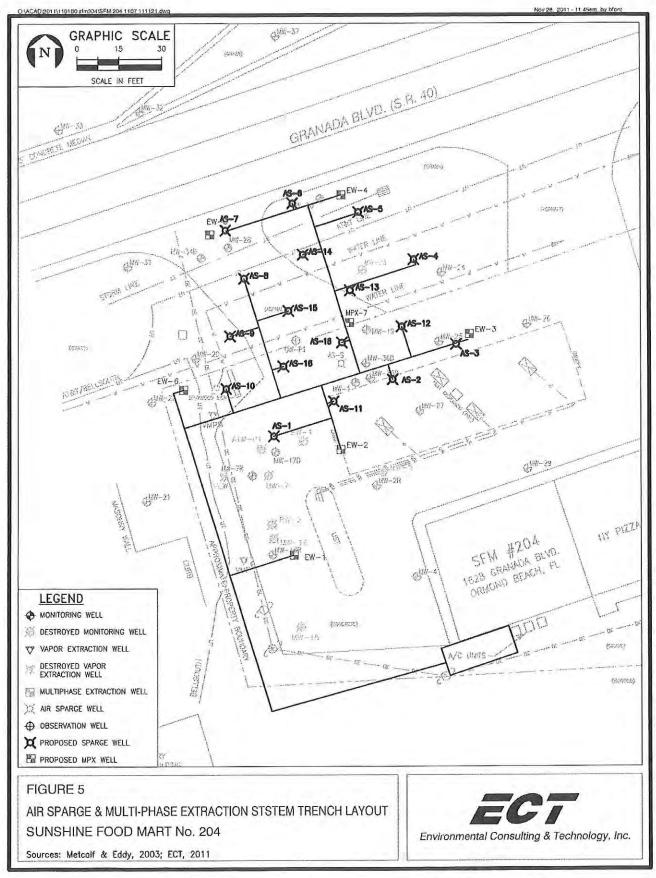
Facility #16



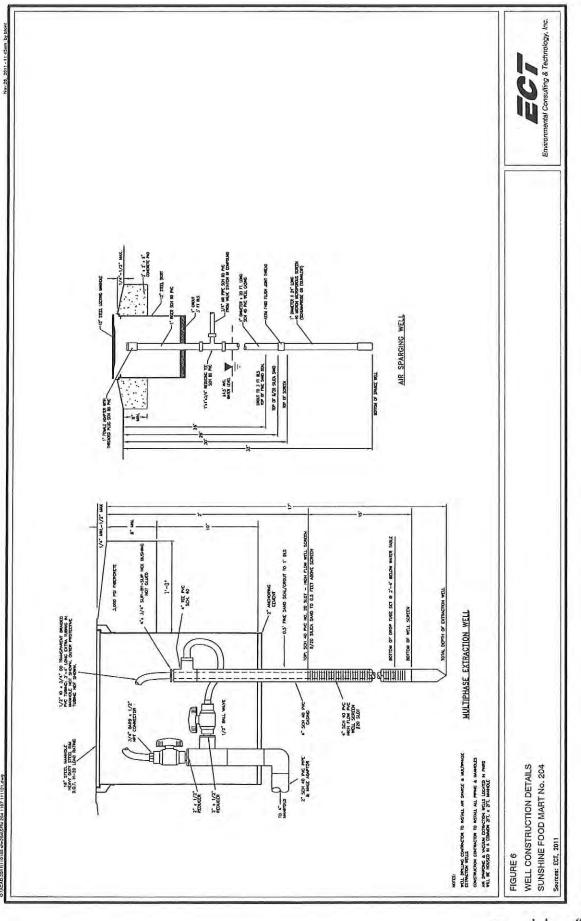
Facility #16



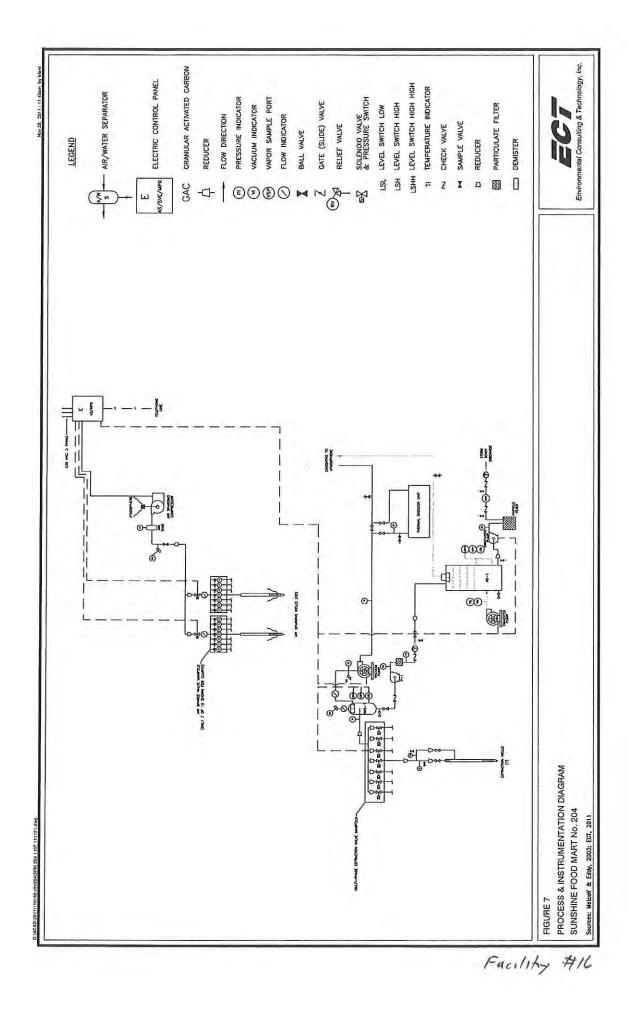
Facility #15

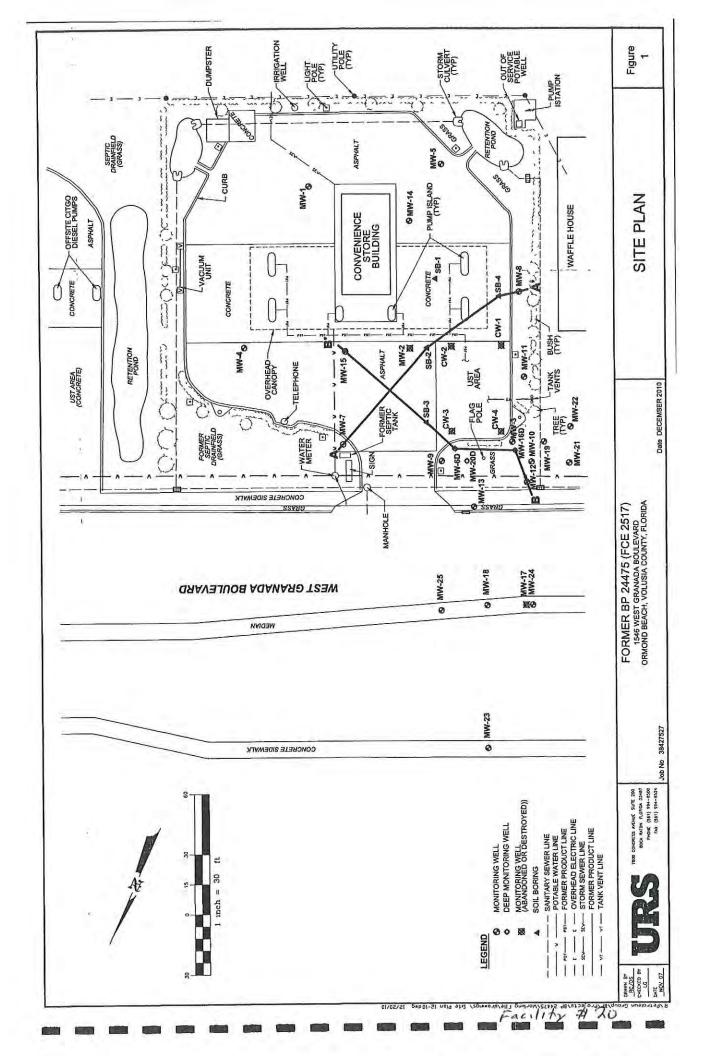


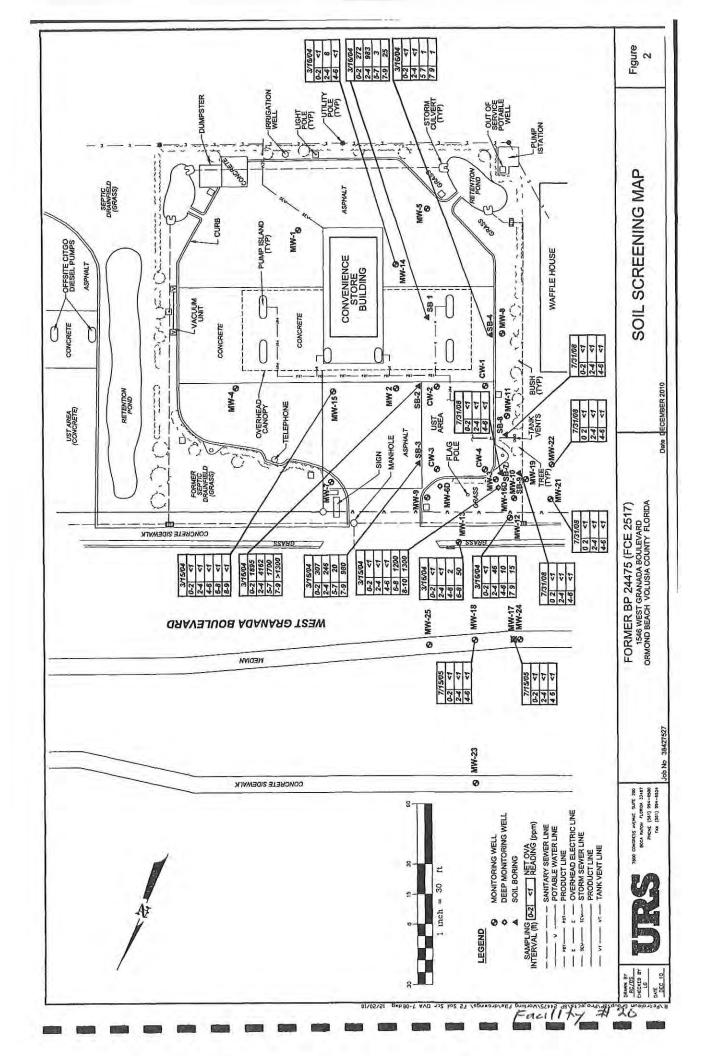
Facility #15

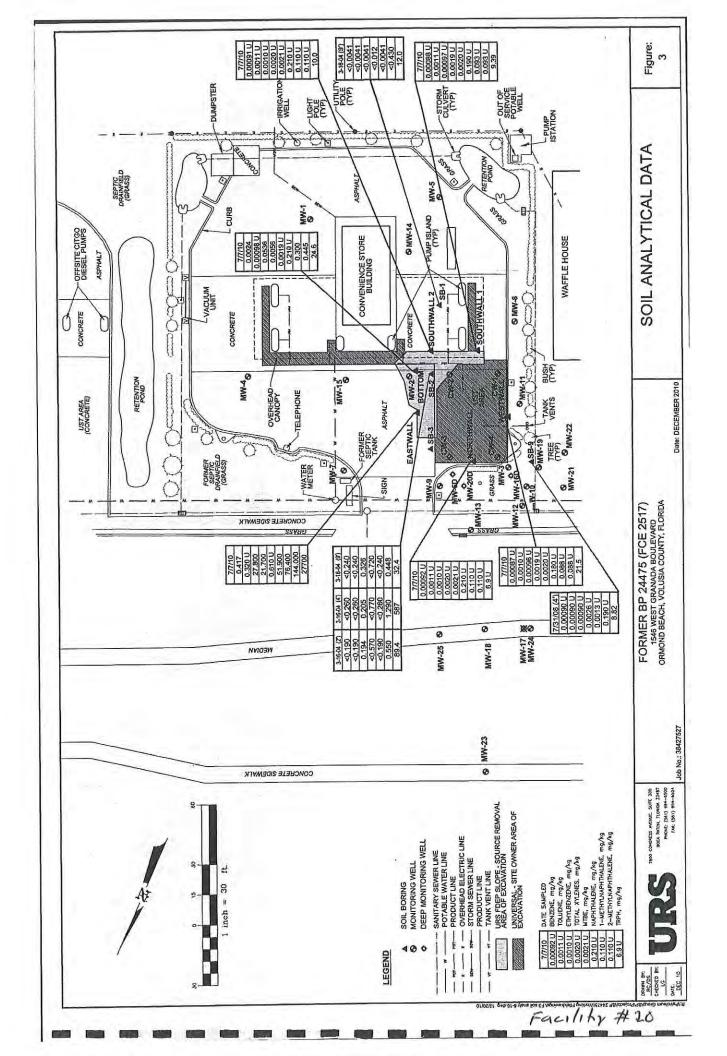



Facility #16

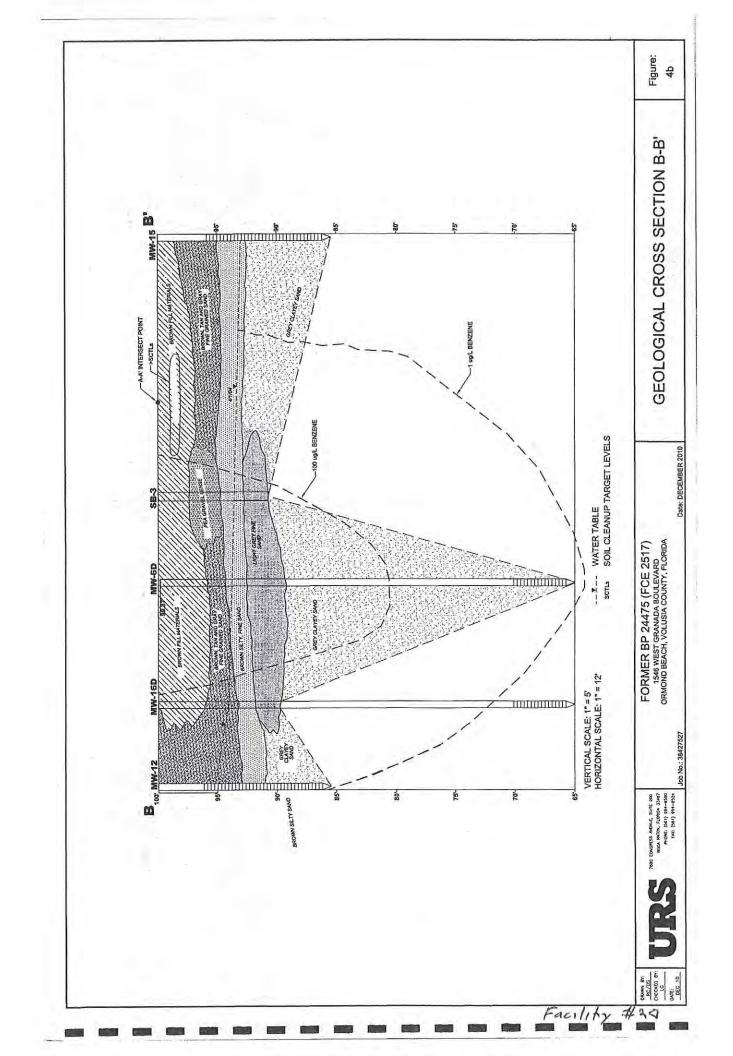


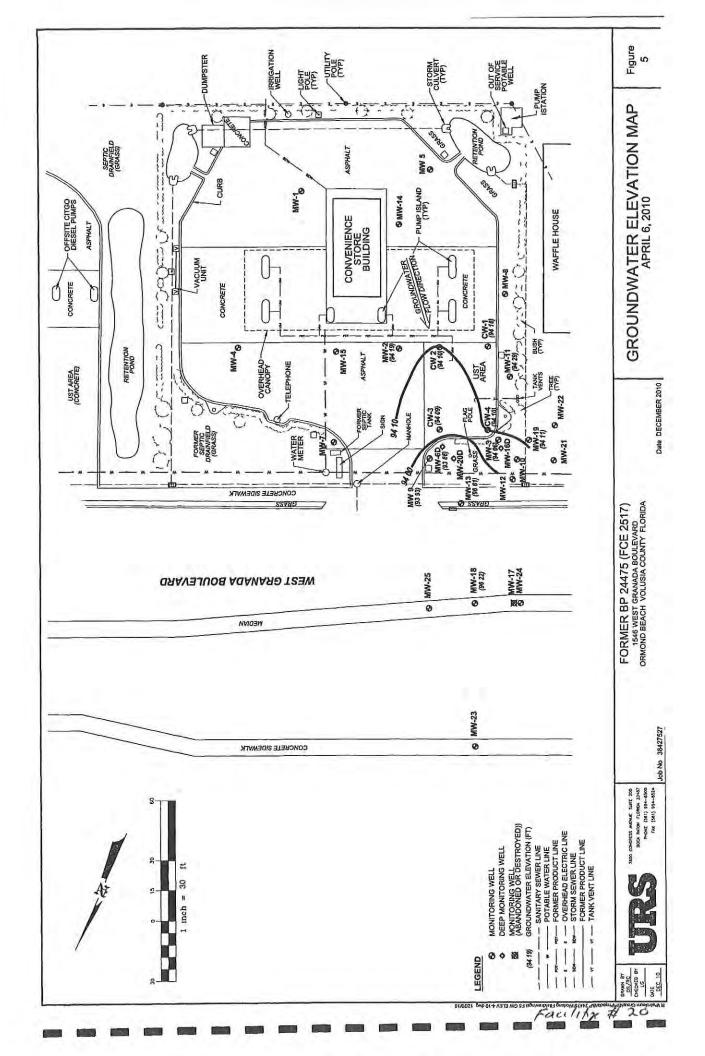


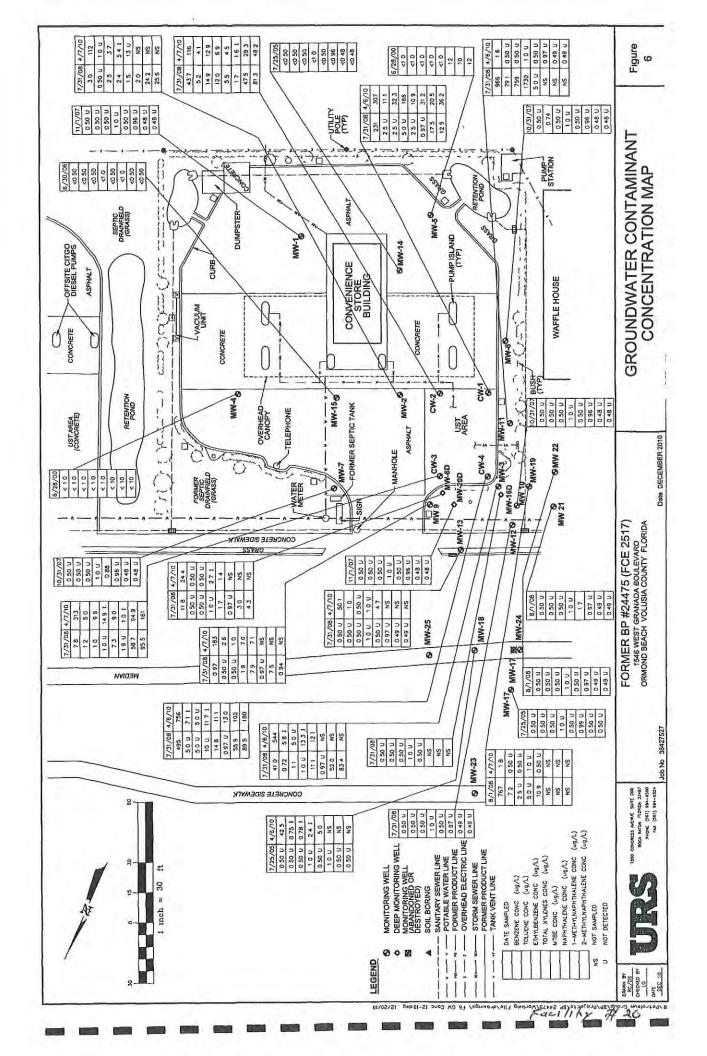


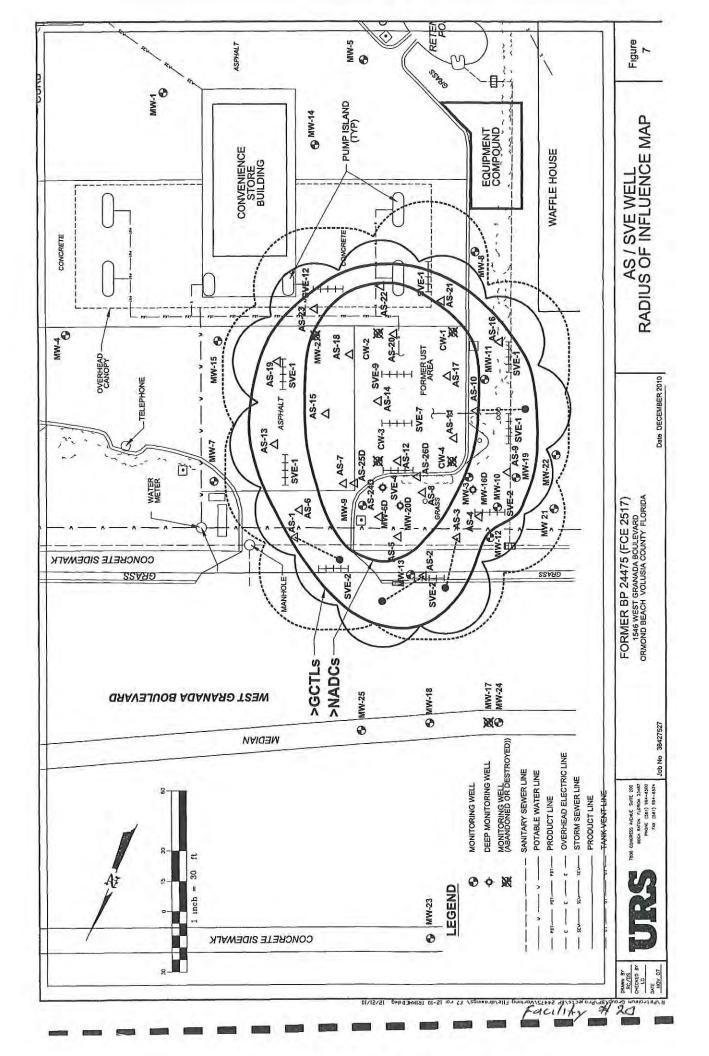


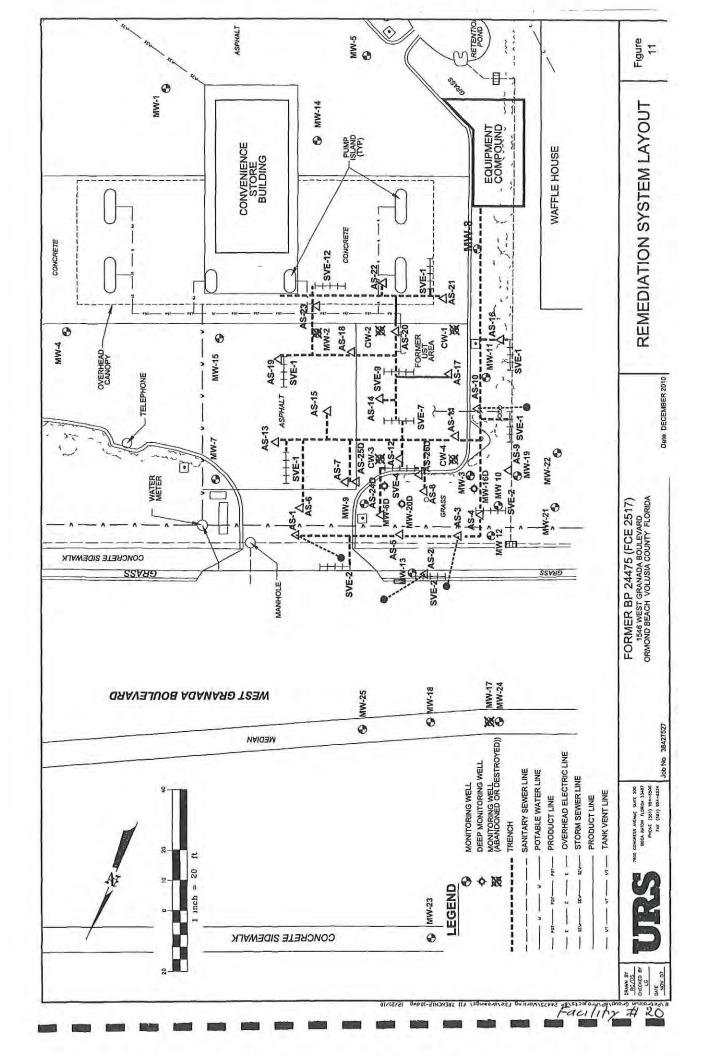


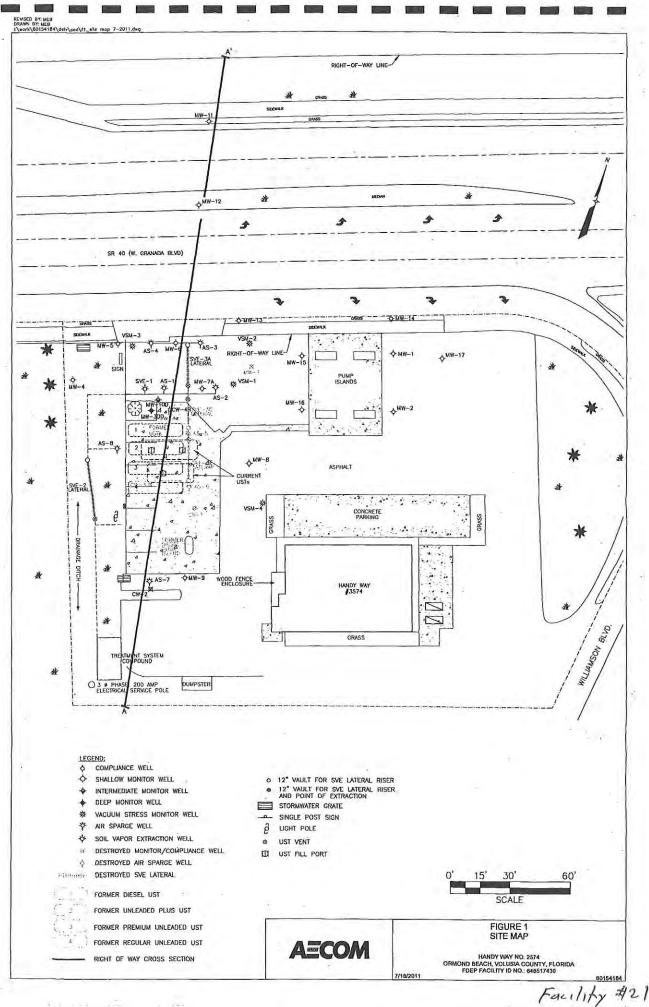


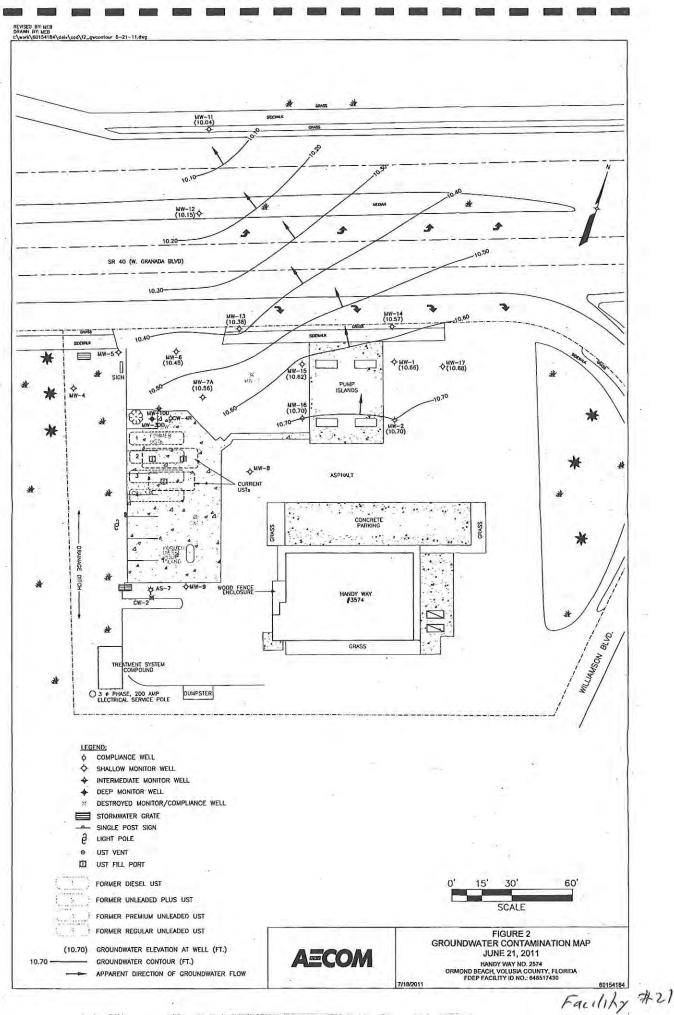


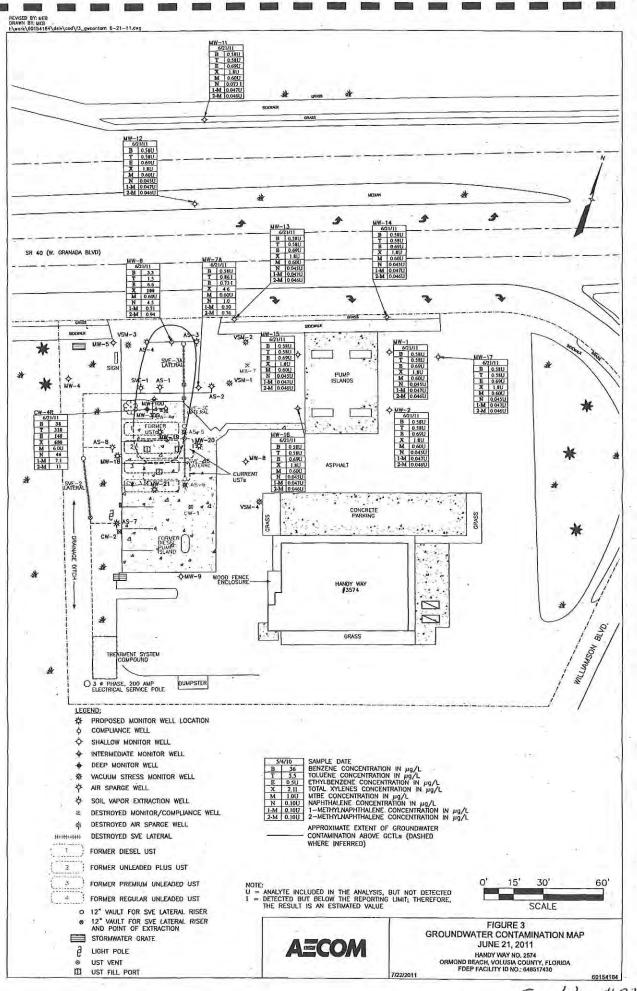




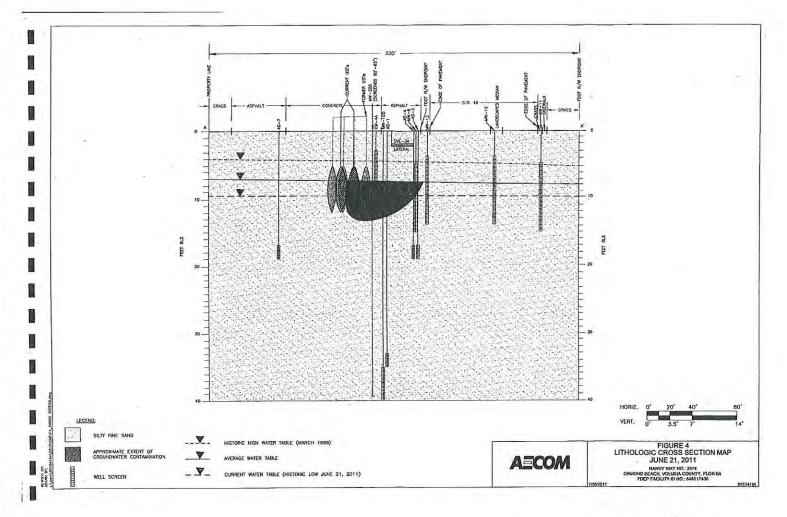








Facility #21



Facility #21

APPENDIX D

Site Photographs

Terracon Project No. H1117355 Site Name: SR 40, Breakaway Trail to Williamson Blvd, Volusia Co. FL Date Photos Taken: December 23, 2011



Photo #1 NE Cleaners, 1634 W Granada, Facility#15



Photo #3 Texaco Station, 1629 W Granada, Facility #18



Photo #5 Chevron Station, 1520 W Granada, Facility #21



Photo #2 BP Station, 1628 W Granada, Facility #16



Photo #4 Vacant vehicle fueling station, 1546 W Granada, Facility #20



Photo #6 Ormond Beach Cleaners, 1482 W Granada, Facility # 23

APPENDIX E Site Evaluation Checklist

APPENDIX E

SITE EVALUATION CHECKLIST

The following check list is intended to be a suggested format for compilation of data collected. There is no intent to limit the amount of investigation the evaluator should pursue. If this check list does not meet the needs of the District, a locally generated check list should be used on all projects.

CHECK LIST

Property Location: SR 40 Address: SR 40 from Breakaway Trail to Williamson Boulevard, Ormond Beach, Volusia County, Florida Owner: FDOT Current user: Roadway/ROW Past uses: Undeveloped

Enforcement Agencies

Past, present or future actions pending: None identified Hazardous classification: N/A EPA / State Permit / Facility No.: N/A Existing Stationary Tanks: No Contents: N/A Year installed: N/A Former Stationary Tanks (AST, UST): None identified Size: N/A Contents: N/A Year removed: N/A Site Summary List (DEP) known leaks / spills: None identified

Aerial Photo Interpretation

No. of years available: 9 aerials were available covering 68 years (1943-2010) No. of years used: 9 aerials were used (1943-2009) Apparent land use changes: 1 From: Undeveloped wooded land (1943-1958+) To: SR 40 roadway (prior to 1970-present) To: N/A Landfills: No Lagoons: No Storage areas: No For what: N/A Drums: No Tanks: No Landscaping: No Ground staining: De minimis Fuel Dispenser / Canopies: No Other: N/A

Local Officials

City / County Planning & Development Services: **Ormond Beach & Volusia** Fire Dept. / HazMat responder: **Volusia County** Water management district: **SJRWMD** Utility Company: **N/A** Telephone Company: **N/A** Cable Company: **N/A** Waste Management Company: **N/A** Regulatory Agency Staff: **FDEP Central District & Volusia County Environmental Management**

Site Assessment

Who was met at the site: None Type of business activities: Roadway Was entire site viewed: Yes Lands: Roadway Buildings: N/A Landscaping? Why?: N/A Ground Staining: De minimis Standing Liquids: None observed Odors: None observed Sink Holes: None observed Drums? Labeled? None observed Containers? Labeled? None observed Ventilation pipes? To what?: None observed Does building look like an old gasoline station?: N/A Transformers: None observed Monitoring wells: Yes, in ROW Water wells: None observed Septic tanks: None observed Underground (buried) lines, etc.: Utilities Anything unusual (i.e., pavement patches, etc.): None observed Photographs taken of the site and specific areas of concern: Yes

Contamination Screening Evaluation

High—Petroleum contamination identified in groundwater below roadway corridor associated with vehicle fueling stations adjoining roadway, additional assessment is recommended.