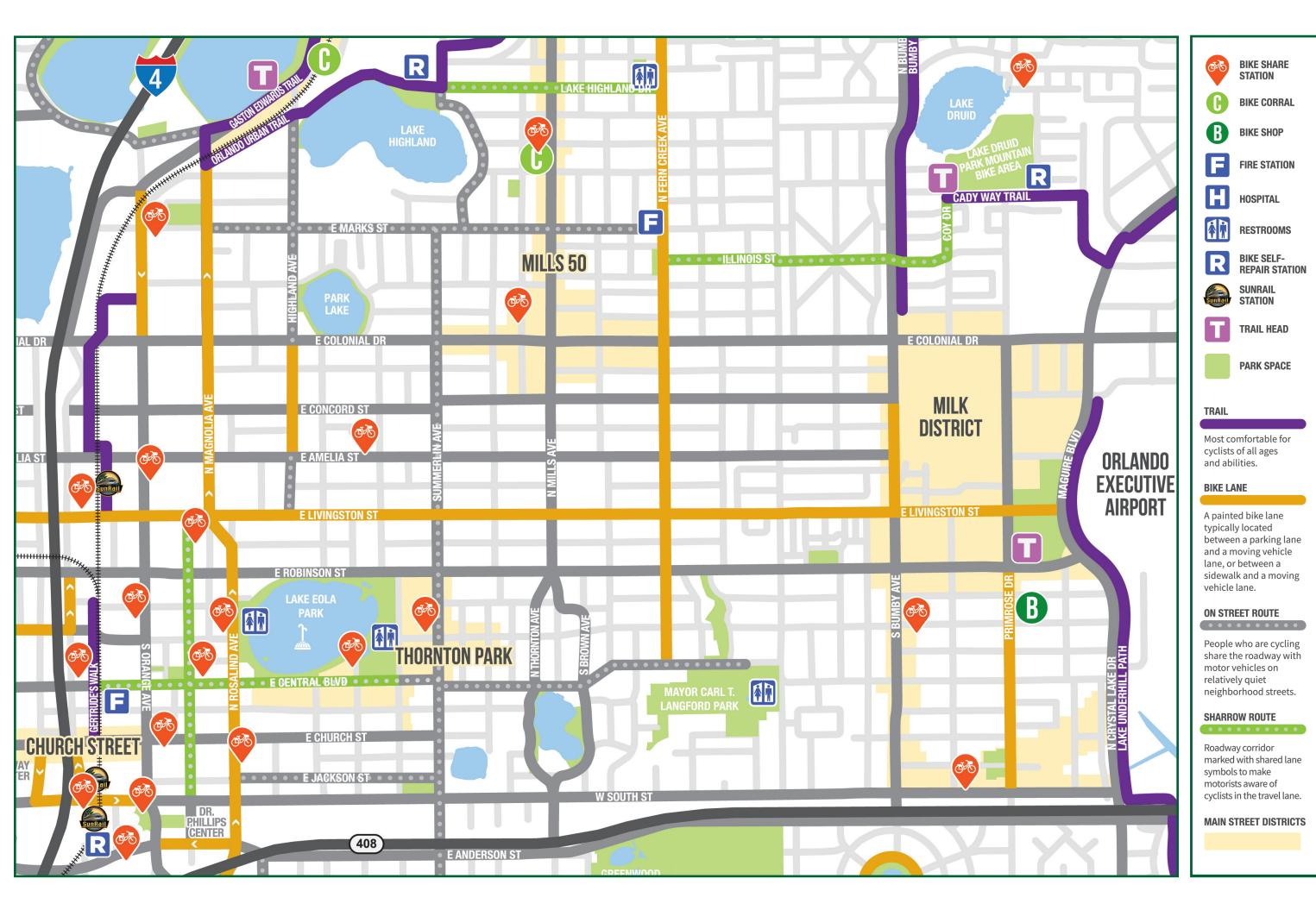


ROBINSON ST. Bicycle & Pedestrian Facilities

Orlando Bicycling Network



Cycle Track Transitioning to Shared Use Path | Midblock Crossing



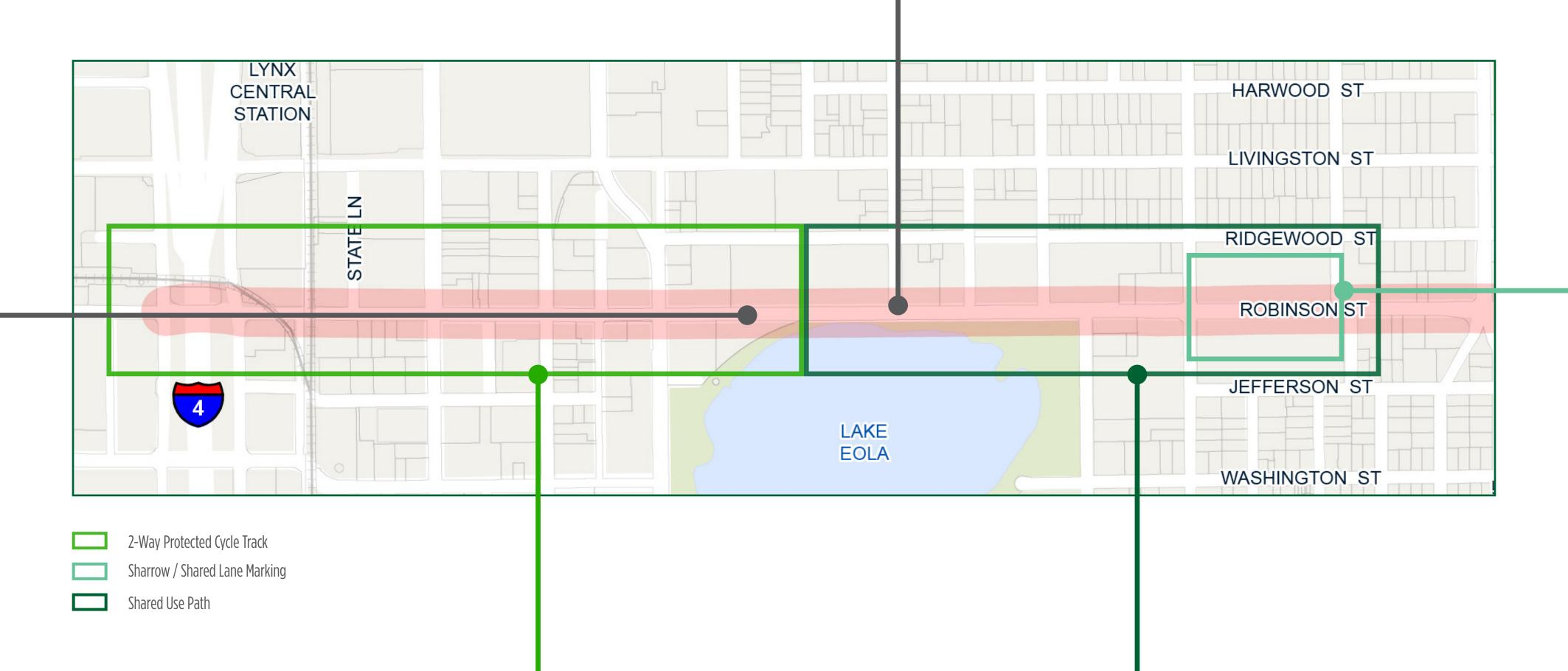
Two-Way Protected Cycle Track

- Protects bicycle space and improves perceived comfort and safety
- Prevents encroachments like double parking
- Increased width allows safer maneuvers for bicyclists
- Dedicated bicycle signals prevent conflicts with turning vehicles

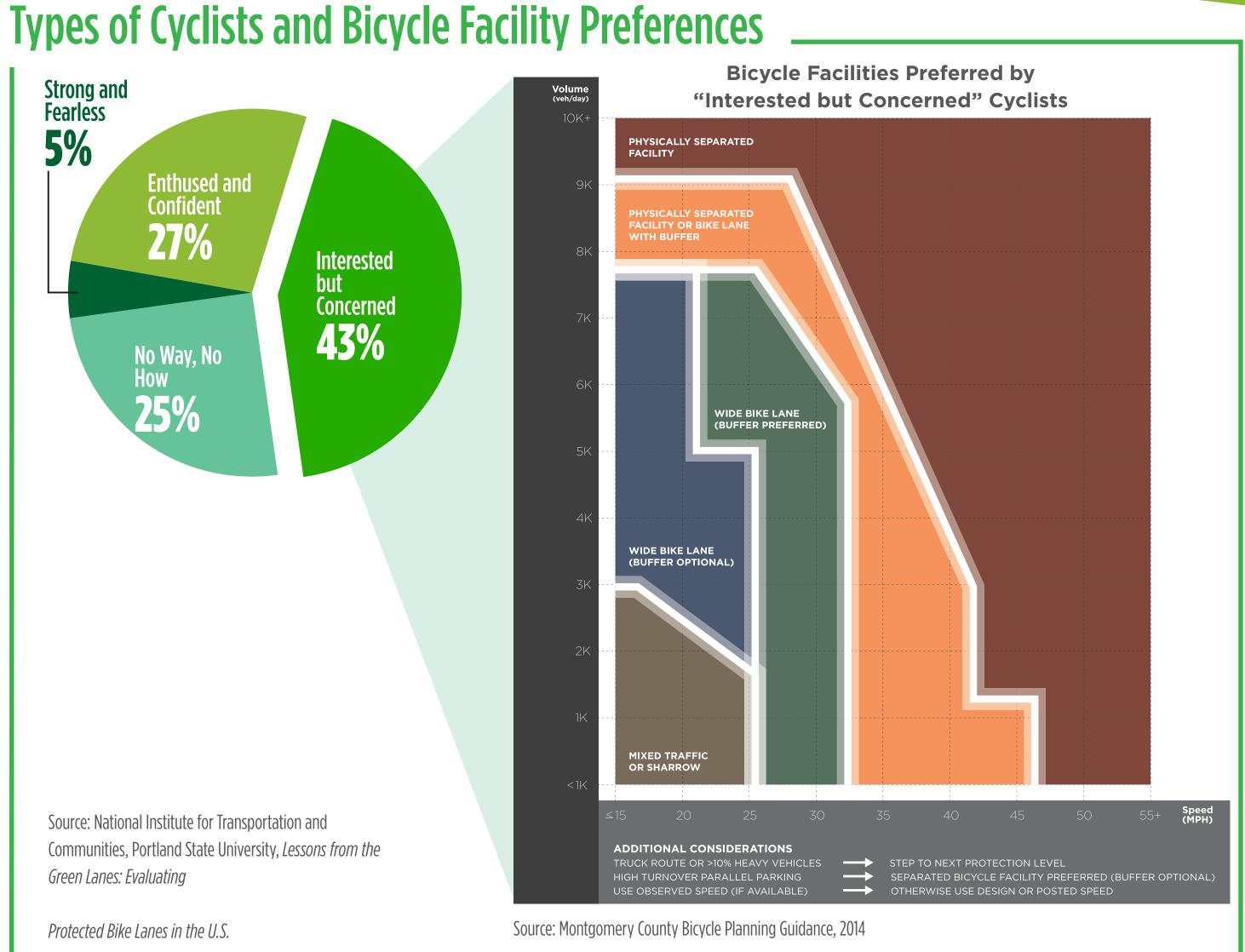


Raised Intersection at Broadway Avenue









Shared Use Path

- Used by both pedestrians and bicyclists
- Increased comfort and safety for bicyclists
- Conflicts between bicyclists and pedestrians only observed with higher volumes of bicyclists.



FINANCIAL PROJECT ID (FPID) NUMBER 436394-1

Sharrow / Shared Lane Marking

- No separation from vehicles
- Encourages bicyclists to take take full lane
- Most applicable to low-speed streets (20 MPH or lower)



