



State Road 40 Black Bear Trail

Corridor Planning Study
FPID No. 436360-1
Project Visioning Team Meeting # 1 | May 2018

Title VI Compliance



Public participation in this meeting is solicited without regard to race, color, national origin, age, sex, religion, disability or family status. Persons wishing to express their concerns relative to FDOT compliance with Title VI may do so by contacting:

Jennifer Smith

FDOT District Five Title VI Coordinator 719 South Woodland Boulevard DeLand, FL 32720 (386) 943-5367 jennifer.smith2@dot.state.fl.us

Jacqueline Paramore

State Title VI Coordinator
605 Suwannee Street, Mail Station 65
Tallahassee, FL 32399-0450
(850) 414-4753
jacqueline@paramore@dot.state.fl.us

All inquiries or complaints will be handled according to FDOT procedure and in a prompt and courteous manner.

Meeting Agenda



Introductions

Background and Project Goals

Project Approach / Schedule

Existing Conditions

Project Branding



Project Visioning Team (PVT) Overview



PVT Responsibilities:

- Three (3) meetings at key project milestones
- Identifying additional stakeholders needing engagement
- Provide input on planning and concept development process
- Recommend alternatives to be advanced for further study
- Share local knowledge and history

































St. Johns River Utility, Inc.












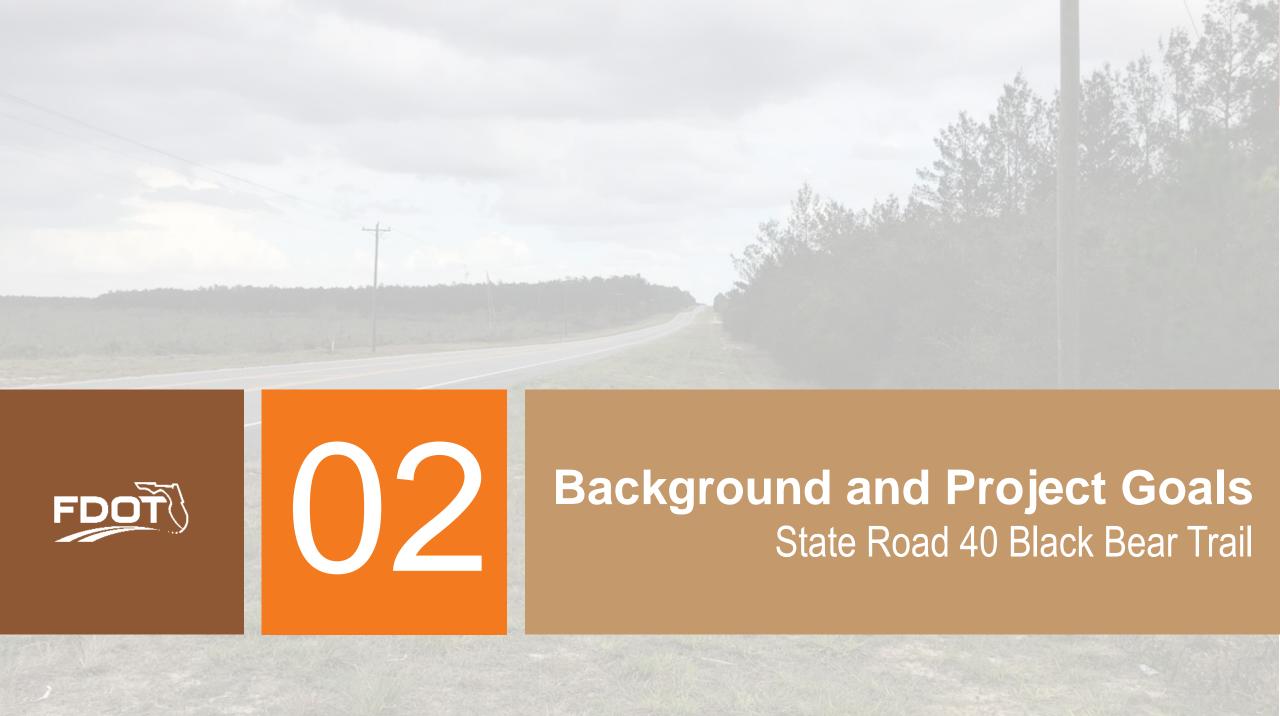
Shared Use Paths (Trails)





"Shared use paths are paved facilities physically separated from motorized vehicular traffic by an open space or barrier and are either within the highway right of way or an independent right of way. Shared use paths are used by bicyclists, pedestrians, skaters, runners and others."

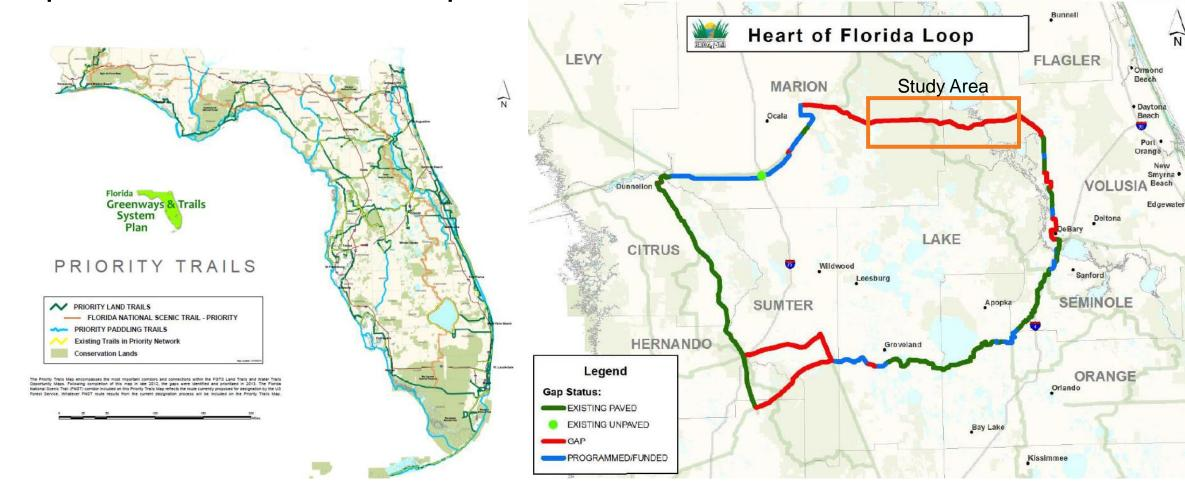
FDOT Design Manual 2018 – Section 224



Background



Gap in Heart of Florida Loop



Study Area

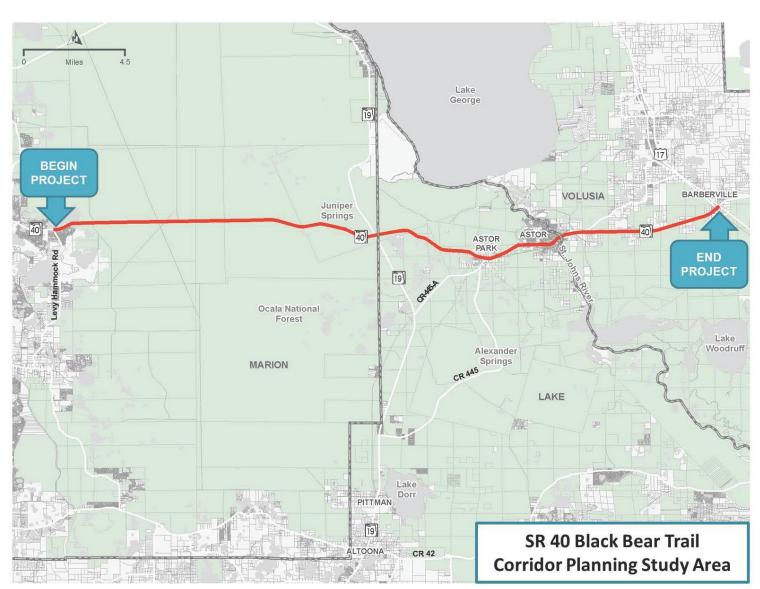


 Levy Hammock Road to U.S. 17 along S.R. 40

• 27 Miles

 Rural Communities, Ocala National Forest

Heavy Truck Route



Project Goals



 Determine best way to meet current and future needs of users

Establish a long-term plan to guide corridor evolution

 Balance land use and transportation planning effectively





Project Approach / Schedule







May '18 - June '18



June '18 - Oct '18



Alternatives Development



Jan '19 - March '19



Corridor Concept Plan

- ✓ Transportation Characteristics
 - - ✓ Safety Assessment
 - ✓ Issues and Constraints



PVT MEETING NO. 1

✓ Review Existing Conditions



EXISTING CONDITIONS TECHNICAL MEMORANDUM



& Need

DEFINE PURPOSE



DEFINE NEED



ALTERNATIVES

BRAINSTORMING

- ✓ Initial / Viable Alternatives
- ✓ Preliminary Engineering / **Environmental / Costs**



Assessment

PVT MEETING NO. 2

- ✓ Input on Proposed Alternatives
 - ✓ Review Evaluation Matrix

PUBLIC WORKSHOP

- ✓ Existing & Future Conditions
 - ✓ Viable Alternatives



FINALIZE ALTERNATIVES

✓ Interdepartmental Coordination



IDENTIFY ALTERNATIVE(S)

FOR ADVANCEMENT



PVT MEETING NO. 3

✓ Identify Viable Strategies



IMPLEMENTATION





FINAL DEVELOPMENT

PLAN

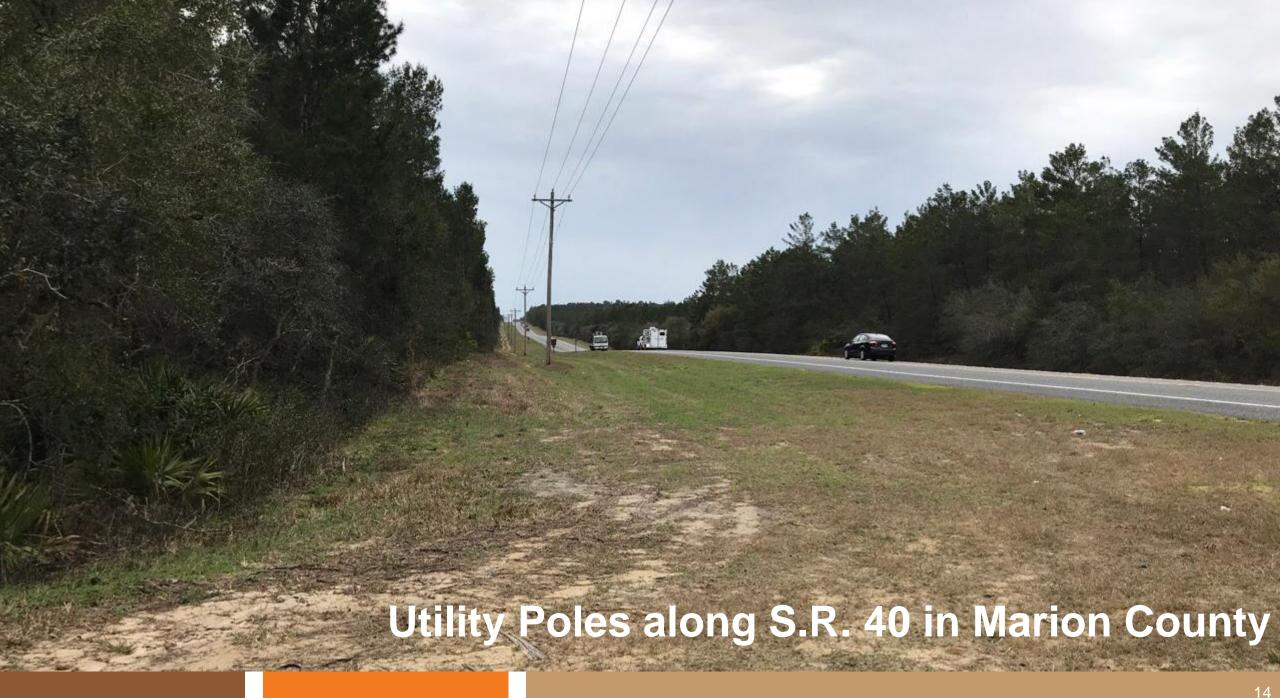


MPO / TPO PRESENTATIONS



NEXT PHASE SCOPE DEVELOPMENT









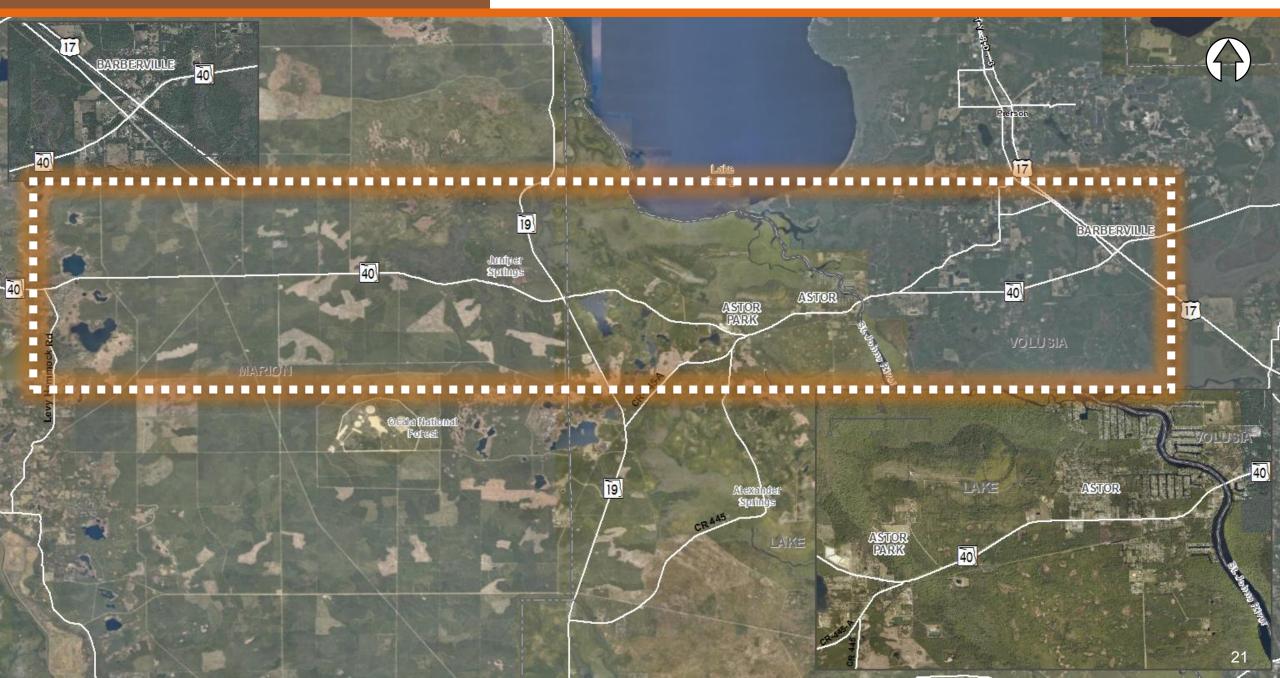


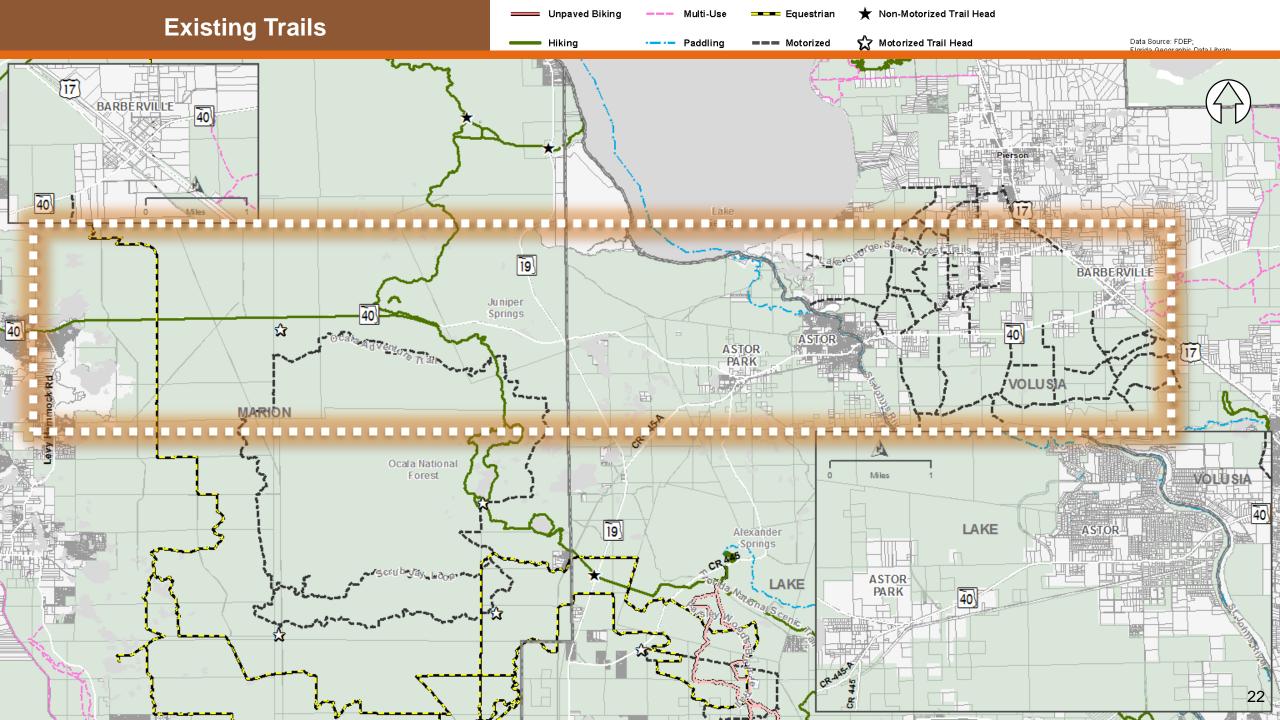


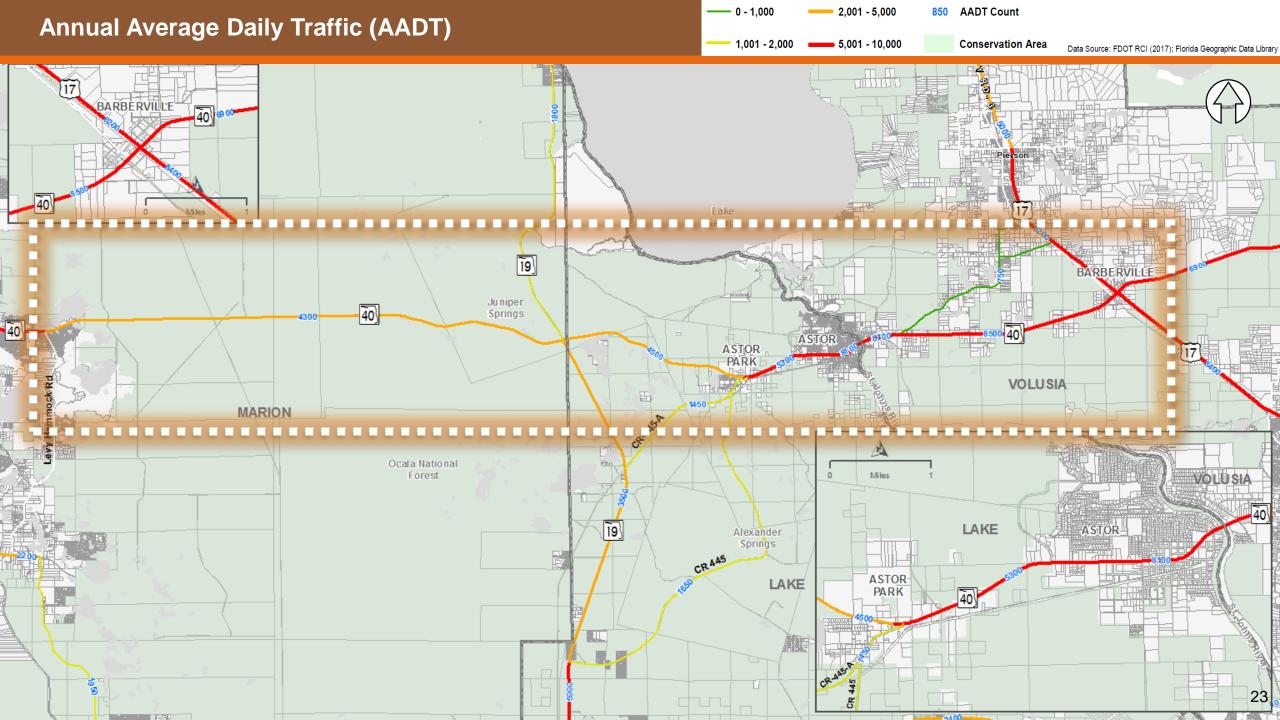




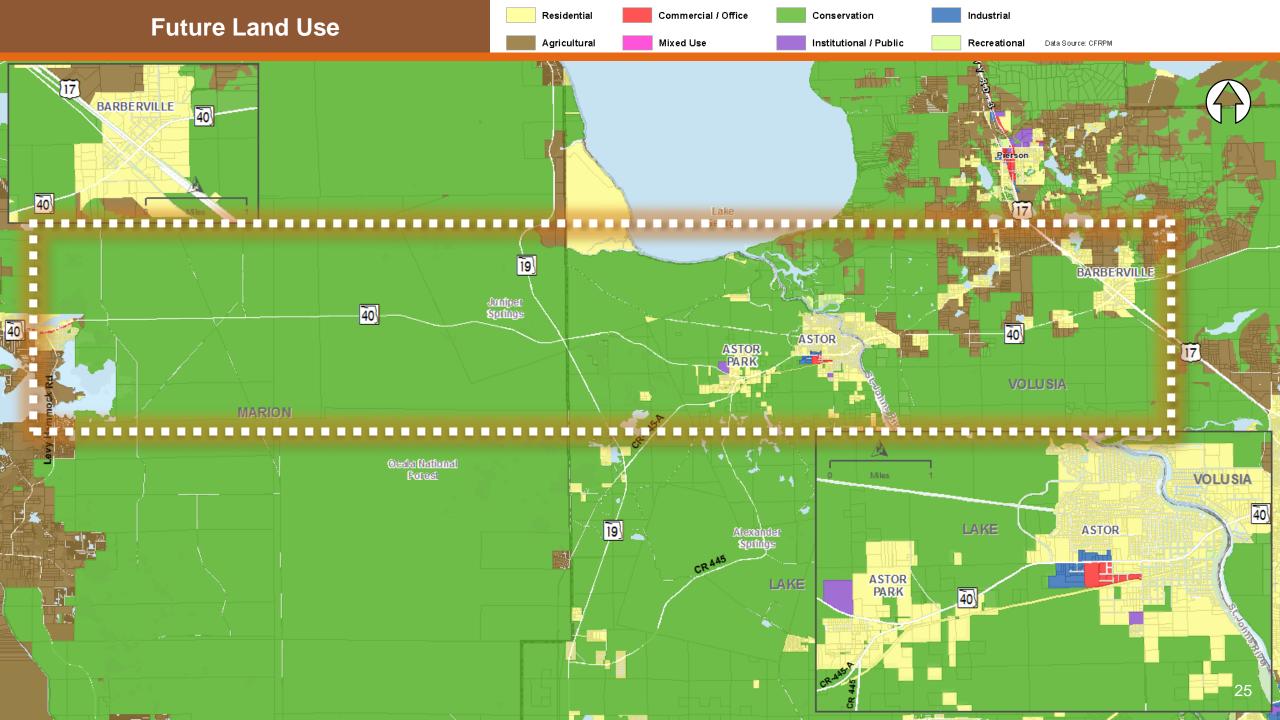
Study Area Aerial Map

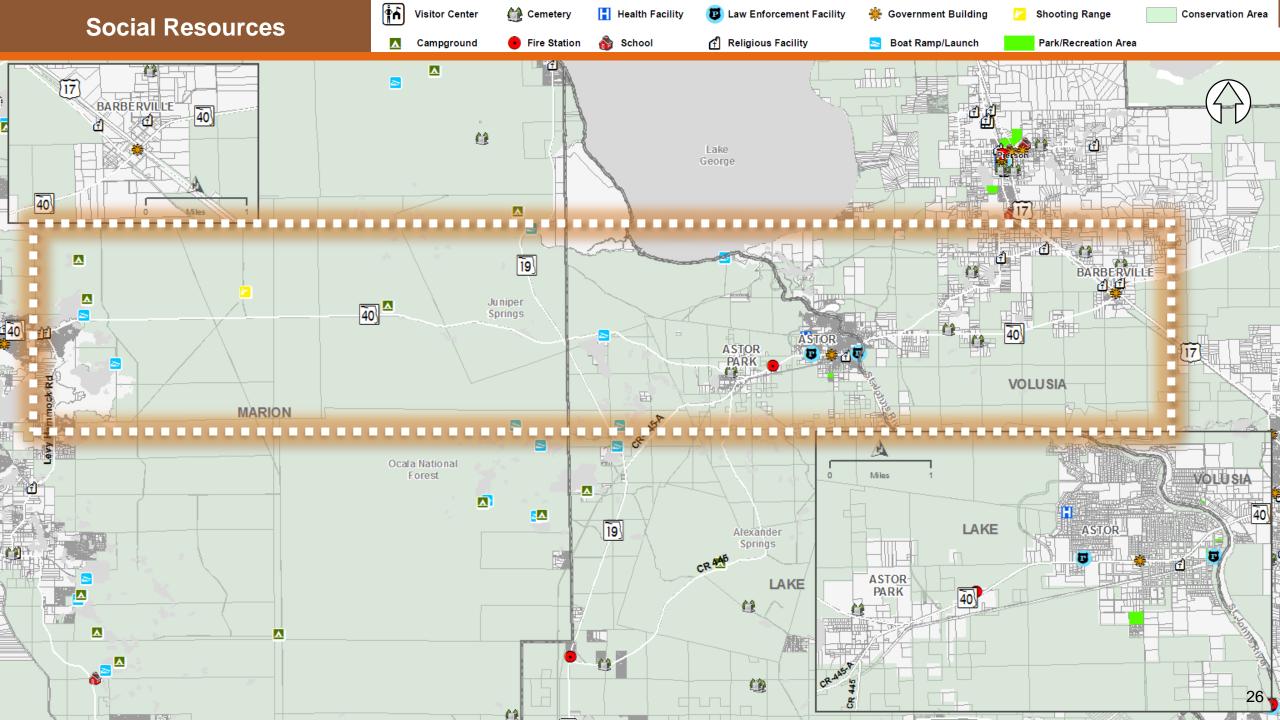


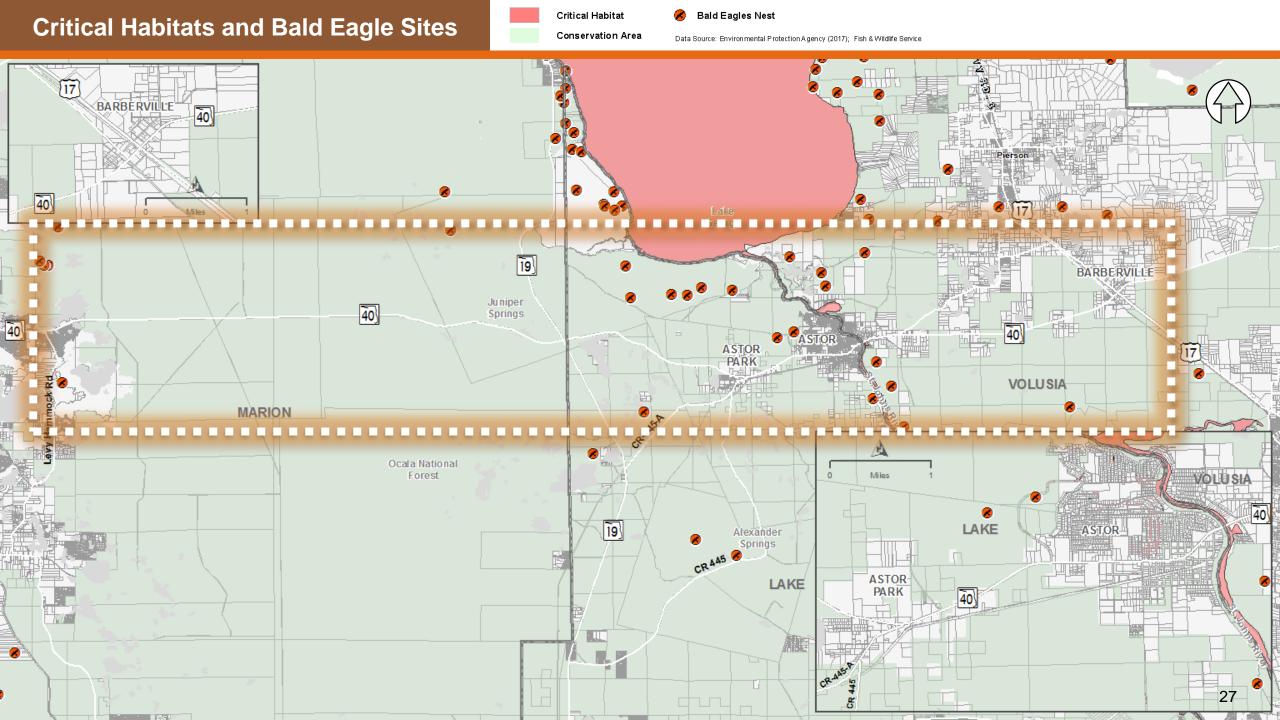


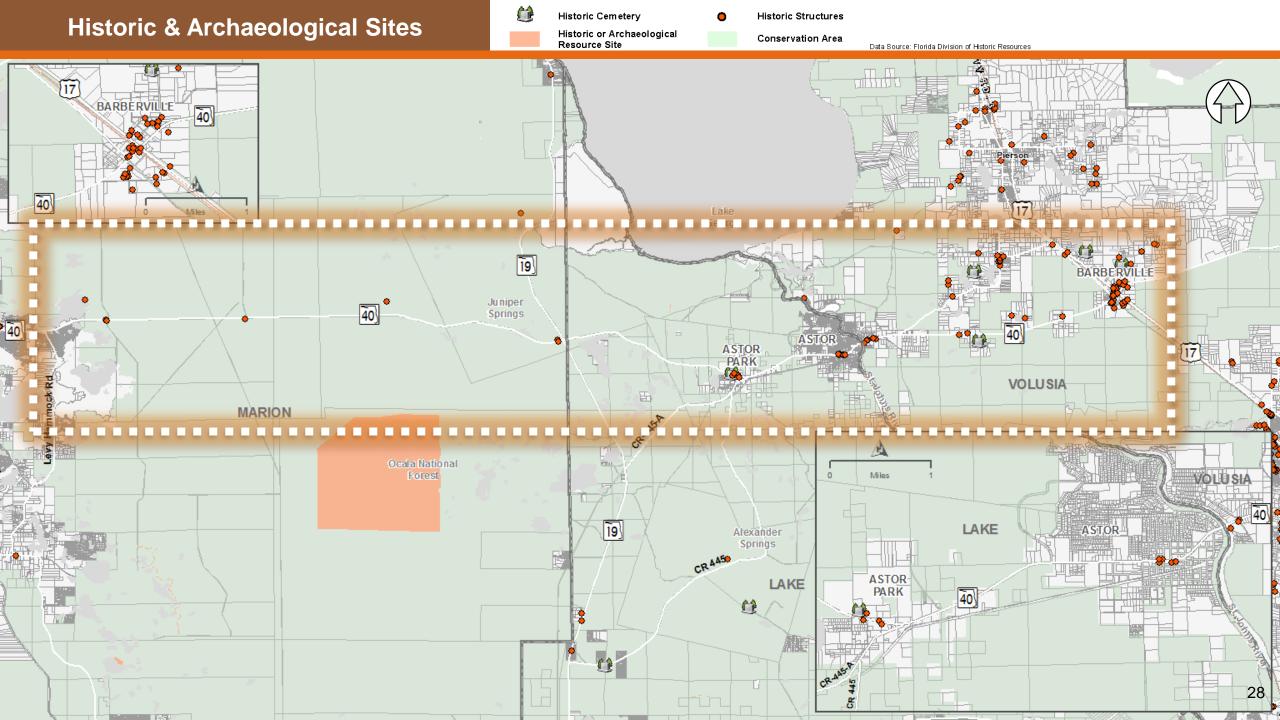


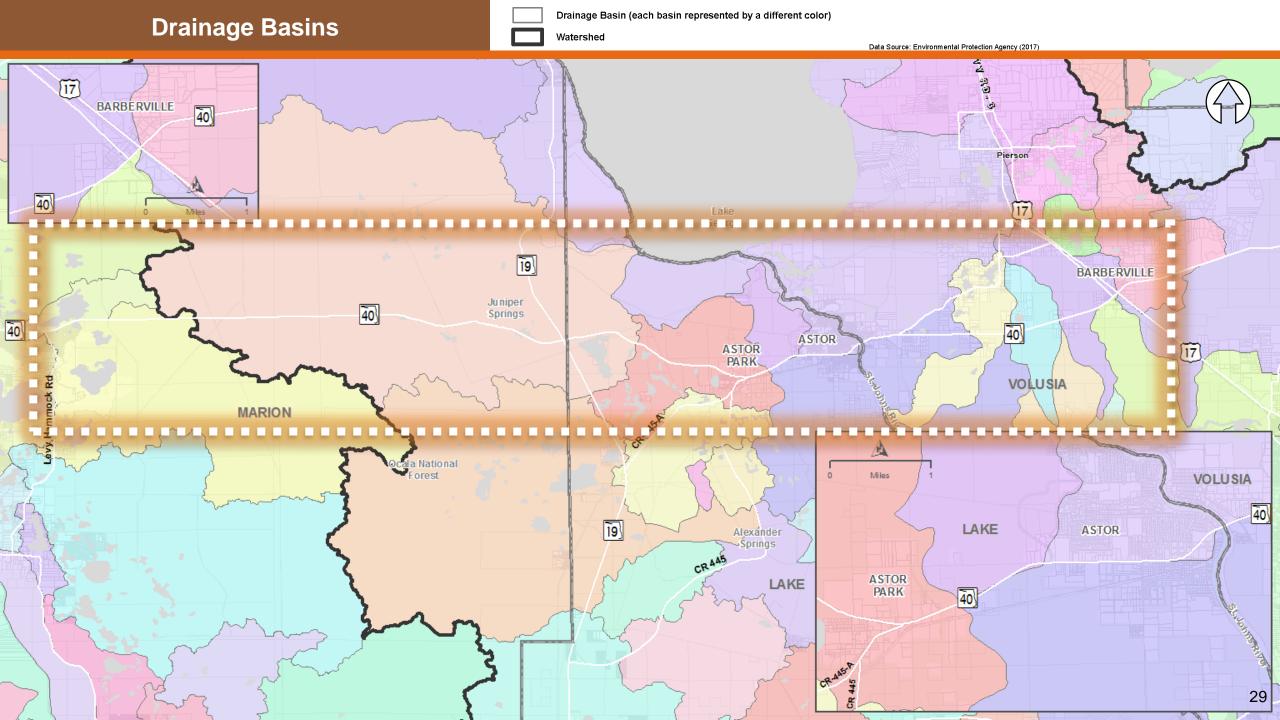


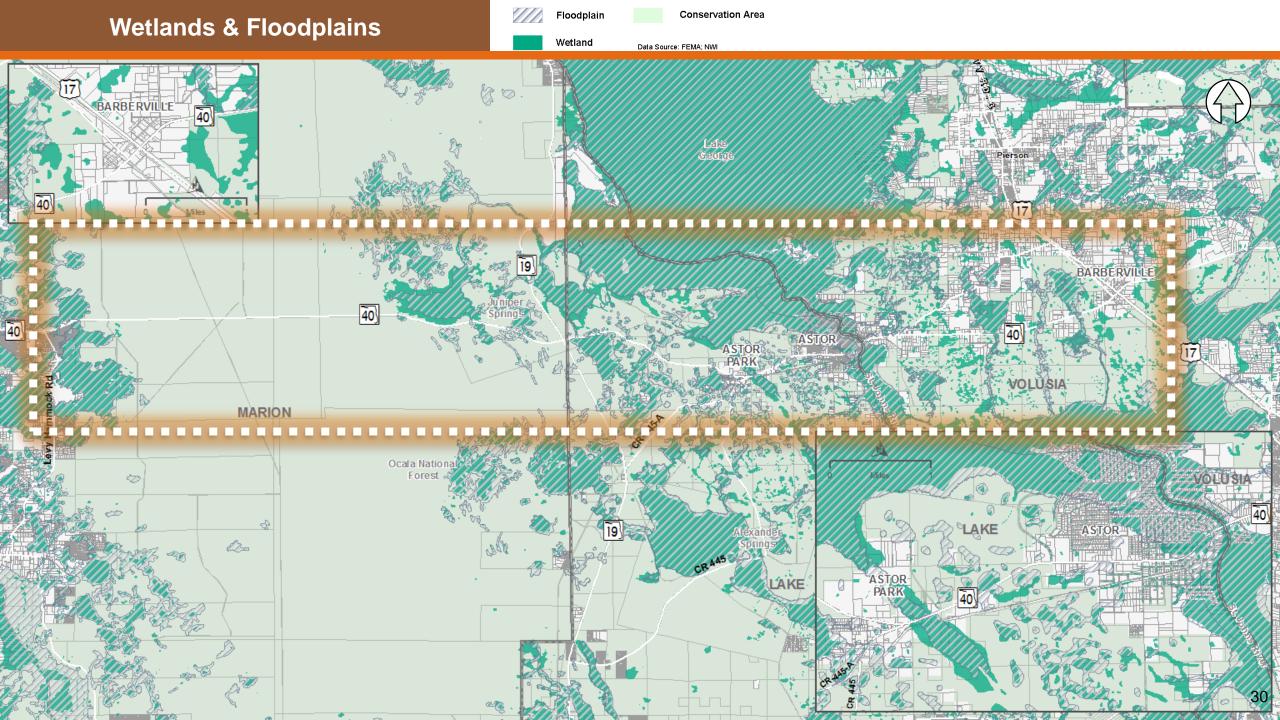












S.R. 40 Corridor Demographics



179
POPULATION

52MEDIAN AGE

69
HOUSEHOLDS

76%
HIGH SCHOOL
GRADUATE OR HIGHER

\$33,891
MEDIAN HOUSEHOLD INCOME

30%

POPULATION BELOW
POVERTY LEVEL

5.8%
HOUSEHOLDS WITH NO VEHICLE

Limited Transportation Options









PVT Input



 What issues should the project team be aware of?

 How can the project team engage the community better?

 Should any other key stakeholders be represented on the PVT?





Logo Option 1



Font Choice I
Color Choice I



1BFont Choice 2
Color Choice 2



Font Choice 3

Color Choice 3



Logo Option 2



2AFont Choice I
Color Choice I



2B Font Choice 2 Color Choice 2



2CFont Choice 3
Color Choice 3



Logo Option 3



3AFont Choice I
Color Choice I



3BFont Choice 2
Color Choice 2



3C

Font Choice 3

Color Choice 3

Bear Choice 2



What is your preferred project logo?



LOGO OPTION 1

LOGO OPTION 2

LOGO OPTION 3













1B

Font Choice 2 Color Choice 2



2B Font Choice 2 Color Choice 2



3B Font Choice 2 Color Choice 2



1C

Font Choice 3 Color Choice 3



Font Choice 3
Color Choice 3



Font Choice 3
Color Choice 3
Bear Choice 2



Contact Us!

Julia Holtzhausen

Project Manager
In-House Consultant for FDOT – District Five
HNTB, Inc.

julia.holtzhausen@dot.state.fl.us

(386) 943 - 5058

Jeff Arms, PE, AICP, PMP

Consultant Project Manager Planning, PD&E, Transit HDR

Jeff.Arms@hdrinc.com

(407) 420 - 4249



Questions/Comments?