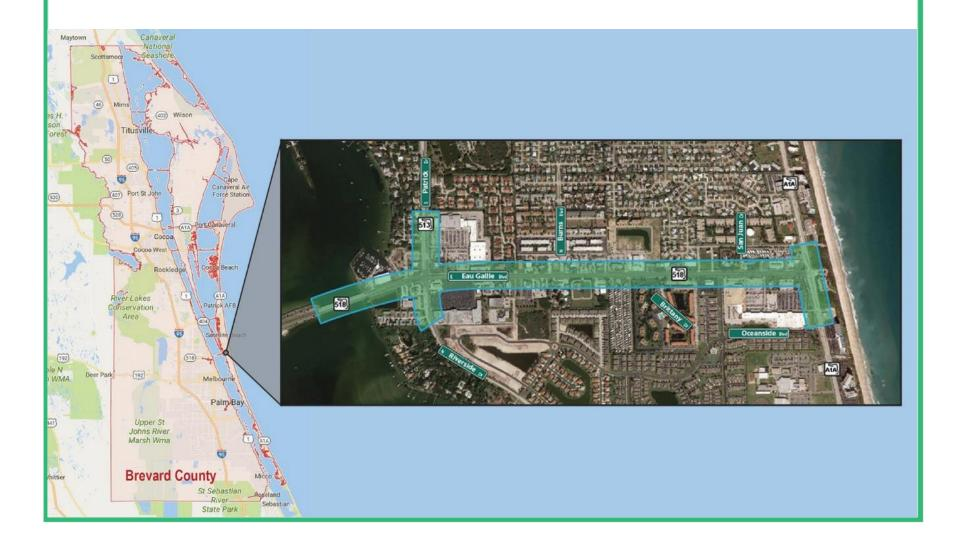
# State Road (S.R.) 518 / Eau Gallie Boulevard Conceptual Design Study Space Coast TPO TAC/CAC July 9, 2018

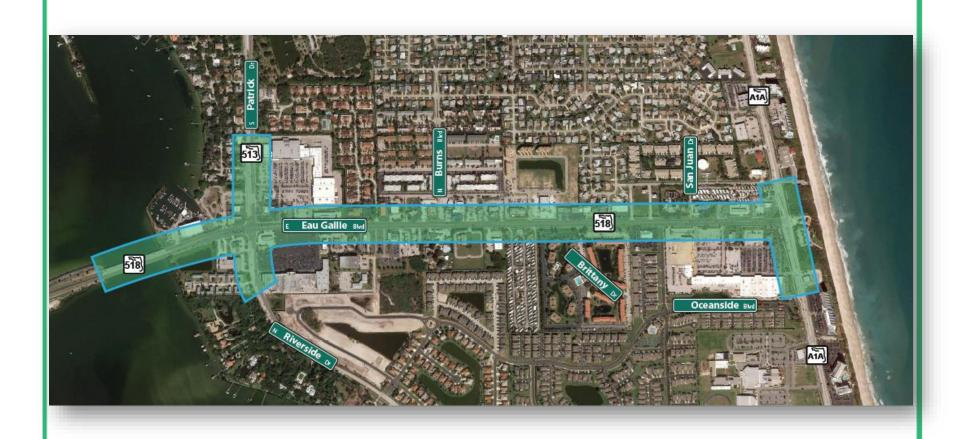




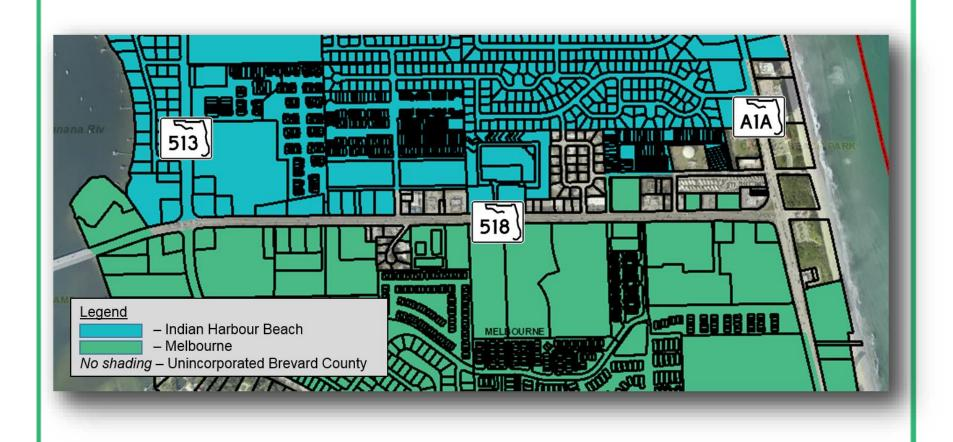
## **Project Location**



## **Project Limits**



# Municipal Boundaries



## **Planning Phase**

- Completed March 2016
- Three Priority Groups
- I Bike Lanes,
   Sidewalks, S.R. A1A
   Intersection
- II Relief Bridge,
   Access Management,
   S.R. 513 Intersection
- III Roundabouts, Median



#### CORRIDOR ALTERNATIVES AND STRATEGIES REPORT



Table 1: Summary of Improvement Potential Improvements

Priority Group		Description	Location	Agency Lead	Potential Phases Needed	
i o	1.a	Sidewalks - North Side	South Patrick Drive to SR A1A	To Be Determined	Concept Development / Design Construction	
	1.b	Crosswalk with audible beacon	Winn-Dixie Intersection, east side	To Be Determined	Design / Construction (after sidewalk is in place)	
	2	Blke Lanes	Relief Bridge to SR A1A	To Be Determined	Implement during resurfacing	
	3	SR A1A Intersection - remove continuous right turn lanes, extend median	Eau Gallle Boulevard at SR A1A. Median changes along Eau Gaille	To Be Determined	Concept Development / Design Construction	
п	48	Bridge sidewalk and connection of bike lanes	Relief Bridge to SR 513 / South Patrick Drive	To Be Determined	Concept Development / Design Right-ot-way / Construction	
	4b	SR 513 / South Patrick Drive Intersection - repurpose westbound lanes (1 left, 2 through, 1 right)	Intersection of Eau Gallie Boulevard and SR 513 / South Patrick Drive	To Be Determined	Concept Development / Design / Right-of-way / Construction	
	5	Driveway and median modifications	Publix / Bealls Shopping Center driveways on Eau Gaille	To Be Determined	Concept Development / Design Construction	
ш	6	Roundabouts and median	Burns Boulevard to Winn-Dixle driveway	To Be Determined	Gain support then Concept Development / Design / Right-o way / Construction	

## **Concept Design Activities**

- Initiated July 2017
- Priority Groups 1 and 2
- Coordination with FDOT Roadway, Traffic
   Operations and Drainage
- Two Project Visioning Team (PVT) Meetings
- Focus on Sidewalks, Bike Lanes, Transit Access, Drainage



Table 1: Summary of Improvement Potential Improvements

Priority Group	#	Description	Location	Agency Lead	Potential Phases Needed	
-	1.a	Sidewalks - North Side	South Patrick Drive to SR A1A	To Be Determined	Concept Development / Design / Construction	
	1.b	Crosswalk with audible beacon	Winn-Dixle Intersection, east side	To Be Determined	Design / Construction (after sidewalk is in place)	
	2	Blke Lanes	Relief Bridge to SR A1A	To Be Determined	Implement during resurfacing	
	3	SR A1A Intersection - remove continuous right turn lanes, extend median	Eau Gaille Boulevard at SR A1A. Median changes along Eau Gaille	To Be Determined	Concept Development / Design / Construction	
11	<b>4</b> a	Bridge sidewalk and connection of blke lanes	Relief Bridge to SR 513 / South Patrick Drive	To Be Determined	Concept Development / Design / Right-of-way / Construction	
	4b	SR 513 / South Patrick Drive Intersection - repurpose westbound lanes (1 left, 2 through, 1 right)	Intersection of Eau Gaille Boulevard and SR 513 / South Patrick Drive	To Be Determined	Concept Development / Design / Right-of-way / Construction	
	5	Driveway and median modifications	Publix / Bealls Shopping Center driveways on Eau Gaille	To Be Determined	Concept Development / Design / Construction	
ш	6	Roundabouts and median	Burns Boulevard to Winn-Dixle driveway	To Be Determined	Gain support then Concept Development / Design / Right-of- way / Construction	

## **PVT Meetings**

- Invited representatives of:
  - Florida Department of Transportation (FDOT)
  - Space Coast TPO
  - Indian Harbour Beach
  - Melbourne
  - Brevard County
  - Brevard County School Board
  - Space Coast Area Transit (SCAT)
  - Florida Space Coast Office of Tourism
  - Advocacy Groups
    - Keep Brevard Beautiful
    - East Coast Greenway Alliance
  - Business Owners

## **PVT Meetings**

- Two meetings
- Continuation of Concept Planning Study Team
- Assist in Focusing Issues and Refinement of Concepts

		Beachside Concept Development Study Visioning Team Meeting #1		
Name	Agency	Address	Phone If	Email
David Butter	B.C. Traffic Ope 2 IH8PD	2725 Jdg. Fran Jamieson WAY	633-2077 773-3030	DButterd Int mithalbury
		allie Beachside Concept Development Study oject Visioning Team Meeting #1		
Name	Agency	Address	Phone	# Email
(+00 Soulos	INDIAN HER BOW.	2055 South AMERICA DR. INS. FL. 8	525(3mg 321-773-9	18 ( - SOMADO WALLEMENZ
Laura Carter	SCTPO	2725 Judye Fran Jamieson Way Melbourne Fr 3	1540 321-6906	
Rachelle Benken	Brokerd public Schools			1776 banken rachelle eleccion
JannaTaylor	FDOT	719 5 Woodland Blud Deland F		35426 Jana to here date
In Smith	SCTPO	2725 Judge From James wa		
Abby Rex	SCTPO	2725 Judge FRAN Jamilaar Wa	U 32940 321-691)	-6890 aixin, rexionment
-TAMI GILLON	City OF MERBUR		100 1 1 1 1 1 1 1 1 1 1 1 1 1 1 1 1 1 1	B-731/ taminillaremell
Mark Ryan	Indian Harden !	Sch 2055 S. Rofrick Or. IHS 3	321 773	33151 mayor indianh
Told Corwin	Melbourne	900 E Strawbulge Ase Melbourn	32901 321-608.	7506 tald, cornine ml


#### Sidewalk

- North and south side of S.R. 518
- Connect to existing
- Requires Closed Drainage



## Mid-Block Crossings

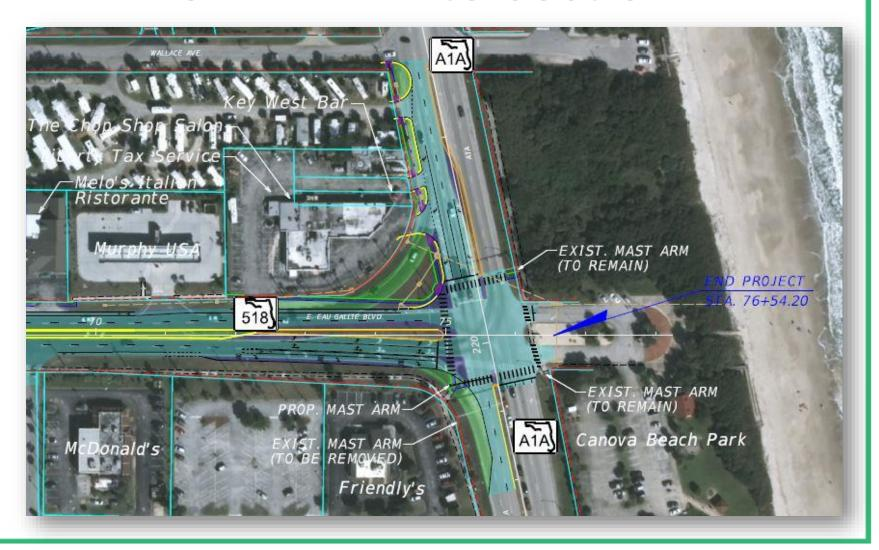
- Locations
  - Near BurnsBoulevard
  - TransitStops
- Visibility
  - Rectangular
     Rapid
     Flashing
     Beacons
     (RRFB's)



#### S.R. A1A Intersection

- Removal of Free-flow Right Turns
  - Accommodates pedestrian crossing
- Remove weave condition on Southbound S.R.
   A1A
- Extend median on S.R. 518 to the west
  - No conflicts with queuing traffic

#### S.R. A1A Intersection



#### **Transit**

- Locations of Transit Stops
  - Minor relocation
  - Reviewed by SCAT
- Boarding/Alighting Pads





## Right Turn Lanes

- All Permitted
- Keyholes Impact Existing Drainage





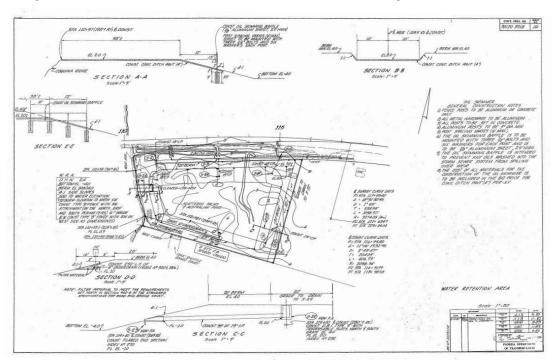
## Drainage

- Existing System
  - Ditches andStormsewer
  - Conveyed to Pond west of S.R. 513
- Potential Drainage
   Concepts not
   Analyzed in
   Previous Phase



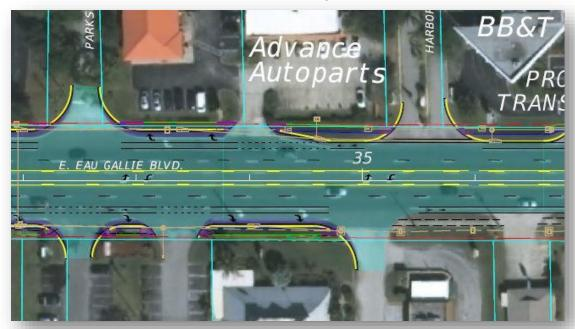
## **Existing Drainage System**

- Stormwater Ponds
  - Large pond south of S.R. 518, west of S.R. 513
  - Two smaller ponds north and south of S.R. 518
  - Built as part of 1984 intersection improvements



## Potential Drainage Concepts

- Additional Impervious Areas
  - Sidewalk to north
  - Bicycle Keyholes at Right Turn Lanes
  - Reduces/Eliminates conveyance swales



## Potential Drainage Concepts

- Closed drainage system (curb/gutter/inlet) where swale not feasible
  - New sidewalk
  - Widening at right turn lanes for bicycle keyholes



## Potential Drainage Concepts

- Stormsewer
  - Construction of new trunk line /
     Reconstruction of existing trunk line
  - Pond treatment
  - Expand Existing Pond
    - Impacts to Utilities
    - S.R. 513 Intersection
    - Detailed analysis during Final Design



## Indian River Relief Bridge

- Barrier separated pedestrian accommodations on south side
- Safe crossing from north to south at S.R. 513
- Safe protected route to Eau Gallie Causeway
   Boat Ramp and Indian River Bridge fishing pier
- Maintain existing conditions at relief bridge
  - Discussions with FDOT Design and Traffic Operations
  - No safe crossing north to south across S.R. 518 west of S.R. 513
- Separate Trail Project to be Placed on SCTPO Trail Priority List

## **Estimated Project Costs**

- Design
  - **-~**\$500,000
- Construction
  - ~\$5,300,000
  - Includes Maintenance of Traffic, Mobilization and 10% contingencies



## **Next Steps**

- Public Meeting
  - August 1st at IHB City Hall at 5:30 p.m.
- Refine Alternatives
- Documentation
- Final Design
  - Not funded







### **Questions & Discussion**

Judy Pizzo, MSURP
Project Manager
Florida Department of Transportation
719 S. Woodland Blvd
DeLand, FL 32720
(386) 943-5167
judy.pizzo@dot.state.fl.us

Chris Rizzolo, PE
Consultant Project Manager
AECOM
150 N. Orange Ave., Ste. 200
Orlando, FL 32801
(407) 992-5794
chris.rizzolo@aecom.com