

SR 520 CORRIDOR PLANNING AND CONCEPT DEVELOPMENT STUDY



Title VI and Related Statutes

Public participation is solicited without regard to race, color, national origin, age, sex, religion, disability or family status. Persons wishing to express their concerns relative to FDOT compliance with Title VI may do so by contacting Jennifer Smith, FDOT District Five Title VI Coordinator by phone at 386-943-5367, or via email at Jennifer.Smith2@dot.state.fl.us



Persons with disabilities who require special accommodations under the Americans with Disabilities Act or persons who require translation services (free of charge) should contact Nick Lepp, Renaissance Planning. at 407-487-0061 or via email at nlepp@citiesthatwork.com at least seven days prior to the meeting. If you are hearing or speech impaired, please contact us by using the Florida Relay Service, 1-800-955-8771 (TDD) or 1-800-955-8770 (Voice).

SR 520 CORRIDOR PLANNING

2

Legal

Todays Agenda

- Welcome
- Background
- Alternatives Development

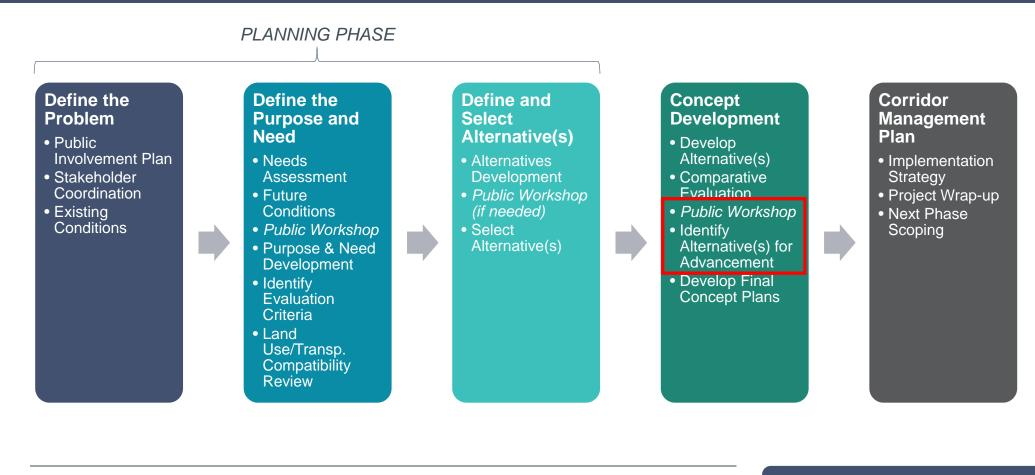


SR 520 CORRIDOR PLANNING

3

Introduction

PROJECT



SR 520 CORRIDOR PLANNING

PLANNING PROCESS

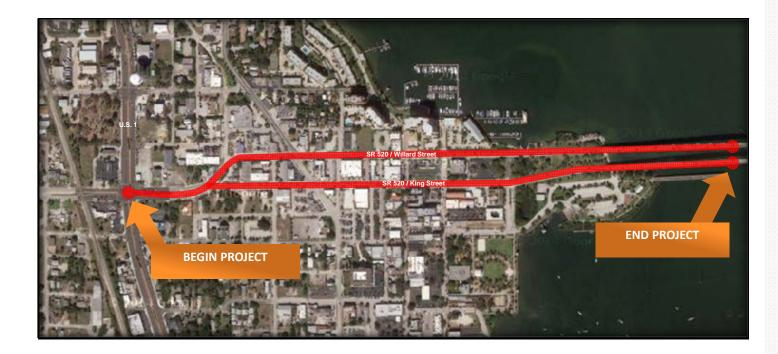
PRESENTATION OVERVIEW



1 CONTEXT

Key background and data

PROJECT CORRIDOR



SR 520 CORRIDOR PLANNING

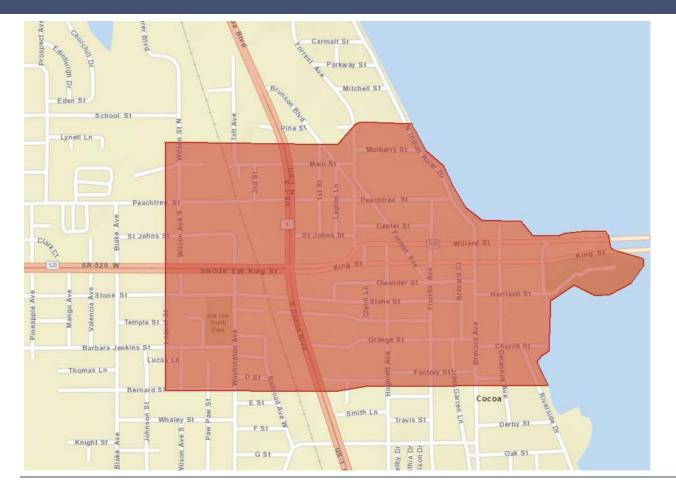
SR 520 CORRIDOR

- 1 mile long
- From US 1 to the Indian River
- Primarily made up of 2 one-way roads:
 - Willard: 2 or 3 lanes
 - King: 3 lanes
- Over 23,000 vehicles per day in each direction
- Posted speed: 35 mph
- Also used by pedestrians, bikes, and transit

CONTEXT

7

PROJECT STUDY AREA



- Study area boundaries drawn ¼ mile from corridor in all directions
- Approximately 0.4 square miles in area

SR 520 CORRIDOR PLANNING

CONTEXT

CRASH MAP



- Between 2010 and 2015, there were 579 crashes in the corridor
- 263 injuries and no fatalities
- 15 crashes involving bicycles and pedestrians

SR 520 CORRIDOR PLANNING

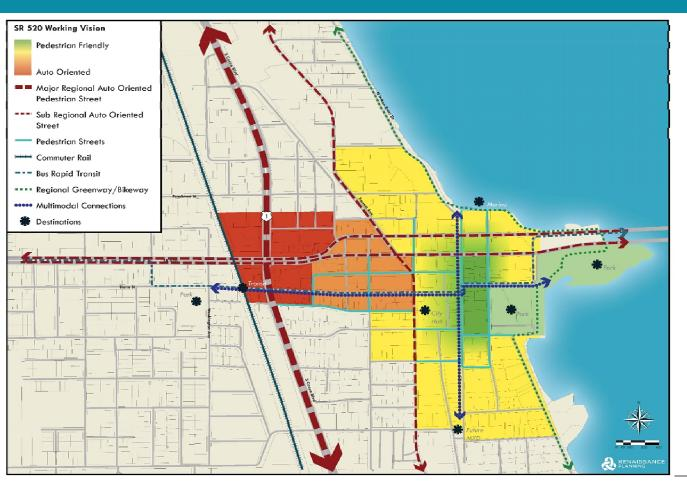
CONTEXT

9

2 WORKING VISION & NEED

Starting point for concept planning

WORKING VISION MAP



SR 520 CORRIDOR PLANNING

Roadway Types and Potential Opportunities

Major Regional Auto-Oriented: priority for automobile traffic and higher speeds

Sub-Regional Auto-Oriented:

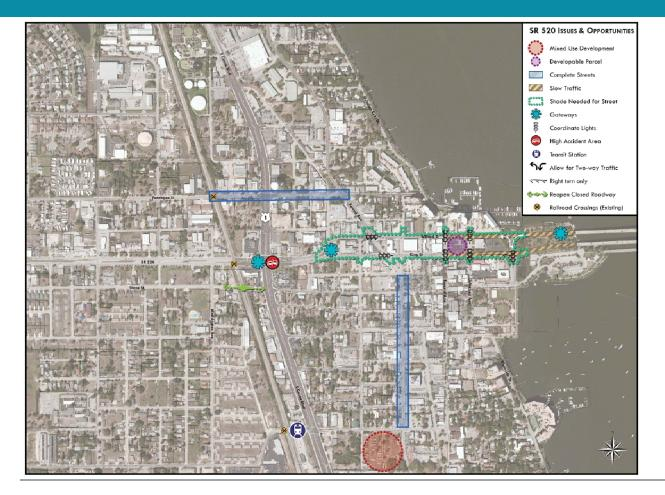
significant auto emphasis but also includes transit and pedestrian elements

Pedestrian Streets: priority for walking Commuter Rail: potential for future service on the FEC line Bus Rapid Transit: future corridor along SR 520, diverting to Stone and Harrison Streets through the study area Regional Greenway/Bikeway: potential pathway along the waterfront with access into Cocoa Village

VISION

11

Issues and Opportunities



- Community workshop held on December 1, 2015
- Three identical sessions were held, each having a presentation and workshop component
- Approximately 75 people attended the sessions

SR 520 CORRIDOR PLANNING

12

VISION

3 COMMUNITY WORKSHOP

Stakeholder input forms a foundation for planning

WHAT WE HEARD FROM YOU / Roadways

Roadways

- Straighten dangerous curves on Willard St. nearing US 1
- Separate through traffic and right turn lanes on King east of Delannoy to prevent weaving (slingshot effect)
- Create a full intersection at Riveredge Blvd. to facilitate all turning movements
- Relocate eastbound through traffic and make King a local road



SR 520 CORRIDOR PLANNING

WHAT WE HEARD FROM YOU / Operations

Operations

- Reduce vehicle speeds coming off bridge enforce speed limits
- Add digital speed warning signs, especially coming off bridge
- Look at sight distances and signal timing
- Improve the Forrest Ave. intersections dangerous turns and traffic backup





SR 520 CORRIDOR PLANNING

WHAT WE HEARD FROM YOU / Aesthetics

Aesthetics

- Widen sidewalks and enhance walkways with color and/or textures
- Add streetscape amenities to give character and sense of place
- Create multi-use trail under bridge to get pedestrians and bicycles off SR 520
- Add gateway features, wayfinding and public art



16

SR 520 CORRIDOR PLANNING

WHAT WE HEARD FROM YOU / Other

• Other

- Designate parking areas for tour buses
- Need more parking in Village area; add parking structure
- Improve drop-off/loading for Cocoa Village Playhouse
- Open old pier for fishing make it a pedestrian amenity



SR 520 CORRIDOR PLANNING

COMMUNITY WORKSHOP

4 DEVELOPMENT SCENARIOS

Exploring future options

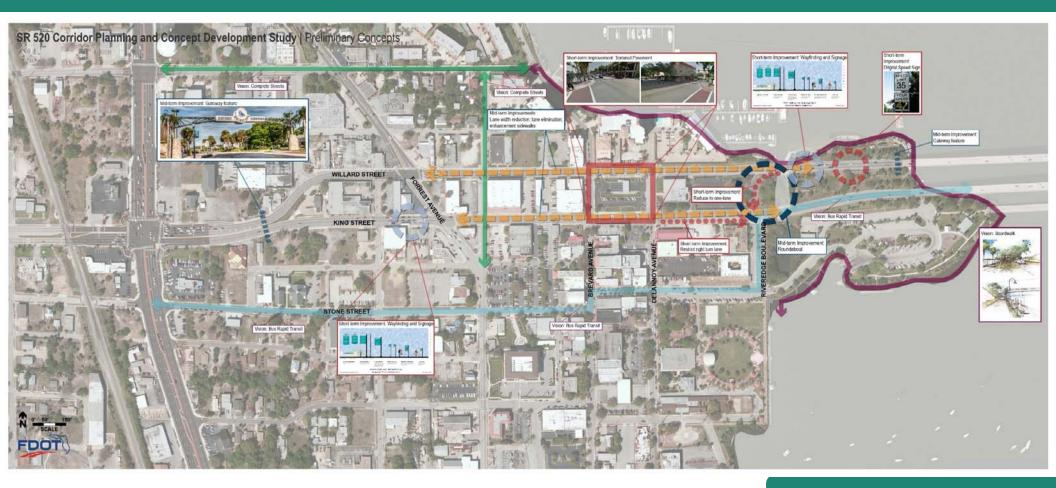
ALTERNATIVES

- 1. Do nothing (no build) NOT AN OPTION
 - Consider how conditions may change if no action is taken
- 2. Operations optimization
 - Variety of roadway alterations possible: separating the rightturn lane from through traffic, reducing the number of lanes, adding textured concrete and pavement markings, etc.
 - FDOT can make basic improvements to address the purpose and need
- 3. Roadway improvements
 - Improvements at either or both ends of the corridor to slow traffic and signal entry into a distinctive, ped/bike-oriented place – roundabouts, diverging one-way pair, etc.
 - Funding beyond FDOT would be required partnership with City/CRA



SR 520 CORRIDOR PLANNING

CORRIDOR-WIDE CONCEPT



SR 520 CORRIDOR PLANNING


20

SHORT TERM STRATEGIES

The short-term scenario primarily covers operation improvements – strategies that can be implemented easily to change transportation system characteristics and increase safety, including:

Roadway

- Speed monitoring
- Pavement upgrades at intersections
- On-street parking
- · Concrete lane separator to eliminate weaving
- Oversized vehicle parking identification
- Wayfinding signs



SR 520 CORRIDOR PLANNING

SHORT TERM STRATEGIES

Pedestrians

- Sidewalk improvements to meet ADA requirements
- Crosswalk upgrades to enhance visibility
- Bulb outs to shorten crossing distance
- Bicycle
 - Signage to indicate bicycle presence
- Transit
 - Bus stop enhancements and amenities



SR 520 CORRIDOR PLANNING

SHORT TERM – ADDITION OF ON-STREET PARKING



SR 520 CORRIDOR PLANNING

23

MID- AND LONG-TERM STRATEGIES

The mid- and long-term scenarios are more specific and cover complex alternatives, both to the roadway and to the sidewalk zone, to optimize traffic flow and increase efficiency. Scenarios to be considered include:

- Option "A"
 - Reconstruction of the right-of-way cross section travel lanes reduced from 3 to 2, on-street parking added, widened sidewalks and improved aesthetics
- Option "B"
 - Same as Option "A" but without on-street parking. This option would likely be considered after a central parking structure has been constructed
- Option "C"
 - Involves construction of a roundabout centered on Riveredge Blvd. and could be done in conjunction with either Option "A" or Option "B"



SR 520 CORRIDOR PLANNING

MID- AND LONG-TERM STRATEGIES

Specifics of Option "A" include:

- Roadway
 - (2) 11' wide travel lanes
 - 8.5' wide on-street parking on the right side of the road between Forrest and Delannoy
- Pedestrian
 - Wider sidewalks and enhanced pedestrian realm with streetscape elements and street trees
- Other

Gateway elements to help calm traffic and announce arrival into the Cocoa Village area



SR 520 CORRIDOR PLANNING


MID- AND LONG-TERM STRATEGIES - STREETSCAPE



SR 520 CORRIDOR PLANNING	SR 520	CORRIDOR	PLANNING
--------------------------	--------	----------	----------

26

MID-AND LONG-TERM STRATEGIES - ROUNDABOUT



SR 520 CORRIDOR PLANNING

SCENARIOS

27

VISION SCENARIO

The vision scenario covers strategies beyond the scope of this project, but that have been considered through stakeholder discussion and in the context of larger vision projects, including:

- Structured parking
- Bus Rapid Transit (BRT)
- Transit center
- Regional train service connections
- "Complete Streets" program expansion
- Boardwalk extension



SR 520 CORRIDOR PLANNING

PROJECT CONTACTS

Judy Pizzo – Project Manager Florida Department of Transportation – District Five 719 S. Woodland Blvd, Deland, FL 32720 (386) 943-5167 Email: judy.pizzo@dot.state.fl.us

Nick Lepp – Consultant Project Manager Renaissance Planning 121 S. Orange Ave, Orlando FL 32801 (407) 487-0061 x129 Email: <u>nlepp@citiesthatwork.com</u>





SR 520 CORRIDOR PLANNING

CONTACT INFORMATION



SR 520 CORRIDOR PLANNING AND CONCEPT DEVELOPMENT STUDY

